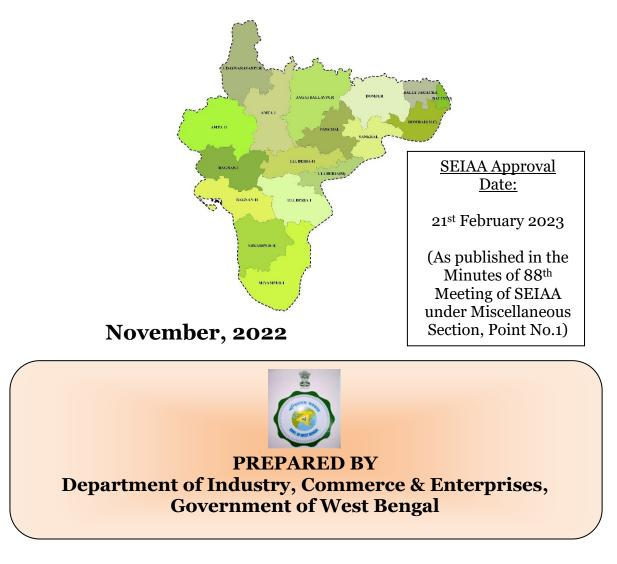
DISTRICT SURVEY REPORT OF HOWRAH DISTRICT

(For Mining of Minor Minerals) As per Notification No. S.O.141 (E) New Delhi Dated 15th of January 2016, S.O.3611 (E) New DelhiDated 25th of July 2018 and Enforcement and Monitoring Guidelines for Sand Mining (EMGSM) January 2020, Issued by Ministry of Environment, Forest and Climate Change (MoEF&CC) July, 2022





No. 1333 MD

Kolkata, 6th January, 2022.

TO WHOM IT MAY CONCERN

This is to certify that DSRs of concerned districts of West Bengal have been duly validated by respective district authorities and their suggestions/inputs, if any, have been duly incorporated in the DSRs. The DSRs have been finally scrutinised and accepted by the scrutiny committee of DMM, WB and the same have been forwarded to the Dept. of Industry, Commerce and Enterprises along with respective scrutiny reports for onward transmission to SEAC for necessary action.

Director of Mines and Minerals

Govt. of West Bengal



Table of Content

Chapter No		Subject	Page No
	Executive Sum	mary	1
1	Preface		2
2	Introduction		3-14
3	General Profile	e of The District	15-35
	3.1.	General Information	15-18
	3.2.	Climate Condition	19
	3.3.	Rainfall and humidity	19-20
	3.4.	Topography & Terrain	21-22
	3.5.	Water courses and Hydrology	23-24
	3.6.	Ground water Development	25-27
	3.7.	Drainage System	27-28
	3.8.	Demography	29-30
	3.9.	Cropping pattern	31-32
	3.10.	Land Form and Seismicity	32-33
	3.11.	Flora	33-34
	3.12.	Fauna	34-35
4	Physiography o	of the District	36-39
	4.1 General La	ndforms	36
	4.2 Soil and ro	ck pattern	36-38
	4.3 Different g	eomorphologic units	38-39
5	Land Use Patte	rn of The District	40-46



Chapter No	Subject	Page No
	5.1 Forest	43
	5.2 Agriculture and Irrigation	43-44
	5.3 Horticulture	44-46
	5.4 Mining	46
6	Geology	47-48
7	Mineral Wealth	49-74
	7.1 Overview of mineral resources	49
	7.2 Details of Resources	49-74
	7.2.1 Sand and other riverbed minerals	49-73
	I. Drainage System	49-51
	II. Annual deposition of riverbed minerals	51-71
	A. Geomorphological studies	51-69
	i. Place of Origin	51-52
	ii. Catchment Area	52
	iii. General profile of river stream	52-54
	iv. Annual deposition factor	55-57
	v. Replenishment Study as per EMGSM guidelines 2020	57-69
	vi. Total potential of minor mineral in the river bed	69
	B. Geological studies	69
	i. Lithology of the catchment area	69
	ii. Tectonics and structural behavior of rocks	69
	C. Climate Factors	70
	i. Intensity of rainfall	70
	ii. Climate zone	70



Chapter No	Subject	Page No
	iii. Temperature variation	70-71
	III. Riverbed Mineral Potential	71-73
	7.2.2 In-situ Minerals	74
	7.3 Mineral development prospect of the district with respect to Minor Mineral	74
	7.4 Exploration Requirement of the district	74
8	Overview Of Mining Activity in the District	75
9	Details of Revenue Generated from Mineral Sector During Last Three Years	76
10	Transport	77-79
11	Remedial measure to mitigate the impact of Mining	80-83
12	Suggested reclamation plan for already mined out areas	84
13	Risk assessment & disaster management plan	85-86
14	Conclusion and Recommendation	87-88
References		89

<u>List of Plates</u>

Plate No	Subject	Page No
Plate 1A	Drainage Map of The District	1-2
Plate 1B	Location Map of dams, barrages, bridge showing on drainage system	3
Plate 2A1- 2A3	Distribution Map of Sand Bars on Rivers During Pre-Monsoon Period of Howrah District	4-7
Plate 2B1- 2B3	Distribution Map of Sand Bars on Rivers During Post-Monsoon Period of Howrah District	8-11
Plate 3A	Watershed Map of Howrah District	12-13



Plate No	Subject	Page No
Plate 3B	District watershed map showing ground water level during Pre- monsoon period	14
Plate 3C	District watershed map showing ground water level during Post-monsoon period	15
Plate 4	Map showing long-term (10-year or more) erosion-accretion areas on both the banks of Rupnarayan River, Howrah	16-17

List of Annexure

Annexure No	Subject	Page No
Annexure 1	Compliance as per Enforcement & Monitoring Guidelines for sand Mining, 2020 (MoEF& CC) for preparation of District Survey Report	1-4
Annexure 2	Estimation of Sand Resources based on sediment load comparison between Pre and Post Monsoon period of Howrah District	1-2
Annexure 3	Coordinates of Potential Blocks of Howrah District	1-5
Annexure 4	Maps showing Potential Blocks of Howrah District	-
Annexure 5	SEIAA 88 th Meeting (21 st February, 2023) MOM	-

<u>List of Figure</u>

Figure No	Subject	Page No
Figure 2.1	Steps followed in preparation of DSR	11
Figure 2.2	Pictorial Description of Land Use Classification Methods	12
Figure 2.3	Pictorial Description of Geomorphological Units Classification Methods	13
Figure 3.1	Location Map of Howrah	16
Figure 3.2	Block divisional map of Howrah	18
Figure 3.3	Graphical representation of Howrah District rainfall	20
Figure 3.4	Physiographic Map of Howrah District	22



Figure No	Subject	Page No
Figure 3.5	Hydrogeological Map of Howrah District	24
Figure 3.6	Graphical representation of pre-monsoon and post-monsoon water level data of Amta, Howrah	25
Figure 3.7	Block wise Hydrograph showing variation of water level during 2011 to 2021	27
Figure 3.8	Drainage map of Howrah District	28
Figure 3.9	Population distribution of the district	30
Figure 3.10	Block-wise Literacy rate of the district	30
Figure 3.11	Earthquake zonation map of West Bengal highlighting the Howrah district position	33
Figure 3.12	District location with respect to Wild Life Sanctuary of West Bengal	35
Figure 4.1	Soil Map of Howrah District	37
Figure 4.2	Geomorphological Map of Howrah District	39
Figure 5.1	Land use pattern of Howrah District	41
Figure 5.2	Land Use Land Cover map of Howrah District	42
Figure 6.1	Geological map of Howrah district	48
Figure 7.1	Plan showing the major rivers along with the distribution of Section Lines	53
Figure 7.2	River profile section of the district	53
Figure 7.3	River cross section of the district	53
Figure 7.4	Watershed map of Howrah district	61
Figure 7.5	Graphical representation of year-wise sedimentation rate	69
Figure 7.6	A representative map showing no-mining zone demarcated on Damodar River	73
Figure 10.1	Transportation Map of Howrah District	78
Figure 10.2	Map showing approach road to potential sand bars	79

<u>List of Table</u>

Table No	Subject	Page No
Table 2.1	Requirement Of District Survey Report & Its Year Wise Modification of Guidelines	4-5



Table No	Subject	Page No
Table 3.1	Block distribution of Howrah District	17
Table 3.2	Annual rainfall (in millimeter) recorded in Howrah District	19
Table 3.3	Monthly mean temperature (in °C) distribution of Howrah district	20
Table 3.4	Demographic distribution of Howrah District	29
Table 3.5	Yield rates of Principal Crops in the district of Howrah District	31-32
Table 4.1	Soil characteristics of the Howrah district	38
Table 5.1	Classification of Land Utilisation Statistics in the district	40
Table 5.2	Distribution of Villages according to Agricultural Land Use. Census, 2011	41
Table 5.3	Production of Principal Crops in the district	43-44
Table 5.4	Production of Fruits and Vegetables in the district	45
Table 5.5	Production of Flowers in the district	46
Table 6.1	Geological succession of Howrah	47
Table 7.1	Drainage System with Description of Main Rivers	51
Table 7.2	Salient Features of Important Rivers and Streams	51
Table 7.3	Place of origin of rivers of Howrah district	52
Table 7.4	Sediment Load Comparison Between Pre and Post Monsoon Period for Different Rivers of Howrah District	59
Table 7.5	Runoff coefficient of the catchment based on Strange's table	62-63
Table 7.6	Replenishment parameter estimated for each river in the district	68
Table 7.7	Year-wise sedimentation rate for last 5 years of each river	68
Table 7.8	River wise thickness of sand bar considered mineable	70
Table 7.9	Annual Deposition of Riverbed Minerals	71
Table 7.10	Resources of Potential Riverbed Mineral	71
Table 7.11	Potential Zone of Riverbed Mineral	71-72
Table 7.12	No Mining zone of the district riverbed deposits	72
Table 8.1	Details of Production of sand as per mine plan in Howrah district	75



Table No	Subject	Page No
Table 9.1	District Revenue Generation from Mineral Sector	76

Abbreviations

- % DEP Departures
- ° C Degree Centigrade
- BGL Below Ground Level
- CD Community Development
- Cft- Cubic Feet
- CGWB Central Ground water Board
- CRIS Customized Rainfall Information System
- Cum Cubic meter
- DGMS Directorate General of Mines Safety
- DGPS Differential Global Positioning system.
- DL&LRO District Land & Land Reform officer
- DSR District Survey Report
- EC Environmental Clearance
- EIA- Environment Impact Assessment
- EMGSM Enforcement and Monitoring Guideline for Sand Mining
- **ENVIS Environmental Information System**
- ft Feet
- GIS Geographical Information System
- GMEC Global Management and Engineering Consultant
- GSI Geological Survey of India
- Ha Hectare
- hr Hour
- IMD Indian Meteorological Department
- ISRO The Indian Space Research Organisation
- KM Kilometer
- LISS Linear Imaging Self-Scanning Sensor
- LOI Letter of Intent
- LULC Land Use Land Cover
- m² Square meter

District Survey Report Howrah District, West Bengal



Mcum – Million Cubic Meter

MMDR - Mines & Minerals (Development and Regulation) Act

MMR - Metalliferous Mines Regulation

MOEF & CC - Ministry of Environment, forest & Climate Change

Mph-miles per hour

M-Sand - Mineral Sand

MSME - Micro, Small & Medium Enterprises

Mt - Metric Ton

MT - Million Tons

NGT - National Green Tribunal

NH – National Highway

NIC - National Informatics Centre

OC - Officer In Charge

OGL - Original Ground level

PSU - Public Sector Unit

R/F – Rain Fall

SSMG - Sustainable Sand Mining Guidelines

WBMDTCL- West Bengal Mineral Development and Trading Corporation Limited

The WBMMCR 2016 - The West Bengal Minor Mineral Concession Rules, 2016



Definitions

- **Riverbed:** A riverbed is the area between two banks of river where sediment deposited. During the normal flow period, river water is contained in and flows along the riverbed. However, during a flood, the river overflows the riverbed and flows onto the floodplain.
- *Sandbars*: The sandbar is the ridge of sand or coarse sediment that is built over a period of time.
- **Pre monsoon Sandbars**: Sandbars which are identified from satellite imagery of pre monsoon period.
- **Post monsoon Sandbars**: Sandbars which are identified from satellite imagery of post monsoon period.
- **Restricted Area:** Sandbars or part of sandbars which are falling within restricted area. As per the Enforcement & Monitoring Guidelines for Sand Mining (EMGSM) 2020 the restricted zone for mining is a distance from the bank is ¹/₄th of river width and not be less than 7.5 meters. Also, there is a no mining zone up to a distance of 1 kilometre (1 km) from major bridges and highways on both sides, or five times (5x) of the span (x) of a bridge/public civil structure (including water intake points) on up-stream side and ten times (10x) the span of such bridge on downstream side, subjected to a minimum of 250 meters on the upstream side and 500 meters on the downstream side. No mining zone has been marked for an area up to a width of 100 meters from the active edge of embankments.
- **Potential Zone:** Sandbars which are falling within the central 3/4th part of the riverbed and which are not falling within the restricted area.

Potential Block: Each individual sand bars of potential zone is Potential Block.

River bed occurrence: River bed occurrence means sand, stone, boulder, pebbles, gravel accumulated in the river bed by natural phenomenon.

Replenishment: Quantum of sand deposited in a mined out void during monsoon period.

- *Aggradations*: Aggradation (or alluviation) is the term used in geology for the increase in land elevation, typically in a river system, due to the deposition of sediment. Aggradation occurs in areas in which the supply of sediment is greater than the amount of material that the system is able to transport.
- Act: It means the Mines and Minerals (Development and Regulation) Act, 1957(67 of 1957), as subsequently amended.
- *Mineral:* It means minor minerals as defined in clause (e) of section 3 of the Act.
- *Sand:* A natural resource, is a minor mineral as defined under S 3(e) of the Mines and Minerals (Development and Regulation) Act, 1957 (" MMDR Act").
- Lease: It means a mining lease granted under West Bengal Minor Mineral Concession Rules, 2016.

Mining: Excavation of mineral by manual method or using machineries.



EXECUTIVE SUMMARY

Howrah district is one of the highly urbanized areas of West Bengal. The district is named after its headquarters, the city of Howrah. The district covers an area of around 1467 sq. km. The Howrah district lies between 22°48' North and 22°12' North Latitudes and between 88°23' East and 87°50' East Longitudes. Boundaries of the district are naturally determined by Rupnarayan River on west and southwest, and by Bhagirathi-Hooghly River on east and south-east side. On north side, the boundary is an artificial one except for Bally Canal on north-east and Damodar River on north-west.

Geologically the district comprises many rock formations. Crystalline metamorphic rocks of Geologically, the district is occupied by Quaternary sediments of Hugli-Bhagirathi River system. The surficial Quaternary deposits constitute two morpho-stratigraphic / lithostratigraphic units. They are in order of decreasing antiquity Panskura formation of Middle to Late Holocene age (Chinsura formation/Katawa formation) and Present-day Hugli formation (Bhagirathi formation). The Panskura formation occupies almost the entire area of the district and is constituted of fluvial and tidal sediments. The sediments of this formation are characterized by an alternation of oxidized to unoxidized fine to very fine sand, silt with dark grey clay and lies in relatively higher elevation than the Hugli formation. The Hugli formation is characterized by the present-day river flood plain of unoxidized and less compact pale-yellow medium to fine sand and reddish-brown silt in the upper reaches of the rivers and pale to dark grey silt and clay in the lower reaches of the rivers.

The drainage system of the district is mainly controlled by rivers like the Hooghly, Damodar and the Rupnarayan River. Along with these major rivers, rivers Saraswati and Mundeshwari are two other important watercourses flowing through the district.

The district is largely having flat alluvial plain with a general slope towards South-East direction. It is seen that three tracts are formed in the district. The Eastern tract stretching amongst the Hooghly River and its branch Saraswati River, the central tract traversed by the Damodar River and its branch and the Western tract between the Damodar River and the Rupnarayan River. The average height of the areas for this district above the mean sea level ranges from 5 to 6 meters (Census, 2011).

The district does not hold good potential for riverbed sand deposits. Upside mineral potential of river sand has been calculated as 1.75 Mcum. It requires further systematic and scientific approach to quantify the resource along with their grade assessment.



1 Preface

The need for District Survey Report (DSR) have been necessitated by Ministry of Environment, Forest and Climate Change (MoEF&CC) vide Notification No. 125 (Extraordinary, Part II Section 3, Sub-section ii), S.O. 141 (E), dated 15th January 2016. The notification was addressed to bring certain amendments with respect to the EIA notification 2006 and in order to have a better control over the legislation. District level committee's have been introduced in the system. As a part of this notification, preparation of District Survey Reports has been introduced. Subsequently, MOEF& CC has published Notification No. 3611 (E), dt. 25thJuly, 2018 regarding inclusion of the "Minerals Other than Sand" and format for preparation of the DSR has been specified. Enforcement & Monitoring Guidelines for Sand Mining (EMGSM) January 2020, Issued by MoEF& CC is prepared in consideration of various orders/directions issued by Hon'ble NGT in matters pertaining to illegal sand mining and also based on the reports submitted by expert committees and investigation teams. This DSR has been prepared in conformity with the S O 141 (E), S O 3611 (E) and other sand mining guidelines published by MOEF& CC time to time as well as the requirement specified in West Bengal Minor Mineral Concession Rule, 2016.

The purpose of DSR is to identify the mineral potential areas where mining can be allowed; and also, to distinguish areas where mining will not be allowed due to proximity to infrastructural structures and installations, areas of erosion, areas of environmental sensitivities etc. The DSR would also help to estimate the annual rate of replenishment wherever applicable.

Preparation of this DSR involved both primary and secondary data generation. The primary data generation involved the site inspection, survey, ground truthing etc. while secondary data has been acquired through various authenticated sources and satellite imagery studies. The secondary data related to district profile, local geology, mineralization and other activities are available in rather a piecemeal fashion.

The district survey report of Howrah district also describes the general geographical profile of the district, distribution of natural resources, livelihood, climatic condition, inventory of minor minerals and revenue generation.

Page 2 of 89



2 Introduction

The District Survey Report of Howrah district has been prepared as per the guideline of Ministry of Environment, Forests and Climate Change (MoEF& CC), Government of India vide Notification S.O.-1533(E) dated 14th Sept, 2006 and subsequent MoEF& CC Notification S.O. 141(E) dated 15th Jan, 2016. This report shall guide systematic and scientific utilization of natural resources, so that present and future generation may be benefitted at large. Further, MoEF& CC published a notification S.O. 3611(E) Dated 25th July, 2018 and recommended the format for District Survey Report.

The main objective of DSR is identification of areas of aggradations or deposition where mining can be allowed; and identification of areas of erosion and proximity to infrastructural structures and installations where mining should be prohibited and calculation of annual rate of replenishment and allowing time for replenishment after mining in that area. The DSR would also help to calculate the annual rate of replenishment wherever applicable and allow time for replenishment. Besides sand mining, the DSR also include the potential development scope of insitu minor minerals.

The objectives of the District Survey Report are as follows:

- 1. To identify and quantify minor mineral resources for its optimal utilization.
- 2. To regulate sand and gravel mining, identification of site-specific end-use consumers and reduction in demand and supply gaps.
- 3. To facilitate use information technology (IT) for surveillance of the sand mining at each step.
- 4. To enable environmental clearance for cluster of sand and gravel mines.
- 5. To restrict illegal mining.
- 6. To reduce occurrences of flood in the area.
- 7. To maintain the aquatic habitats.
- 8. To protect ground water in the area by limiting extraction of material in riverbeds to an elevation above the base flow.
- 9. To maintain data records viz. details of mineral resource, potential area, lease, approved mining plan, co-ordinates of lease hold areas, and revenue generation.
- 10. To design a scientific mining plan and estimate ultimate pit limit.
- 11. To frame a comprehensive guideline for mining of sand and other minor minerals.

The District Survey Report (DSR) comprises secondary data on geology, mineral resources, climate, topography, land form, forest, rivers, soil, agriculture, road,

District Survey Report Howrah District, West Bengal



transportation, irrigation etc. of the district collected from various published and unpublished literatures and reports as well as various websites. Data on lease and mining activities in the district, revenue etc. have been collected from the DL&LRO office of the district and from West Bengal Mineral Development Corporation Limited.

2.1 Statutory Framework

Ministry of Environment, Forest and Climate Change (MoEF& CC) has published several notifications time to time to formulate and implement the District Survey Report (DSR) for every district. Statutory Framework and its legal aspect with respect to DSR is tabulated in Table 2.1.

Year	Particulars
1994	The Ministry of Environment, Forest & Climate Change (MoEF&CC) published Environmental Impact Assessment Notification 1994 which is only applicable for the Major Minerals more than 5 ha.
2006	In order to cover the minor minerals also into the purview of EIA, the MoEF & CC has issued EIA Notification SO 1533 (E), dated 14th September 2006, made mandatory to obtain environmental clearance for both Major & Minor Mineral more than 5 Ha.
2012	Further, Hon'ble Supreme Court wide order dated the 27th February, 2012 in I.A. No.12- 13 of 2011 in Special Leave Petition (C) No.19628-19629 of 2009, in the matter of Deepak Kumar etc. Vs. State of Haryana and Others etc., ordered that "leases of minor minerals including their renewal for an area of less than five hectares be granted by the States/Union Territories only after getting environmental clearance from MoEF"; and Hon'ble National Green Tribunal, order dated the 13th January, 2015 in the matter regarding sand mining has directed for making a policy on environmental clearance for mining leases in cluster for minor Minerals.
2016	The MoEF&CC in compliance of above Hon'ble Supreme Court's and NGT'S order has prepared "Sustainable Sand Mining Guidelines (SSMG), 2016" in consultation with State governments, detailing the provisions on environmental clearance (EC) for cluster, creation of District Environment Impact Assessment Authority, preparation of District survey report and proper monitoring of minor mineral. There by issued Notification dated 15.01.2016 for making certain amendments in the EIA Notification, 2006, and made mandatory to obtain EC for all minor minerals. Provisions have been made for the preparation of District survey report (DSR) for River bed mining and other minor minerals.

Table 2.1: Statutory Framework and guidelines on DSR with time scale

Page 4 of 89



 2016 West Bengal Minor Minerals Concession Rules,2016 amended th Mines and Minerals (Development and Regulation) Act, 1957 (Act 6 of 1957), to make the rules regulating the grant of mining licenses prospecting license-cum-mining leases and mining leases in respect of minor minerals by auction process. The rule also incorporates EL 2016 also includes SSMG 2016 for minor mineral mining. 2018 MoEF& CC published a notification S.O. 3611(E) Dated 25th July 2018 and recommended the format for District Survey Report .Th notification stated about the objective of DSR i.e. "Identification of areas of aggradations or deposition where mining can be allowed and identification of areas of erosion and proximity to infrastructural structures and installations where mining should b prohibited and calculation of annual rate of replenishment and allowing time for replenishment after mining in that area". 2020 Enforcement & Monitoring Guidelines for Sand Mining (EMGSM 2020 has been published modifying Sustainable sand Mining Guidelines, 2016 by MoEF& CC for effective enforcement of
of 1957), to make the rules regulating the grant of mining licenses prospecting license-cum-mining leases and mining leases in respect of minor minerals by auction process. The rule also incorporates EL 2016 also includes SSMG 2016 for minor mineral mining.2018MoEF& CC published a notification S.O. 3611(E) Dated 25th July 2018 and recommended the format for District Survey Report. The notification stated about the objective of DSR i.e. "Identification of areas of aggradations or deposition where mining should b prohibited and calculation of annual rate of replenishment and allowing time for replenishment after mining in that area".2020Enforcement & Monitoring Guidelines for Sand Mining (EMGSM 2020 has been published modifying Sustainable sand Mining
prospecting license-cum-mining leases and mining leases in respect of minor minerals by auction process. The rule also incorporates EL 2016 also includes SSMG 2016 for minor mineral mining.2018MoEF& CC published a notification S.O. 3611(E) Dated 25th July 2018 and recommended the format for District Survey Report .The notification stated about the objective of DSR i.e. "Identification of areas of aggradations or deposition where mining can be allowed and identification of areas of erosion and proximity to infrastructural structures and installations where mining should b prohibited and calculation of annual rate of replenishment and allowing time for replenishment after mining in that area".2020Enforcement & Monitoring Guidelines for Sand Mining (EMGSM 2020 has been published modifying Sustainable sand Mining
of minor minerals by auction process. The rule also incorporates EL2016 also includes SSMG 2016 for minor mineral mining.2018MoEF& CC published a notification S.O. 3611(E) Dated 25th July2018 and recommended the format for District Survey Report .The notification stated about the objective of DSR i.e. "Identification of areas of aggradations or deposition where mining can be allowed and identification of areas of erosion and proximity to infrastructural structures and installations where mining should b prohibited and calculation of annual rate of replenishment and allowing time for replenishment after mining in that area".2020Enforcement & Monitoring Guidelines for Sand Mining (EMGSM 2020 has been published modifying Sustainable sand Mining
2016 also includes SSMG 2016 for minor mineral mining.2018MoEF& CC published a notification S.O. 3611(E) Dated 25th July 2018 and recommended the format for District Survey Report .The notification stated about the objective of DSR i.e. "Identification of areas of aggradations or deposition where mining can be allowed and identification of areas of erosion and proximity to infrastructural structures and installations where mining should b prohibited and calculation of annual rate of replenishment and allowing time for replenishment after mining in that area".2020Enforcement & Monitoring Guidelines for Sand Mining (EMGSM 2020 has been published modifying Sustainable sand Mining)
 2018 MoEF& CC published a notification S.O. 3611(E) Dated 25th July 2018 and recommended the format for District Survey Report .The notification stated about the objective of DSR i.e. "Identification of areas of aggradations or deposition where mining can be allowed and identification of areas of erosion and proximity to infrastructural structures and installations where mining should b prohibited and calculation of annual rate of replenishment and allowing time for replenishment after mining in that area". 2020 Enforcement & Monitoring Guidelines for Sand Mining (EMGSM 2020 has been published modifying Sustainable sand Mining)
2018 and recommended the format for District Survey Report .The notification stated about the objective of DSR i.e. "Identification of areas of aggradations or deposition where mining can be allowed and identification of areas of erosion and proximity to infrastructural structures and installations where mining should b prohibited and calculation of annual rate of replenishment and allowing time for replenishment after mining in that area".2020Enforcement & Monitoring Guidelines for Sand Mining (EMGSM 2020 has been published modifying Sustainable sand Mining
notification stated about the objective of DSR i.e. "Identification of areas of aggradations or deposition where mining can be allowed and identification of areas of erosion and proximity to infrastructural structures and installations where mining should by prohibited and calculation of annual rate of replenishment and allowing time for replenishment after mining in that area".2020Enforcement & Monitoring Guidelines for Sand Mining (EMGSM 2020 has been published modifying Sustainable sand Mining)
areas of aggradations or deposition where mining can be allowed and identification of areas of erosion and proximity to infrastructural structures and installations where mining should b prohibited and calculation of annual rate of replenishment and allowing time for replenishment after mining in that area".2020Enforcement & Monitoring Guidelines for Sand Mining (EMGSM 2020 has been published modifying Sustainable sand Mining
and identification of areas of erosion and proximity to infrastructural structures and installations where mining should be prohibited and calculation of annual rate of replenishment and allowing time for replenishment after mining in that area".2020Enforcement & Monitoring Guidelines for Sand Mining (EMGSM 2020 has been published modifying Sustainable sand Mining)
 infrastructural structures and installations where mining should be prohibited and calculation of annual rate of replenishment and allowing time for replenishment after mining in that area". 2020 Enforcement & Monitoring Guidelines for Sand Mining (EMGSM 2020 has been published modifying Sustainable sand Mining)
prohibited and calculation of annual rate of replenishment and allowing time for replenishment after mining in that area".2020Enforcement & Monitoring Guidelines for Sand Mining (EMGSM 2020 has been published modifying Sustainable sand Mining)
prohibited and calculation of annual rate of replenishment and allowing time for replenishment after mining in that area".2020Enforcement & Monitoring Guidelines for Sand Mining (EMGSM 2020 has been published modifying Sustainable sand Mining)
2020Enforcement & Monitoring Guidelines for Sand Mining (EMGSM 2020 has been published modifying Sustainable sand Mining)
2020Enforcement & Monitoring Guidelines for Sand Mining (EMGSM 2020 has been published modifying Sustainable sand Mining)
Guidelines 2016 by MoFF& CC for effective enforcement of
Guidelines, 2010 by Molifice Ce for chechive emotement of
regulatory provisions and their monitoring. The EMGSM 2020
directed the states to carry out river audits, put detailed surve
reports of all mining areas online and in the public domain, conduc
replenishment studies of river beds, constantly monitor mining with
drones, aerial surveys, ground surveys and set up dedicated tash
forces at district levels. The guidelines also push for online sales and
purchase of sand and other riverbed materials to make the proces
transparent. They propose night surveillance of mining activit
through night-vision drones.

Important statutory Guidelines for sand or gravel mining:

> The West Bengal Minor Minerals Concession Rules (WBMMCR), 2016

 (a) No person shall undertake mining operation in any area prohibited by the 'State Government in the public interest by notification in the *Official Gazette*.
 Provided that nothing in the sub-rule shall affect any mining operation undertaken in any area in accordance with the terms and conditions of a mining lease or mineral concession

already granted.

(b) No person shall transport or store or cause to be transported or stored any mineral otherwise than in accordance with the provisions of these rules and the West Bengal Minerals (Prevention of Illegal Mining, Transportation and Storage) Rules, 2002.

(2) No minor mineral coming out in course of digging of wells or excavation of tanks shall be disposed of by the person digging or excavating without informing the District Authority as well as the Executive Officer of the *Panchayat Samiti* or the Executive Officer of the Municipality concerned, as the case may be, about such occurrence.



Provided that disposal of such minor mineral may be allowed on pre-payment of prices of such minor mineral at the prevailing market rate as determined on the basis of the rates published by the Public Works Department / concerned department of the State Government for the concerned area from time to time.

- (3) No mining of river bed occurrences shall be allowed within 300 meters, upstream and downstream, measured from the centre line of any bridge, regulator or similar hydraulic structure and from the end point of bank protection works.
- (4) No river bed mining shall be allowed beneath 3 meters of the river bed or ground water Ievel, whichever is less.
- (5) No mining operation in case of river bed occurrence shall be done within a distance of three (3) kilometers of a barrage axis or dam on a river unless otherwise permitted by the concerned Executive Engineer or Revenue Officer or authorized officer and such distance shall be reckoned across an imaginary line parallel to the 'barrage, or dam axis, as the case maybe.
- (6) No extraction of river bed occurrence shall 'be allowed beyond the central one third of the river bed, or keeping a distance of 100 meter from the existing bank line whichever is less, unless otherwise permitted by the concerned Executive Engineer or Revenue Officer.
- (7) No extraction of minerals other than river bed occurrence shall be allowed within fifty (50) meters from any road, public structure, embankment, railway line, bridge canal, road and other public works or buildings.
- (8) No mining lease shall be granted without proof of existence of mineral contents in the area for which the application for a mining lease has been made in accordance with such parameters as may be prescribed by the Government from time to time.

N.B- The aforesaid application for mining lease shall succeed the competitive bidding for mining lease for a specified mineral(s).

Sustainable Sand Mining Management Guidelines (SSMMG), 2016by MoEF& CC.

The sustainable sand Mining Management Guidelines 2016 has been prepared after extensive consultation with the States and Stakeholders over a period of one year. The main objective of the Guideline is to ensure sustainable sand mining and environment friendly management practices in order to restore and maintain the ecology of river and other sand sources.

- a) Parts of the river reach that experience deposition or aggradation shall be identified first. The Lease holder/ Environmental Clearance holder may be allowed to extract the sand and gravel deposit in these locations to manage aggradation problem.
- b) The distance between sites for sand and gravel mining shall depend on the replenishment rate of the river. Sediment rating curve for the potential sites shall be developed and checked against the extracted volumes of sand and gravel.
- c) Sand and gravel may be extracted across the entire active channel during the dry season.
- d) Abandoned stream channels on terrace and inactive flood plains be preferred rather than active channels and their deltas and flood plains. Stream should not be diverted to form inactive channel.
- e) Layers of sand and gravel which could be removed from the river bed shall depend on the width of the river and replenishment rate of the river.

Page 6 of 89



- f) Sand and gravel shall not be allowed to be extracted where erosion may occur, such as at the concave bank.
- g) Segments of braided river system should be used preferably falling within the lateral migration area of the river regime that enhances the feasibility of sediment replenishment.

h) Sand and gravel shall not be extracted within 200 to 500 meter from any crucial hydraulic structure such as pumping station, water intakes, and bridges. The exact distance should be ascertained by the local authorities based on local situation. The cross-section survey should cover a minimum distance of 1.0 km upstream and 1.0 km downstream of the potential reach for extraction. The sediment sampling should include the bed material and bed material load before, during and after extraction period. Develop a sediment rating curve at the upstream end of the potential reach using the surveyed cross- section. Using the historical or gauged flow rating curve, determine the suitable period of high flow that can replenish the extracted volume. Calculate the extraction volume based on the sediment rating curve and high flow period after determining the allowable mining depth.

h) Sand and gravel could be extracted from the downstream of the sand bar at river bends. Retaining the upstream one to two thirds of the bar and riparian vegetation is accepted as a method to promote channel stability.

Flood discharge capacity of the river could be maintained in areas where there are significant flood hazard to existing structures or infrastructure. Sand and gravel mining may be allowed to maintain the natural flow capacity based on surveyed cross- section history.

- i) Alternatively, off-channel or floodplain extraction is recommended to allow rivers to replenish the quantity taken out during mining.
- j) The Piedmont Zone (Bhabhar area) particularly in the Himalayan foothills, where riverbed material is mined, this sandy-gravelly track constitutes excellent conduits and holds the greater potential for ground water recharge. Mining in such areas should be preferred in locations selected away from the channel bank stretches.
- k) Mining depth should be restricted to 3 meter and distance from the bank should be 3 meter or 10 percent of the river width whichever less.

The borrow area should preferably be located on the river side of the proposed embankment, because they get silted up in course of time. For low embankment less than 6 m in height, borrow area should not be selected within 25 m from the toe/heel of the embankment. In case of higher embankment the distance should not be less than 50 m. In order to obviate development of flow parallel to embankment, cross bars of width eight times the depth of borrow pits spaced 50 to 60 meters centre-to-centre should be left in the borrow pits.

l) Demarcation of mining area with pillars and geo-referencing should be done prior to start of mining.

> Enforcement & Monitoring Guidelines for sand Mining, 2020 (MoEF& CC)

The Ministry of Environment Forest & Climate Change formulated the Sustainable Sand Management Guidelines 2016 which focuses on the Management of Sand Mining in the Country. But in the recent past, it has been observed that apart from management and systematic mining practices there is an urgent need to have a guideline for effective enforcement of regulatory provision and their monitoring. Section 23 C of MMDR, Act 1957



empowered the State Government to make rules for preventing illegal mining, transportation and storage of minerals. But in the recent past, it has been observed that there was large number of illegal mining cases in the Country and in some cases, many of the officers lost their lives while executing their duties for curbing illegal mining incidence. The illegal and uncontrolled illegal mining leads to loss of revenue to the State and degradation of the environment.

- a) Parts of the river reach that experience deposition or aggradation shall be identified. The Leaseholder/ Environmental Clearance holder may be allowed to extract the sand and gravel deposit in these locations to manage aggradation problem.
- b) The distance between sites for sand and gravel mining shall depend on the replenishment rate of the river. Sediment rating curve for the potential sites shall be developed and checked against the extracted volumes of sand and gravel.
- c) Sand and gravel may be extracted across the entire active channel during the dry season.
- d) Abandoned stream channels on the terrace and inactive floodplains be preferred rather than active channels and their deltas and flood plains. The stream should not be diverted to form the inactive channel.
- e) Layers of sand and gravel which could be removed from the river bed shall depend on the width of the river and replenishment rate of the river.
- f) Sand and gravel shall not be allowed to be extracted where erosion may occur, such as at the concave bank.
- g) Segments of the braided river system should be used preferably falling within the lateral migration area of the river regime that enhances the feasibility of sediment replenishment.
- h) Sand and gravel shall not be extracted up to a distance of 1kilometre (1 km) from major bridges and highways on both sides, or five times (5x) of the span (x) of a bridge/public civil structure (including water intake points) on up-stream side and ten times (10x) the span of such bridge on down-stream side, subjected to a minimum of 250 meters on the upstream side and 500 meters on the downstream side.
- i) The sediment sampling should include the bed material and bed material load before, during and after the extraction period. Develop a sediment rating curve at the upstream end of the potential reach using the surveyed cross-section. Using the historical or gauged flow rating curve, determine the suitable period of high flow that can replenish the extracted volume. Calculate the extraction volume based on the sediment rating curve and high flow period after determining the allowable mining depth.
- j) Sand and gravel could be extracted from the downstream of the sand bar at river bends. Retaining the upstream one to two-thirds of the bar and riparian vegetation is accepted as a method to promote channel stability.
- k) The flood discharge capacity of the river could be maintained in areas where there is a significant flood hazard to existing structures or infrastructure. Sand and gravel mining may be allowed to maintain the natural flow capacity based on surveyed cross-section history. Alternatively, off-channel or floodplain extraction is recommended to allow rivers to replenish the quantity taken out during mining.
- l) The Piedmont Zone (Bhabhar area) particularly in the Himalayan foothills, where riverbed material is mined, this sandy-gravelly track constitutes excellent conduits and holds the



greater potential for groundwater recharge. Mining in such areas should be preferred in locations selected away from the channel bank stretches.

- m) Mining depth should be restricted to 3 meters and distance from the bank should be ¼th or river width and should not be less than 7.5 meters.
- n) The borrow area should preferably be located on the riverside of the proposed embankment because they get silted in the course of time. For low embankment, less than 6 m in height, borrow area should not be selected within 25 m from the toe/heel of the embankment. In the case of the higher embankment, the distance should not be less than 50 m. In order to obviate the development of flow parallels to the embankment, crossbars of width eight times the depth of borrow pits spaced 50 to 60 meter center-to-center should be left in the borrow pits.
- o) Demarcation of mining area with pillars and geo-referencing should be done prior to the start of mining.
- p) A buffer distance /un-mined block of 50 meters after every block of 1000 meters over which mining is undertaken or at such distance as may be the directed/prescribed by the regulatory authority shall be maintained.
- q) A buffer distance /unmined block of 50 meters after every block of 1000 meters over which mining is undertaken or at such distance as may be the directed/prescribed by the regulatory authority shall be maintained.
- r) River bed sand mining shall be restricted within the central 3/4th width of the river/rivulet or 7.5 meters (inward) from river banks but up to 10% of the width of the river, as the case may be and decided by regulatory authority while granting environmental clearance in consultation with irrigation department. Regulating authority while regulating the zone of river bed mining shall ensure that the objective to minimize the effects of riverbank erosion and consequential channel migration are achieved to the extent possible. In general, the area for removal of minerals shall not exceed 60% of the mine lease area, and any deviation or relaxation in this regard shall be adequately supported by the scientific report.
- s) Mining Plan for the mining leases(non-government) on agricultural fields/Patta land shall only be approved if there is a possibility of replenishment of the mineral or when there is no riverbed mining possibility within 5 KM of the Patta land/Khatedari land. For government projects mining could be allowed on Patta land/Khatedari land but the mining should only be done by the Government agency and material should not be used for sale in the open market.

The minerals reserve for riverbed area is calculated on the basis of maximum depth of 3 meters and margins, width and other dimensions as mentioned in para (s) above. The area multiplied by depth gives the volume and volume multiplied with bulk density gives the quantity in Metric Ton. In case of riverbed, mineable material per hectare area available for actual mining shall not exceed the maximum quantity of 60,000 MT per annum.

Demand and Utilisation of Sand

Sand is a multi-purpose topographical material. It is known as one of the three fundamental ingredients in concrete. The composition of sand is diverse. Mostly sand is made of silica which is a common element. It can also come from another source of minerals like quartz, limestone, or gypsum.

Page 9 of 89

District Survey Report Howrah District, West Bengal



From beds to flood plains to coastlines- we can find the sand at almost everywhere. The robustness of sand has played a significant role in everyday life. We use sand practically every other day.

Sand extraction from river beds and brick earth mining for making raw bricks are the main mining activities in the district. With a spurt in construction of real estate sectors and various govt. sponsored projects, the demand for both sand and bricks has increased manifold. The extraction of sand is carried out either manually or through semi- mechanized system. The depth of mining for both river bed sand and brick earth is restricted due to statutory provision in the regulations pertaining to conservation and development of minor minerals.

River sand mining is a common practice as habitation concentrates along the rivers and the mining locations are preferred near the markets or along the transportation route, for reducing the transportation cost.

In the real world, there are a lot of situations where we can find uses of sand. Followings are the common sand uses.

- 1. While bunging metal, we can mix sand with clay binder for frameworks used in the foundries.
- 2. Sand can be used for cleaning up oil leak or any spill by dredging sand on that spill. The material will form clumps by soaking up, and we can quickly clean the mess.
- 3. Sand can be used as a road base which is a protective layer underneath all roads
- 4. Industrial sand is used to make glass, as foundry sand and as abrasive sand.
- 5. One creative usage of sand is serving as a candle holder. We can try putting some sand before pouring tea light or any candle in a glass. It holds the candle still and refrain the candle from rolling by giving it an excellent decoration.
- 6. Adds texture and aesthetic appeal to space.
- 7. Sand is mostly pure to handle, promptly available and economically wise.
- 8. We use sand in aquariums, fabricating artificial fringing reefs, and in human-made beaches
- 9. Sandy soils are ideal for growing crops, fruits and vegetables like watermelon, peaches, peanuts, etc.
- 10. Sand can light a path by filling mason jars with sand and tea light which is another inexpensive way to make a walkway glow.
- 11. Sand helps to improve resistance (and thus traffic safety) in icy or snowy conditions.
- 12. We need sand in the beaches where tides, storms or any form of preconceived changes to the shoreline crumble the first sand.
- 13. Sand containing silica is used for making glass in the automobile and food industry- even household products for the kitchen.
- 14. Sand is a strong strand which is used for plaster, mortar, concrete, and asphalt.
- 15. The usual bricks formulated of clay only are way weaker and lesser in weight than blocks made of clay mixed with sand.

Page 10 of 89



2.1 Methodology of DSR Preparation

The steps followed during the preparation of District Survey Report are given in Figure 2.1. The individual steps are discussed in following paragraphs.



Figure 2.1: Steps followed in preparation of DSR

Data source Identification: District Survey Report has been prepared based on the primary data base and secondary data base collected and collated from different sources. It is very critical to identify authentic data sources before compiling the data set. The secondary data sources which are used in this DSR are mostly taken from public domain and or from the published report in reputed journals. Information related to district profile has been taken from District Census Report,2011 and District Statistical Handbook published by the Govt. of West Bengal. Potential mineral resources of the district have been described based on the published report of Geological Survey of India (GSI) or any other govt. agencies like MECL etc. List of mining lease, name of lease holder, lease/block area, resource in already allotted mining lease, revenue from minor mineral sector etc. have been collected from the concern DL & LRO offices of the district. Satellite images have been used for map preparation related to physiography and land use/land cover of the district.

Data Analysis and Map preparation: Dataset which are captured during the report preparation, are subjected to detail analysis work. District Survey Report involves the analytical implication of the captured dataset to prepare relevant maps.

Methodology adopted for preparation of relevant maps is explained below.

Land Use and Land Cover Map: Land Use and Land Cover classification is a complex process and requires consideration of many factors. The major steps of image classification include determination of a suitable classification system via Visual Image Interpretation, selection of training samples, Satellite image (FCC-False Color Composite) pre-processing, selection of suitable classification approaches, post classification processing, and accuracy assessment.

Here LISS-III satellite imagery has been taken for supervised classification as supervised classification can be much more accurate than unsupervised classification, but depends heavily on the training sites, the skill of the individual processing the image, and the spectral distinctness of the classes in broader scale.

According to the Visual Image Interpretation (Tone, Pattern, Texture, Shape, Color etc.) training set of the pixel has been taken. Pictorial descriptions of Land Use classification are explained in Figure 2.2.

Page 11 of 89



Agricultural Land - Based on their Geometrical shape, Red and Pink color tone, Agricultural Land has been identified.	Vegetation Covered Area - Area with continuous Red color tone, Vegetation Covered Area has been classified.
Agricultural Fallow Land - Based on their	Badland Topography- Area with Non
Geometrical shape, Yellowish green color	geometrical shape and Yellowish green color tone has been identified as Bad Land
tone, Agricultural Fallow Land has been identified.	Topography.
Settlement – Area with some geometrical	Water Bodies – Area with Blue color has
shape in a Linear Pattern including Light	been classified as Water Bodies.
Cyan Color has been recognized as Settlement Area.	
Figure 2.2: Pictorial description of Land U RESOURCE Sat 2 LISS III	

Page 12 of 89

District Survey Report Howrah District, West Bengal



<u>Geomorphological Map</u>: The major step of preparing Geomorphological Map is identifying features like – Alluvial Fan, Alluvial Plain, Hilly Region etc. from Satellite Imagery (FCC-False Colour Composite) via Visual Image Interpretation and then digitisation has been taken into the consideration to prepare map including all the Geomorphological features according to their location. Pictorial descriptions of Geomorphological unit's classification are explained in Figure 2.3.

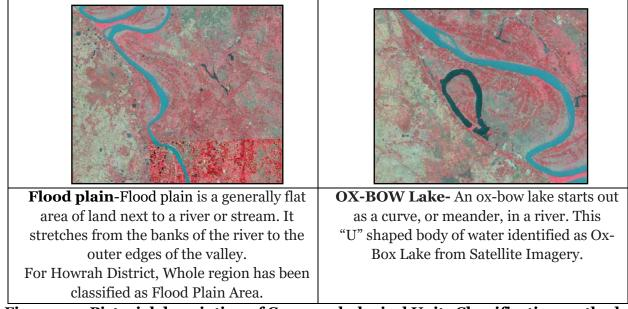


Figure 2.3: Pictorial description of Geomorphological Units Classification methods Source: *ISRO RESOURCE Sat 2 LISS III Sensor, November 2020)*

<u>Physiographical Map</u>: The major step of preparing Physiographical Map is generating contour at a specific interval to show the elevation of the area using Cartosat DEM.

Block Map/Transportation Map/Drainage Map:

- Raw Data collected from National Informatics Centre (NIC Website) during Sept 2020.
- > Data has been geo-referenced using GIS software.
- Digitization of block boundary, district boundary, state boundary, international boundary, and district headquarter, sub-district headquarter, places, road, railway, river, nala etc.
- > Road name, River name, Railway name has been filled in attribute table of the Layers
- > Final layout has been prepared by giving scale, legend, north arrow, etc.

Earthquake Map:

- > Raw data collected from **Ministry of Earth Science**.
- > Data has been geo-referenced using GIS software.
- > Digitization of Earthquake zone and superimposed it over Block Boundary.
- > Zone name has been filled in attribute table of the Layers
- > Final layout has been prepared by giving scale, legend, north arrow, etc.

Page 13 of 89



Soil Map:

- Raw data collected from National Bureau of Soil Survey and Land Use Planning during Sept 2020.
- > Data has been geo-referenced using GIS software.
- > Digitization of Soil classification zone and superimposed it over District Boundary.
- > Soil classification has been filled in attribute table of the Layers.
- > Final layout has been prepared by giving scale, legend, north arrow, etc.

Wildlife Sanctuary and National Park location Map:

- Raw data obtained from ENVIS Centre on Wildlife & Protected Areas during August 2020.
- > Data has been geo-referenced using GIS software.
- Digitization of Wildlife Sanctuary and National Park and superimposed it over Block Boundary.
- Wildlife Sanctuary & National Park name has been filled in attribute table of the Layers Final layout has been prepared by giving scale, legend, north arrow, etc.

Primary Data Collection: To prepare DSR, primary data has been collected and field work has also been carried out for the district. Field study involves assessment of the mineral resources of the district by means of pitting / trenching in specific interval. This provides clear picture of mineral matters characterization and their distribution over the area.

Replenishment study: One of the principal causes of environmental impacts of river bed mining is the removal of more sediment than the system can replenish. Therefore, there is a need for replenishment study for riverbed sand in order to nullify the adverse impacts arising due to excess sand extraction. The annual rate of replenishment carried out on every river of the district to have proper assessment of the potential sand reserve.

Four times physical survey has been carried out by GPS/DGPS/ Total Station to define the topography, contours and offsets of the riverbed. The surveys clearly depict the important attributes of the stretch of the river and its nearby important civil and other feature of importance. This information will provide the eligible spatial area for mining.

Report Preparation: The district survey report portrays general profile, geomorphology, land use pattern and geology of the district. The report then describes the availability and distribution of riverbed sands and other minor minerals in the district. Apart from delineation the potential mining blocks, the report also includes inventorization of the minerals, recent trends of production of minor minerals and revenue generation there from. Annual replenishment of the riverbed sand has been estimated using field observation, satellite imagery and empirical formula. The road network connecting arterial road to potential mining blocks has been identified. Potential environmental impacts of mining of these minerals, their mitigation measures along with risk assessment and disaster management plan have also been discussed. Finally, the reclamation strategy for already mined out areas is also chalked out.

Page 14 of 89



3 General Profile of the district

a) General Information

Howrah district (also known as Haora) is one of the twenty-three districts of the West Bengal state in eastern India. Howrah district is one of the highly urbanized areas of West Bengal. The district is named after its headquarters, the city of Howrah. Howrah is the second largest city and second smallest district after Kolkata. The district is the second largest town within the Kolkata metropolitan Area, and also in the state of West Bengal. Howrah has been conceived as a twin city of Kolkata, with the river Hooghly acting as a barrier between these two cities (https://en.wikipedia.org/wiki/Howrah).

The Howrah district lies between 22°48' North and 22°12' North Latitudes and between 88°23' East and 87°50' East Longitudes. The district is bounded by the Hooghly River and the North Twenty-Four Parganas and South Twenty-Four Parganas districts on the east, on the north by the Hooghly district (Arambagh and Srirampur Sub-divisions), and on the south by Purba Medinipur district (Tamluk Sub-division). On the west Howrah district is bordered by the Ghatal Sub-division of Paschim Medinipur district, and partly by the Arambagh Sub-division of Hooghly district to the north-west, and the Tamluk Subdivision of Purba-Medinipur district to the southwest. Boundaries of the district are naturally determined by Rupnarayan River on west and southwest, and by Bhagirathi-Hooghly River on east and south-east side. On north side, the boundary is an artificial one except for Bally Canal on north-east and Damodar River on north-west (Census, 2011).

The district has 2 (two) Sub-divisions, viz. Haora Sadar Sub-division and Uluberia Subdivision. There are 14 Community Development (C.D.) Blocks, one Municipal Corporation and 2 Municipalities in the district. Haora Sadar Sub-division has got 5 C.D. Blocks namely Bally-Jagacha, Domjur, Panchla, Sankrail and Jagatballavpur. Uluberia Sub-division has got 9 C.D. Blocks namely Amta-I, Amta-II, Bagnan-I, Bagnan-II, Uluberia-I, Uluberia-II, Shyampur-I, Shyampur-II and Udaynarayanpur. There are 19 Police Stations (P.S.) in the district. Under Haora SadarSub-division 12 P.S. are situated viz. Bally, Liluah, Domjur, Jagacha, Sankrail, Panchla, Jagatballavpur, Howrah, Golabari, Malipanchghara, Shibpur and Bantra. Under UluberiaSubdivision 7 P.S. are situated viz. Uluberia, Bauria, Amta, Joypur, Udaynarayanpur, Bagnan and Shyampur (Census, 2011).

Page 15 of 89



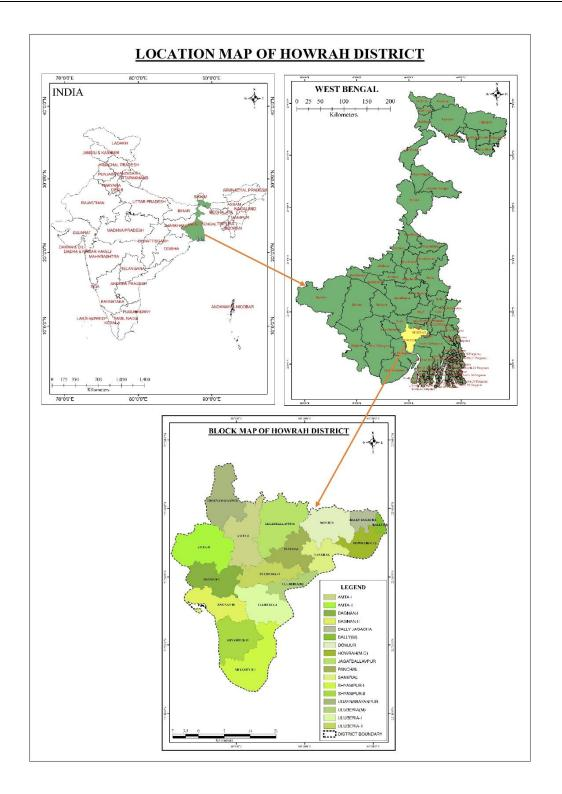


Figure 3.1: Location Map of Howrah (Source: National Informatics Centre and ESRI Base Map, November 2020)

Page 16 of 89



			Pancha		A .maa		
Sub-Division	C.D.Block /			C	Mouzas	Area (Sq. Km.) (2011)	
Sub-Division	М.С./ М	Samity	Gram	Gram Sansad	(2011)		
Sadar Sub-Div.	5/ 1/ 1	5	67	1067	167	450.65	
	Bally-Jagacha	1	8	141	3	31.19	
	Domjur	1	18	279	39	97.20	
	Panchla	1	11	185	26	71.03	
	Sankrail	1	16	263	23	59.56	
	Jagatballavpur	1	14	199	76	128.12	
	Howrah (M.C.)	-	-	-	-	51.74	
	Bally(M)	-	-	-	-	11.81	
Uluberia Sub-Div.	9/ 0/ 1	9	90	1363	567	940.66	
	Uluberia-I	1	9	145	71	96.85	
	Uluberia-II	1	8	134	32	70.47	
	Amta-I	1	13	173	80	118.54	
	Amta-II	1	14	168	69	137.45	
	Udaynarayanpur	1	11	154	75	109.61	
	Bagnan-I	1	10	163	49	79.74	
	Bagnan-II	1	7	123	48	75.86	
	Shyampur-I	1	10	156	67	117.10	
	Shyampur-II	1	8	147	76	101.32	
	Uluberia(M)	-	-	-	-	33.72	
District Total : 2	14/ 1/ 2	14	157	2430	734	1467.00	

Table 3.1: Block distribution of Howrah District

(Source: <u>http://wbpspm.gov.in/publications/District%20Statistical%20Handbook</u>)

Page 17 of 89

District Survey Report Howrah District, West Bengal



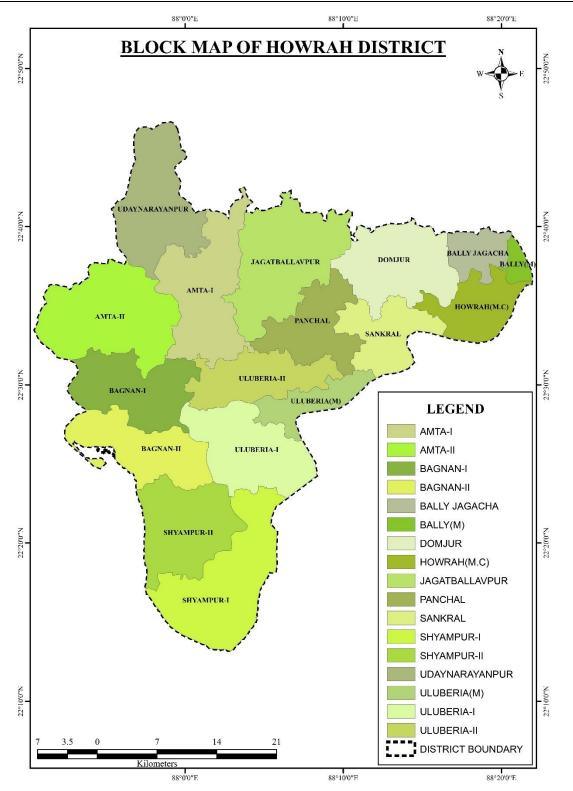


Figure 3.2: Block divisional map of Howrah (Source: National Informatics Centre, September 2020)

Page 18 of 89



b) Climate Condition

The climate of this district is characterised by an oppressive hot summer, high humidities nearly all the year round. The winter season commences by about the middle of November and continues till the end of February. The period from March to May is the summer season. The southwest monsoon season is from June to September. October and first half of November constitute the post-monsoon season.

(https://imdpune.gov.in/library/public/Climate%20of%20WestBengal.pdf).

c) Rainfall

The average annual rainfall in the district is 1245.06 mm as recorded between year 2017 and 2021. The variations in the annual rainfall within the district and from year to year are not large. The rainfall during the monsoon season – May to September – constitutes 75 percent of the annual rainfall; July and August are the rainiest months. The district receives a mean annual rainfall varying from 948.20 mm. to 1489.3 mm <u>Customized Rainfall Information System (CRIS)</u> (imd.gov.in).

The information on annual rainfall for the five years from 2017 to 2021 for the district Howrah is given in Table 3.2. Average rainfall of the district explained graphically in Figure 3.3.

YEAR	2017	2018	2019	2020	2021	AVERAGE	
JAN	0	0	0	25.9	0	5.18	
FEB	0	3.6	75.3	2.1	0.2	16.24	
MAR	12.4	0.6	22.6	47.4	3.3	17.26	
APR	12.2	66.4	69.8	12.4	10.3	34.22	
MAY	136.3	87.3	101.9	245.7	283.9	171.02	
JUN	221.3	137.4	73.7	212.4	255.8	180.12	
JUL	404.2	319.9	174.7	309.7	235.9	288.88	
AUG	200.9	188.4	230.6	281.8	225.6	225.46	
SEPT	147.4	96.9	169.8	117	228.2	151.86	
ОСТ	155.2	22.9	144.6	68.3	103.3	98.86	
NOV	23.6	1.1	52.5	1.3	32.8	22.26	
DEC	21.5	23.7	13.3	0	110	33.7	
TOTAL	1335	948.2	1128.8	1324	1489.3	1245.06	

Table 3.2: Annual rainfall (in milimeter) recorded in Howrah District

Source: Website of Indian Meteorological Department, Govt. of India

Page 19 of 89



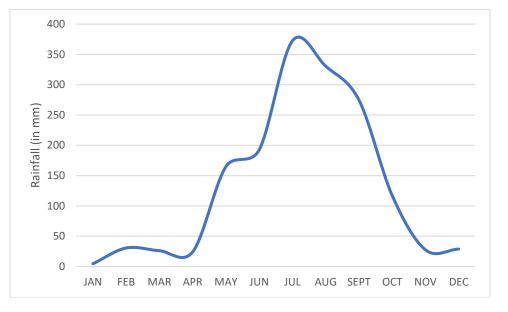


Figure 3.3: Graphical representation of Howrah District rainfall

• Temperature:

Temperature along with other meteorological conditions of the district is more or less uniform. The cold season commences by about the middle of November when the temperature begins to decrease. January is the coldest month with the mean daily maximum and minimum temperature at 28 °C and 18°C respectively. By about the end of February the temperature begins to increase and May is found as the hottest month, the mean maximum daily temperature is 39°C and the mean minimum daily temperature is 28°C. The average maximum and minimum temperature recorded in Howrah is given in Table3.3.

Month	Januar Y	Februa ry	Marc h	Apr il	May	Jun e	Jul y	Augu st	Septemb er	Octob er	Novemb er	Decemb er
Maximum temperatu re (°c)	28	32	37	40	39	37	34	33	33	32	31	28
Minimum temperatu re (°c)	18	20	24	27	28	29	28	27	26	25	22	19
Average temperatu re (°c)	23	26	30.5	33. 5	33.5	33	31	30	29.5	28.5	26.5	23.5

Table 3.3: Monthly mean temperature (in °C) distribution of Howrah district

Source: https://www.worldweatheronline.com/Howrah-weather-averages/west-bengal/in.aspx



d) Topography & Terrain

The Howrah district is underlain by unconsolidated Quaternary alluvium laid down by the South flowing Bhagirathi-Hooghly River System. The alluvial sediments in the form of flood Plain deposits consists of the sands of various grades, silt and clay with occasional gravel beds. The sands are fine to coarse grained and sub-rounded. Immediately below the land surface a thick layer of sticky clay ranging in thickness between 30-70 m and often broken either by sand lenses or silt is encountered. Exploratory drilling carried out in parts of the district has revealed the presence of clay bed around a depth of 300mbgl.

The topography of the land is almost flat alluvial plain. In majority of area in the district, water drainage is a problem. Uluberia sub-division is known as the humming place of agricultural activities. Topography and agro climatic characteristics hemmed in between the Hooghly (Bhagirathi) on the east and the Rupnarayan on the west, and intersected by the Damodar. Geologically, the Howrah district is located in the stable shelf on the south-western flank of the Bengal Basin.

Page 21 of 89

District Survey Report Howrah District, West Bengal



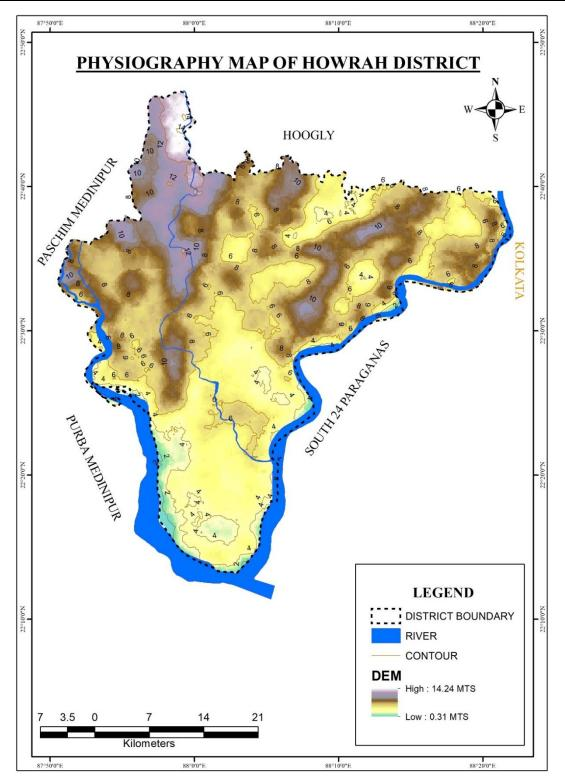


Figure 3.4: Physiographic map of Howrah District

(Source: Cartosat-1, Bhuvan India, September 2020)

Page 22 of 89



e) Water Course & Hydrology

The Ground water in Howrah district, occurs under both water table and confined to semiconfined conditions in aquifer which starts from 4.236 mbgl. The shallow aquifer are tapped by dug wells, while the deeper aquifers are tapped by medium to heavy duty tubewells. Dug wells in the district generally vary in depth from 5-15 mbgl. The majority of them being restricted to 10m depth. Some open wells tend to dry up in summer as they are restricted either to the silty clay zone or tapped very little upper part of the aquifer zones. The northern parts of the district comprising the blocks of Udyanarayanpur, Amta I & II, Jagatballabhpur and Domjur Blocks are characterized by water table aquifers.

The aquifer occurs in the depth range of 14-300 m bgl. The sand horizon is separated by impervious clay layers. Amongst 14 blocks of the district, in 5 blocks ground water occurs under water table condition and is fresh down to the explored depth of 350 m bgl whereas in 9 other blocks ground water occur under semi confined to confined condition. The ground water in aquifer down to 160 m bgl are brackish to saline in nature (EC 590 – 6560 μ S/cm) and the ground aquifer below 160 m down to 300 is fresh water in the m in nature http://cgwb.gov.in/documents/Bhujal news 24 1.pdf).

Page 23 of 89



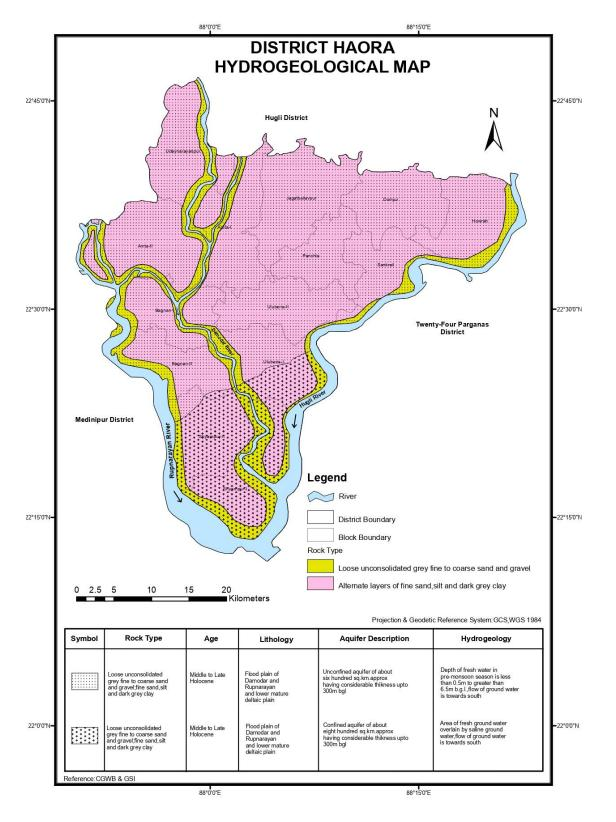


Figure 3.5: Hydrogeological map of Howrah district

Page 24 of 89



f) Ground Water Development

At present ground water development in the district is very less with shallow tubewells as well as deep tubewells also. As per the Groundwater Estimation Committee (1997) the total groundwater resources thus calculated is about 33330 M.ham. About 6870 M.ham is being withdrawn for different purposes which is about 20.61%.

Estimation of ground water has been calculated based on the data of shallow tube wells tapping the confined aquifers which are being utilized for pipe water supply and irrigation also. Thus, developing through deeper aquifers may be taken up by constructing deep tube wells applying cement sealing techniques in the arsenic affected blocks of the districts.

Over all stage of ground water development is 34% in the Howrah district which implies safe stage (CGWB, 2017). Ground water resources estimation of 2013 (calculated using GEC 1997 Methodology) have been considered in case of Howrah, West Bengal. However, the groundwater development status is not uniform throughout the district.

Depth to water level in the district is varies from mostly between 5 to 10m during post monsoon period and 10 to 20m during pre-monsoon period as represented in the Figure 3.6

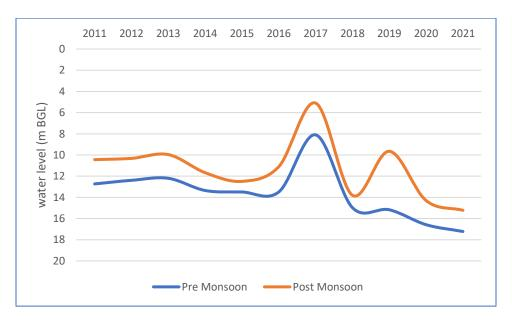
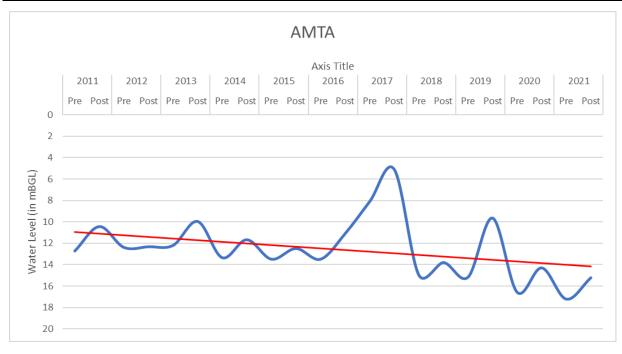


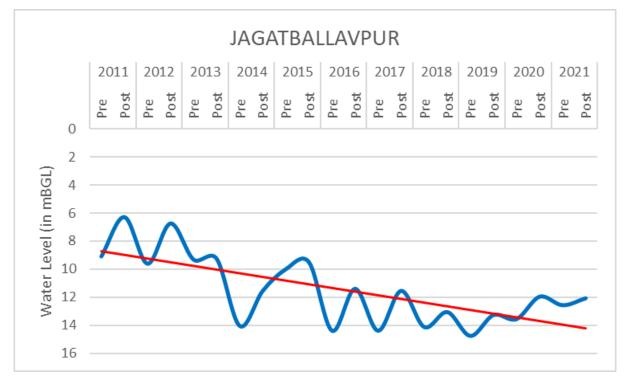
Figure 3.6: Graphical representation of pre-monsoon and post-monsoon water level data of Amta, Howrah

Hydrographs showing variation in water level observed in between 2011 to 2021 in the district is given in Figure 3.7.

Page 25 of 89







Page 26 of 89



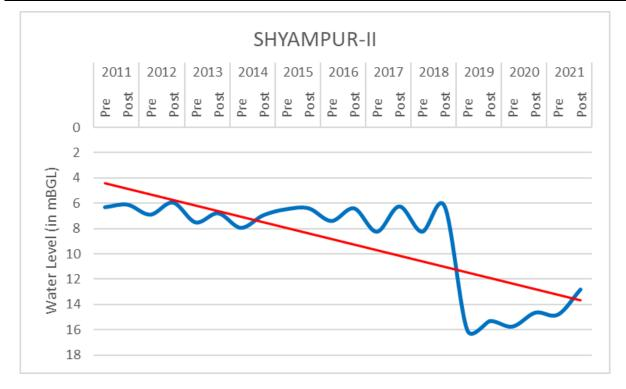


Figure 3.7: Block wise Hydrograph showing variation of water level during 2011 to 2021

g) Drainage System

The Drainage system of district Howrah consists of few major rivers and numerous canals and irrigation channels of water. Due to the typical geographical position, the Western channel of mighty Himalayan River Ganga (also known as Hooghly or Bhagirathi-Hooghly) meets the rain fed streams of Rupnarayan and Damodar flowing in South-Easterly direction inside the district. Thus, the major rivers of this district are of two types– Snow-fed and Rain-fed. Along with these major rivers, rivers Saraswati and Mundeshwari are two other important watercourses flowing through the district.

Drainage map of Howrah district is furnished as Figure 3.8 and in Plate 1A.

Page 27 of 89



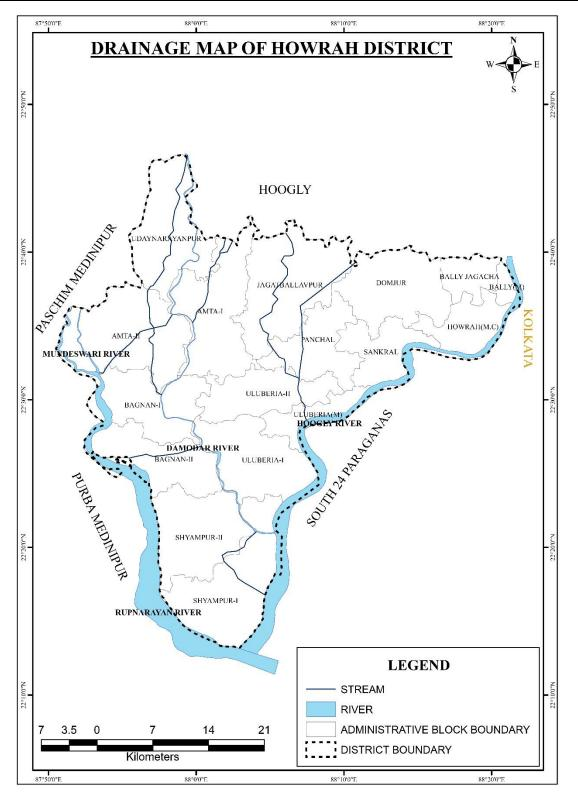


Figure 3.8: Drainage map of Howrah District (Source: National Informatics Centre, September 2020)

Page 28 of 89



h) Demography

According to the 2011 census Howrah district has a population of 4273099, The district has a population density of 3,306 inhabitants per square kilometer. Its population growth rate over the decade 2001-2011 was 13.31%. 63.38% of the population lives in urban areas. Howrah has a sex ratio of 935 females for every 1000 males and a literacy rate of 83.85%. Scheduled Castes and Scheduled Tribes make up 14.82% and 0.31% of the population respectively. Total area in Howrah district is 1467 km². Total population is 4,273,099 as per census 2011 records. 57.91% of the population live in Howrah Sadar subdivision and rest 42.09% live in Uluberia subdivision. Population Density: 2913 per km² (https://en.wikipedia.org/wiki/Howrah_district#Demographics)

Sub-Division /	Total Po	Literacy Rate		
C.D.Block / M.C./ M	Male	Female	Total	(Percent)
Sadar Sub-Division	1318254	1156128	2474382	85.30
Bally-Jagacha	86464	78067	164531	87.75
Domjur	158839	152593	311432	81.33
Panchla	109209	104637	213846	78.98
Sankrail	152910	138014	290924	83.11
Jagatballavpur	114161	111050	225211	79.20
Howrah (M.C.)	547068	460464	1007532	88.71
Bally(M)	149603	111303	260906	88.90
Uluberia Sub-Division	923644	875073	1798717	80.53
Uluberia-I	92768	89363	182131	77.39
Uluberia-II	83619	78237	161856	78.05
Amta-I	102167	97997	200164	81.26
Amta-II	97511	91748	189259	81.47
Udaynarayanpur	88390	83632	172022	81.05
Bagnan-I	97904	93321	191225	84.02
Bagnan-II	75390	70908	146298	82.57
Shyampur-I	93091	89458	182549	78.96
Shyampur-II	86961	84117	171078	80.49
Uluberia(M)	105843	96292	202135	80.03
District Total	2241898	2031201	4273099	83.31

Table 3.4: Demographic distribution of Howrah District

Page 29 of 89



Table 3.4 shows the district demographic profile based on Census 2011. Block-wise literacy rate of the population is described as the percentage of literates. Figures 3.9 and 3.10 representing population distribution of the district and block-wise literacy rate respectively.

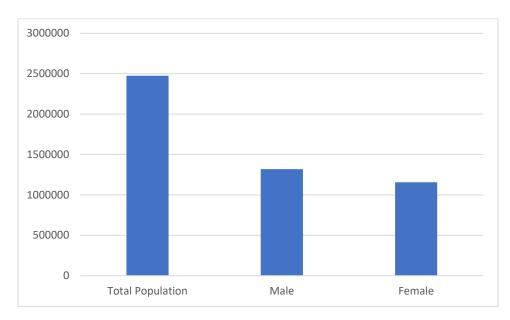


Figure 3.9: Population distribution of the district

(Source: <u>http://wbpspm.gov.in/publications/District%20Statistical%20Handbook</u>)

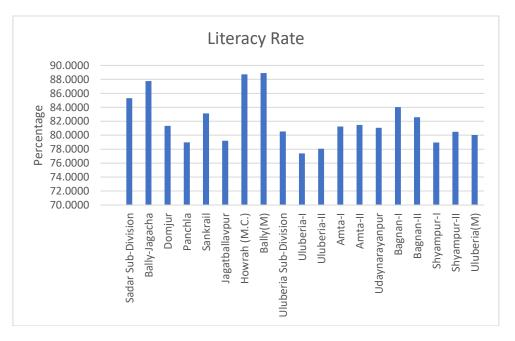


Figure 3.10: Block-wise Literacy rate of the district

(Source: <u>http://wbpspm.gov.in/publications/District%20Statistical%20Handbook</u>)

Page 30 of 89



i) Cropping pattern

The main crops of the district are rice and potato and the cash crop is jute and oil seeds. Out of the total net cropped area, 115,800 hectares were under cereal cultivation as per 2011 statistics. A compact area of the district has already been devoted to horticulture which falls specifically between Bally and Sankrail Police Stations. The light soils of Haora district are distinctly suitable for the cultivation of garden crops all the year round. For this type of soil, very little of land management is actually required.

Rupnarayan-Damodar Plain area is suitable for the growth of paddy, jute, potato etc. In the Southern parts of this region, the soil is saline and coconut trees are grown in plenty. The Hooghly-Damodar Plain is good for the growth of paddy. Musuri pulses, khesari pulses etc. are also grown in this region. The soils of the Hugli Flats comprise of silt clay, sandy clay, loam and saline soils.

The coarse texture soil, chiefly the sandy loams, occurs along the river beds. The soil of the lower parts of this region is predominantly saline. This type of soil is very much helpful for the luxuriant growth of coconut trees, potato, cabbage, cauliflower, radish and brinjal. Hence all these crops are extensively grown in this region.

	Crops	2008-09	2009-10	2010-11	2011-12	2012-13
Fo	odgrains:					
1.	Rice	1795	1678	2639	2105	2579
	Aus	2342	1263	2750	969	3236
	Aman	1934	1395	2268	1438	2254
	Boro	1601	2177	3297	3193	3073
2.	Wheat	1567	-	2040	1187	2808
3.	Barley	-	-	-	-	-
4.	Maize	1153	1193	1218	1184	1322
5.	Other Cereals	-	-	-	-	-
	Total Cereals	1794	1677	2637	2103	2578
6.	Gram	-	-	918	-	-
7.	Tur	-	-	-	-	-
8.	Other Pulses	795	709	717	988	968
	Total Pulses	795	709	721	988	968
	Total Foodgrains	1786	1673	2621	2090	2555
	Oil Seeds:					

Table 3.5: Yield rates of Principal Crops in the district of Howrah District Kilogram per bectare

Page 31 of 89



	Crops	2008-09	2009-10	2010-11	2011-12	2012-13
1.	Rapeseed & Mustard	424	953	684	530	867
2.	Linseed	-	-	-	-	-
3.	Other Oil seeds	1392	1376	1487	1926	2472
	Total Oil seeds	1231	1325	1319	1596	2281
	Fibres*:					
1.	Jute	15.1	18.2	20.2	17.2	18.2
2.	Mesta	-	-	-	-	-
3.	Other Fibres	1.3	1.2	1.5	1.1	1.3
	Total Fibres	14.7	17.6	20.2	16.8	17.8
м	iscellaneous crops :					
1.	Sugarcane	87747	-	81190	85672	101323
2.	Potato	9941	36130	36458	21985	31866
3.	Tobacco	-	-	-	-	-
4.	Теа	-	-	-	-	-
5.	Chillies (dry)	1022	1034	1037	1051	1062
6.	Ginger	1257	1257	1257	1325	1628
To cro	-	10099	34225	35022	20898	30433

(Source: <u>http://wbpspm.gov.in/publications/District%20Statistical%20Handbook</u>) (Access On: November 2022)

j) Land Form and Seismicity

The seismic hazard map of India was updated in 2000 (Figure 3.11 by the Bureau of Indian Standards (BIS). Western sections of the northern districts of Jalpaiguri and Coochbehar lie in Zone V. The remaining parts of these two districts, along with the districts of Darjeeling, Uttar Dinajpur, Dakshin Dinajpur, Maldah, 24 North Parganas and 24 South Parganas lie in Zone IV. The rest of the state along with the city of Kolkata lies in Zone III. The Howrah district falls under the Seismic Zone III, indicating the district under Moderate Damage Risk Zone.



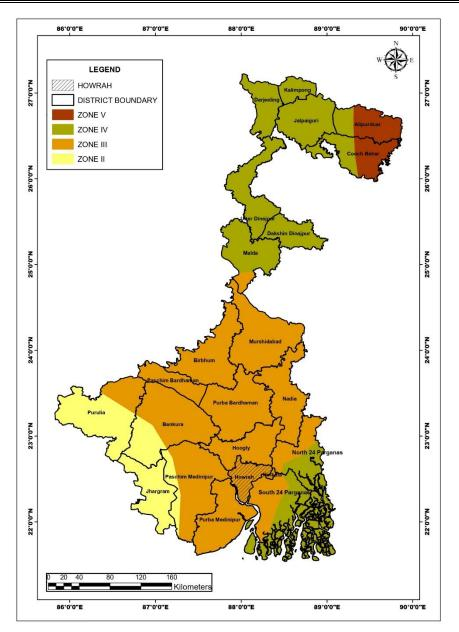


Figure 3.61: Earthquake zonation map of West Bengal highlighting the Howrah district position

(Source: <u>https://pib.gov.in/PressReleasePage.aspx?PRID=1740656</u>) September 2020

k) Flora

There is a high degree of composition of vegetation of the district Howrah almost exclusively having aquatic or palustrine plants such as Hydrilla, Utricularia, Caesulia in view of the predominance of low-lying swampy land laid out in rice fields in the entire region. There are semi-spontaneous plants that form the village shrubberies of Central Bengal, such as Glycosmis, Trema, Urena, Solanum, Datura, Leonotis and the like. The weedy vegetation of the waste places,

Page 33 of 89



one of the striking features of the district as it occurs in these places in exotic extent. Many of these weeds are actually the natives of America, such as Scoparia, Ageratum, Evolvulus, Nummularius and Peperomia pellucida.

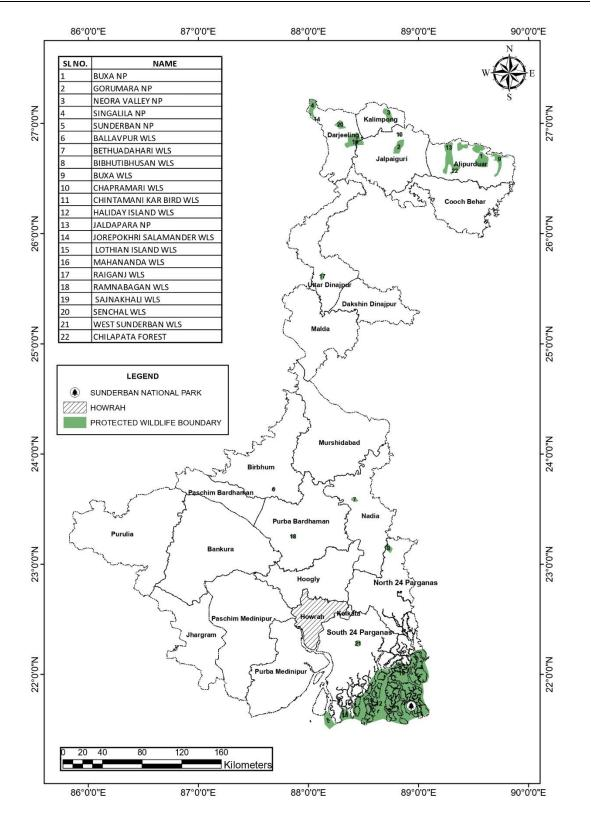
The uniqueness of the district Howrah can be further elaborated by the presence of the largest Botanical Garden in India which is one of the largest in Asia. Formerly called the Royal Botanic Garden, the Indian Botanic Garden is situated within the jurisdiction of Shibpur Police Station, absolutely adjacent to the limits of the Howrah Municipal Corporation and on the right bank of Hooghly River. It spreads over an area of 273 acres, Trees of the rarest kinds from Nepal and the Cape, Brazil and Penang, Java and Sumatra are gathered together in that spot. The mahogany towers there, and the Cuba palms form an avenue like the aisle of some lofty cathedral. Noble mango trees and tamarinds are dotted about the grassy lawns, and there are stately casuarinas, around whose stems are trained climbing plants. There are plantains of vast size and beauty from the Malay Archipelago and giant creepers from South America. The crimson hibiscus and scarlet passion-flower dazzle the eye, and the odour of the champak and innumerable jasmines float upon the breeze (Census, 2011).

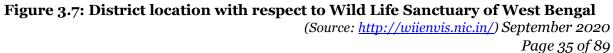
l) Fauna

As there is no extensive forest area and the district is fringed with factories and under cultivation elsewhere, wild animals have always been scarce in the district. The mammals that occur in the district include some fox-type animals, some types of cat, otters, civets, mongooses, hare, porcupine, squirrel, house mouse and rats, rhesus macaque and langur (in the vicinity of Sibpur Botanical Garden), flying fox (Badur), Indian False Vampire (Chamchika) and of course, the Gangetic Dolphin (Susuk).

There are some 66 species of bird in the district. During winter season it has been observed that Snipe of two or three varieties are fairly numerous in the paddy fields in the Domjur, Sankrail and Jagatballavpur Police Stations in the Haora Sadar Sub-division and also in the Uluberia Subdivision. The Common, Whistling and Cotton Teal are found in fair numbers in the flooded area between Maju and Amta, and sometimes two or three of the common varieties of duck. Of late, Santragachhi has shot to fame as an aviary for the migratory birds. Crocodiles are sometimes sighted on the banks of the Hooghly and Damodar rivers during the winter months; and during the rains they frequently find their way into tanks and flooded lowlands near the river. The principal varieties of river fish netted in the Hooghly River are hilsa, bhetki, tengra, and, during the season, topse or mango fish. The Hooghly River from Uluberia to Diamond Harbour is, in fact, noted for the delicious fish last named. Members of the carp family are found in almost every tank, and rui, mrigel and katla spawns are reared extensively (Census, 2011).









4 Physiography of the district

4.1 General Landforms

The district is largely having flat alluvial plain with a general slope towards South-East direction. It is seen that three tracts are formed in the district. The Eastern tract stretching amongst the Hooghly River and its branch Saraswati River, the central tract traversed by the Damodar River and its branch and the Western tract between the Damodar River and the Rupnarayan River. The average height of the areas for this district above the mean sea level ranges from 5 to 6 meters (Census, 2011).

4.2 Soil and rock pattern

The soil in the entire district Howrah is alluvial and varies from sand in the river beds to sticky clay in the interior along the silted-up streams and mud in the swamps. Clay soil and deep loamy soils prevail in the North and lighter loams in the South which are comparatively recent deposits. In terms of composition, the soil may be leele or sandy, entel or clayey, penko or muddy, dhasa or marshey and similar types (Census, 2011).

Figure 4.1 is showing soil pattern of the Howrah district and its characteristics are furnished as Table 4.1.

Page 36 of 89



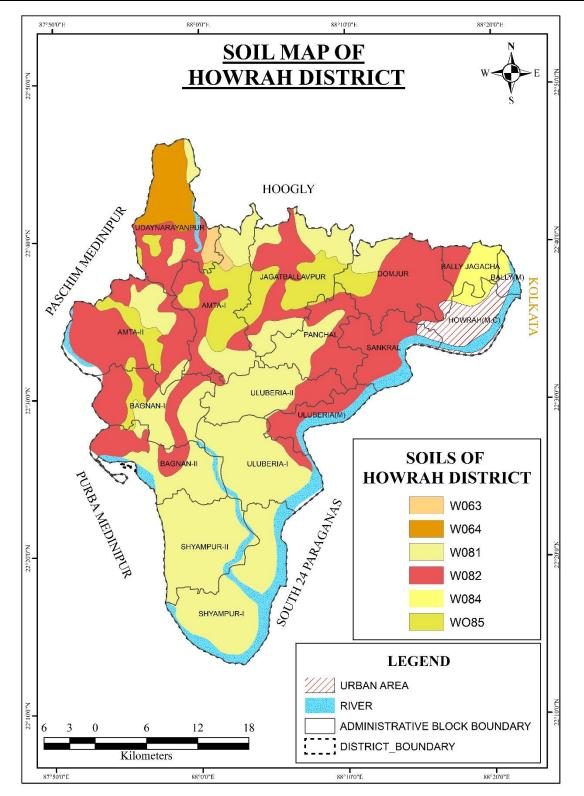


Figure 4.1: Soil Map of Howrah District

(Source: https://esdac.jrc.ec.europa.eu/content/west-bengal-soils-sheet-2) September 2020

Page 37 of 89



MAP SYMBOL	DESCRIPTION	TAXONOMIC NAME
	Very deep, moderately well drained, coarse loamy	Coarse loamy, Typic Ustifluvents
W063	soils occurring on level to nearly level flood plain with loamy surface and moderate flooding associated with very deep, poorly drained, fine soils	Fine, Aeric Haplaquepts
	Very deep, moderately well drained, coarse loamy soils occurring on very gently sloping flood plain with	Coarse loamy, Typic Ustifluvents
W064	loamy surface, moderate erosion and moderate flooding associated with very deep, moderately well drained, fine loamy soils	Fine loamy, Typic Ustifluvents
	Very deep, poorly drained, fine soils occurring on level	Fine, Aeric Haplaquepts
W081	to nearly level upper delta plain with clayey surface with moderate flooding associated with very deep, imperfectly drained, fine loamy soils	Fine loamy, Typic Ustorthentsts
W/00 2	Very deep, poorly drained, fine loamy soils occurring on level to nearly level upper delta plain on loamy	Fine loamy, Aeric Haplaquepts
W082	surface and subject to severe flooding associated with deep, poorly drained, fine loamy soils	Fine loamy, Aeric Haplaquepts
W084	Very deep, poorly drained, fine soils on level to nearly level upper delta plain with clayey surface and severe	Fine, Aeric Haplaquepts
W 084	flooding associated with very deep, poorly drained, fine soils	Fine, Typic Haplaquepts
	Very deep, poorly drained, fine soils occurring on level to nearly level marshes with clayey surface subject to	Fine, Aeric Haplaquepts
W085	severe flooding associated with deep, imperfectly drained, fine soils with severe flooding	Fine, Typic Ustochrepts

Table 4.1: Soil characteristics of the Howrah district

4.3 Different geomorphologic units

On the basis of the physiographical factors, the district is divided into three sub-micro regions.

1) **Rupnarayan-Damodar Plain**: The region lying between the Damodar River on the East and the Rupnarayan river on the West represents the Western tract. The Northern part of the region is higher the other regions. The gradual slope is towards South and South-East, although the area is plain. The predominance of many swamps and water creeks, riverine landscape and embankments built along the river course used to be an observed feature. The Rupnarayan river does not intersect the district and flows along the district boundary.

2) Hugli-Damodar Plain: The central low land areas between Damodar River on the West and Hooghly River on the East constitute this plain. The slope is gentle and as a result the rivers flow to the South. For this region there is a similarity with the physical landforms with that of the region falling under Rupnarayan-Damodar Plain. The region is drained by the Damodar River and its branch. Development of swamps and marshes has earmarked this region.

Page 38 of 89



3) Hugli Flats: The region is spread over the entire stretch of the alluvial flat area of Howrah district. Topographically, in due consideration of elevation, the Northern part is higher than the Southern part. The waterbodies, mainly the swamps and their outlets, drain towards South-East to reach river Hooghly (Census, 2011).

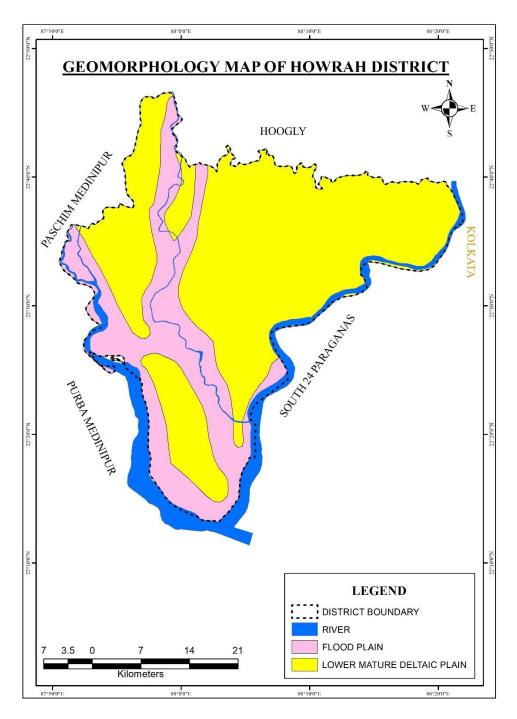


Figure 4.2: Geomorphological map of Howrah District

(Source: Resourcesat-1&2 – Liss-3, Bhuvan India, September 2020) Page 39 of 89



5 Land use pattern of the district

The city of Howrah is inhabited by a vast share of the total population of the district which is mainly employed in non-agricultural fields. The district consists of 727 inhabited villages of which 165 villages are in the urbanized Howrah Sadar Sub-division. The remaining 562 villages are in Uluberia which is a comparatively rural Sub-division. It is reiterated that there is no forest in the district. Out of the total land area of the district, 4,480 hectares of land is under 'current fallow', 1,500 hectares of land is under 'other than current fallow' and 79,410 hectares of land is 'net-area sown' in 2010-2011.

Table 5.1 gives land utilization status of Howrah district. Figure 5.1 is the pie diagram representing broad land use pattern of the district.

Year	2008-09	2009-10	2010-11	2011-12	2012-13
Reporting Area	138.68	138.68	138.68	138.68	138.68
Forest Area	-	-	-	-	-
Area under Non- agricultural use	53.14	52.03	53.12	50.12	50.62
Barren & unculturable land	-	-	-	-	-
Permanent pastures & other grazing land	0.09	0.09	-	-	-
Land under misc. tree groves not included in Net area sown	1.35	1.37	1.46	1.17	1.02
Culturable waste land	0.09	0.09	0.06	0.05	0.05
Fallow land other than Current Fallow	0.18	0.18	0.15	0.15	0.14
Current fallow	4.18	4.70	4.48	4.40	4.04
Net area sown	79.65	80.22	79.41	82.79	82.81

Table 5.1: Classification of Land Utilisation Statistics in the district

(In thousand hectares)

(Source: District Statistical handbook, 2013) (Access On: November 2022)



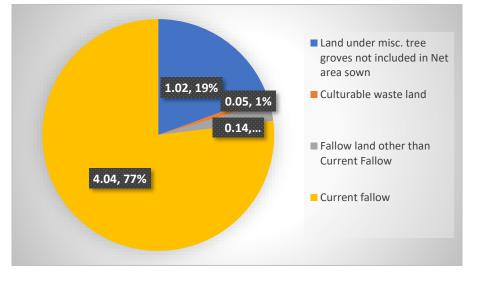


Figure 5.1: Land use pattern of Howrah District

Table 5.2: Distribution of Villages according to Agricultural Land Use. Census,2011

Sr. No.	Name of C.D. Block	Total area (in Hectares)	Percentage of cultivable area to total area	Percentage of irrigated area to total cultivable area
1	Udaynarayanpur	10961.05		56.65
1		, ,	73.74	
2	Amta-II	12545.78	67.2	69.83
3	Amta-I	10052.18	62.36	15.47
4	Jagatballavpur	10293.22	72.41	99.88
5	Domjur	4267.99	40.11	75.12
6	Bally	323.71	26.73	59.82
7	Sankrail	1666.51	61.86	23.63
8	Panchla	1753.43	74.69	16.87
9	Uluberia-II	3849.24	75.65	86.2
10	Uluberia-I	8699.26	67.02	72.48
11	Bagnan-I	5395.27	81.94	84.49
12	Bagnan-II	5646.95	75.65	42.14
13	Shyampur-I	10515.65	79.51	88.1
14	Shyampur-II	9233.47	77.23	37.32
	Total	95203.71	70.69	63.86

Table 5.2 shows the distribution of agricultural land, both irrigated and non-irrigated land in different blocks of Howrah district. In the district around 70.69% land area is available for cultivation. Irrigation is considered as an important factor for cultivation. As per the Census 2011 dataset, 63.86% of the cultivable land is under irrigation. The proportions of cultivable area in Bally block with respect to its total area is lowest, whereas Panchla is having lowest percentage of irrigated land with respect to total cultivated land. Figure 5.2 is the Land Use Land Cover map of the district.

Page 41 of 89



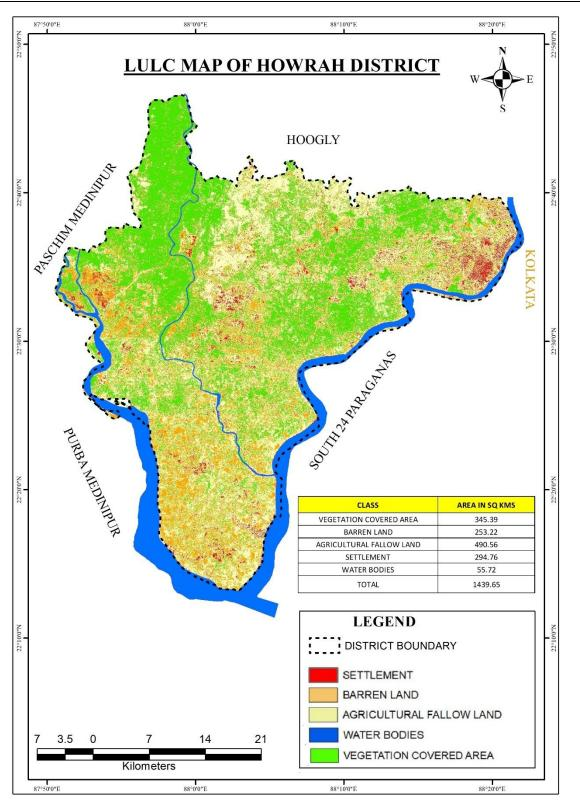


Figure 5.2: Land Use Land Cover map of Howrah District (Source: Resourcesat-1&2 – Liss-3, Bhuvan India, September 2020)

Page 42 of 89



5.1 Forest -detail of the district

There is no forest area in the district.

Howrah is often considered to be one of the most polluted cities of India, so much so that residents of different parts of the city suffer from respiratory ailments. Keeping this in mind, Miyawaki Forest is coming up in Howrah's Kamalpur Gram Panchayat on the river banks. The Panchayats and Rural Development Department has started the work. The area chosen is Shibgunj under Shyampur Block I in between Gadiara and Garchumuk on a 1,000 square metre plot.

5.2 Agriculture and Irrigation

It has been observed that the cultivators of the district divide land into several levels for convenience. The land which remains below the water level is called Jala (i.e., usually sali or paddy land) and when the land is above the water level, it is called Suna. Again, when the land is at a higher level it is called Danga. Interestingly out of the two other levels i.e., homestead (bastu) and the land immediately round the homestead (udbastu), the last named is important in terms of agriculture for production of garden crops. The sali and suna lands are most important for cultivation. There are also some classes of these lands in terms of yield. These categories are awal, doyam, seyam and chaharam (Census, 2011).

In 2010-11, 45,060 hectares of land in the district was under irrigation. Out of the total irrigated area, 29,630 hectares of land was irrigated by Government canals, 8,130 hectares by tanks and rest of the areas by tube wells and by other sources. Sources of minor irrigation in 2010-11 included deep tube wells, river lift irrigations and large number of shallow tube wells. (Census, 2011).

					(In thousa	nd tonnes)
	Crops	2008-09	2009-10	2010-11	2011-12	2012-13
Foodgrains:						
1.	Rice	207.0	191.2	304.8	225.3	286.8
	Aus	3.2	1.2	2.1	1.0	5.4
	Aman	124.1	100.0	166.5	93.5	151.9
	Boro	79.7	90.0	136.2	130.8	129.5
2.	Wheat	0.2	-	0.5	0.1	0.3
3.	Barley	-	-	-	-	-
4.	Maize	0.1	0.1	0.1	0.1	0.1
5.	Other Cereals	-	-	-	-	-

Table 5. 3: Production of Principal Crops in the district

Page 43 of 89



Total Cereals	Total Cereals			305.4	225.5	287.2
6.	Gram	-	-	(b)	-	-
7.	Tur	-	-	-	-	-
8.	Other Pulses	0.7	0.4	0.7	1.3	1.6
Total Pulses		0.7	0.4	0.7	1.3	1.6
Total Foodgrains		208.0	191.7	306.1	226.8	288.8
Oil Seeds:						
1.	Rapeseed & Mustard	0.5	0.9	1.0	1.2	0.8
2.	Linseed	-	-	-	-	-
3.	Other Oil seeds	7.8	9.8	8.4	13.8	17.2
Total Oil seeds		8.3	10.7	9.4	15.0	18.0
Fibres:*						
1.	Jute	52.9	54.6	64.7	85.6	43.2
2.	Mesta	-	-	-	-	-
3.	Other Fibres	0.1	0.1	(b)	0.1	0.1
Total Fibres		53.0	54. 7	64.7	85.7	43.3
Miscellaneous crops:						
1.	Sugarcane	5.3	-	1.4	5.2	4.1
2.	Potato	66.0	242.6	323.9	178.1	247.9
3.	Tobacco	-	-	-	-	-
4.	Теа	-	-	-	-	-
5.	Chillies (dry)	0.4	0.4	0.4	0.5	0.5
6.	Ginger	(b)	(b)	(b)	0.1	0.1
Total Miscellaneous crops		71.7	243.0	325.7	183.9	252.6

(Source: <u>http://wbpspm.gov.in/publications/District%20Statistical%20Handbook</u>) (Access On: November 2022)

5.3 Horticulture

The major horticultural vegetable crops found in the district are Tomato, Cabbage, Cauliflower, Brinjal, Onion, Peas, Cucurbits, Lady finger and Radish the major horticultural fruit crops grown in the district are mango, banana, Pineapple, guava, jackfruit, papaya, Lichi, Mandarin Orange, Sapota, etc.

Page 44 of 89



No	ume of Fruits/ Vegetables		Product	tion (thousand	tonnes)	
INA	line of Fruits/ vegetables	2008-09	2009-10	2010-11	2011-12	2012-13
А.	Fruits :					
	Mango	2.83	2.83	2.83	2.88	3.00
	Banana	8.40	8.40	8.50	8.99	9.01
	Pineapple	0.02	0.02	0.02	0.02	0.01
	Papaya	2.40	2.40	2.42	2.18	2.20
	Guava	2.04	2.04	2.04	2.05	1.80
	Jackfruit	1.64	1.64	1.64	1.64	1.67
	Litchi	0.58	0.58	0.58	0.63	0.63
	Mandarin Orange	-	-	-	-	-
	Other Citrus	1.40	1.40	1.40	1.45	1.47
	Sapota	0.71	0.71	0.71	0.70	0.81
	Others	0.67	0.67	0.67	0.67	0.68
	Total	20.69	20.69	20.81	21.21	21.28
В.	Vegetables :					
	Tomato	10.80	8.80	10.94	13.85	14.32
	Cabbage	19.50	19.50	19.77	22.00	22.45
	Cauliflower	17.50	17.50	19.76	22.10	22.50
	Peas	0.15	0.15	0.16	0.17	0.17
	Brinjal	27.26	25.77	22.68	31.39	30.04
	Onion	1.15	1.59	1.69	1.82	1.70
	Cucurbits	19.31	19.31	25.14	30.76	32.44
	Ladies Finger	12.45	12.45	17.90	18.30	16.85
	Radish	1.19	2.19	0.07	4.89	5.72
	Others	32.66	48.51	41.50	34.75	39.41
	Total	141.97	155.77	159.61	180.03	185.60

Table 5. 4: Production of Fruits and Vegetables in the district

(Source: <u>http://wbpspm.gov.in/publications/District%20Statistical%20Handbook</u>) (Access On: November 2022)

The floriculture of the district consists of various types of decorative plants, temperate and tropical flowers, etc. Flowers like Tuberose, Marigold, Gladiolus, Rose and seasonal flowers are main of the district (Table 5.6). In this district the most popular flowers are rose and marigold.



Name of				Production		
Flowers	Unit	2008-09	2009-10	2010-11	2011-12	2012-13
Rose	Crore Cut Flower	2.050	2.150	2.350	2.355	2.020
Chrysanthemum	"	0.559	0.595	0.595	0.595	0.400
Gladiolus	"	1.190	1.230	1.230	1.245	1.154
Tuberose	"	0.100	0.140	0.140	0.145	0.122
Marigold	' 000 MT	1.300	1.300	1.300	1.600	1.775
Jasmine	"	0.090	0.091	0.091	0.093	0.082
Seasonal Flower	"	1.081	1.081	1.089	1.216	1.100
Misc. Flower	"	0.320	0.320	0.322	0.402	0.395

Table 5.6: Production of Flowers in the district

(Source: <u>http://wbpspm.gov.in/publications/District%20Statistical%20Handbook</u>) (Access On: November 2022)

5.4 Mining

This district doesn't contain any prominent mineral reserve; however, silt and ordinary earth cutting is a running practice for preparation of bricks. Apart from these, Rupnarayan River is having some silt deposit, which is useful for brick manufacturing. Due to good connectivity with major cities of the state, brick industry in this district is flourishing.

Page 46 of 89



6 Geology

Howrah is the smallest district in West Bengal and it covers an area of about 1474 sq.km. The entire area of the district is occupied by Quaternary sediments of Hugli-Bhagirathi River system. The surficial Quaternary deposits constitute two morpho-stratigraphic / lithostratigraphic units. They are in order of decreasing antiquity Panskura formation of Middle to Late Holocene age (Chinsura formation/Katawa formation) and Present-day Hugli formation (Bhagirathi formation). The Panskura formation occupies almost the entire area of the district and is constituted of fluvial and tidal sediments. The sediments of this formation are characterized by an alternation of oxidized to unoxidized fine to very fine sand, silt with dark grey clay and lies in relatively higher elevation than the Hugli formation. The Hugli formation is characterized by the present-day river flood plain of unoxidized and less compact pale-yellow medium to fine sand and reddish-brown silt in the upper reaches of the rivers and pale to dark grey silt and clay in the lower reaches of the rivers. It occurs along the river Hugli Damodar, Rupnarayan and their existing tributaries. The colour of the sediments contributed by Damodar River is typically reddish brown due to the presence of latentes and those contributed by the Hugli River is pale to dark grey.

AGE	GEOLOGICAL UNIT	LITHOLOGY
Late Holocene to Recent	Hugli Formation	Loose unconsolidated grey fine to coarse sand and gravel
Middle to Late Holocene	Panskura Formation (Chinsura formation/ Katwa formation)	Alternate layers of sand, silt and dark grey clay

Table 6.1: Geological succession of Howrah

(Source: District Resource Map, Compiled by D. K. Bose, GSI, 2002)



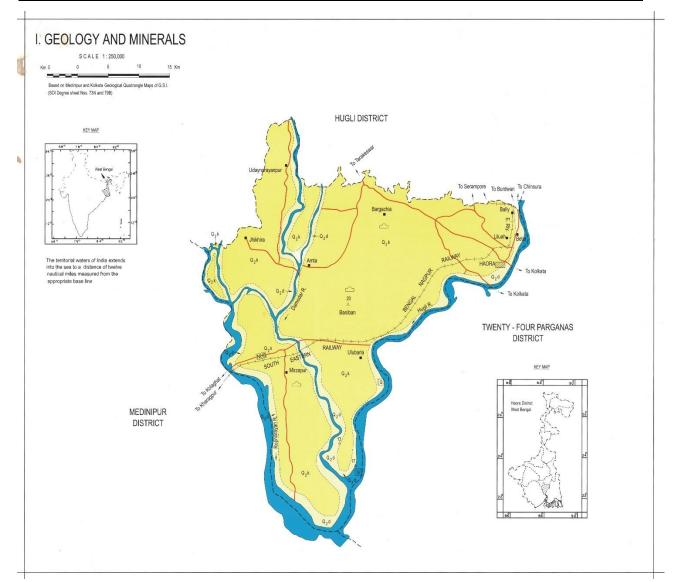


Figure 6.1: Geological map of Howrah district (Source: District Resource Map, Compiled by D. K. Bose, GSI, 2002)

LEGEND

LITHOLOGY

Q2d Loose unconsolidated grey fine to coarse sand and gravel

Q2k Alternate layers of fine sand ,silt and dark grey clay.

GEOLOGICAL UNIT

AGE Late Holocene

Hugli formation (present day flood plain)

Middle to Late Holocene

Panskura formation (≡ Chinsura formation/ Katawa formation)

Page 48 of 89



7 Mineral wealth

7.1 Overview of mineral resources:

The entire area of the district is completely blanketed by a sequence of Quaternary sediments of Ganga-Bhagirathi River system. There are no mineral occurrences in the district except silt, silty clay and sand of Hooghly, Damodar and Rupnarayan flood plains.

7.2 Details of Resources:

The riverbed mineral resources of the district whose categorization and estimation have been done are furnished in this section.

7.2.1. Sand and other riverbed minerals:

I. Drainage:

The Drainage system of district Howrah consists of few major rivers and numerous streams of River Ganga, Damodar and Rupnarayan River. The Western channel of mighty Himalayan River Ganga (also known as Hooghly or Bhagirathi-Hooghly) meets the rain fed streams of Rupnarayan and Damodar flowing in South-Easterly direction inside the district. Thus, the major rivers of this district are of two types– Snow-fed and Rain-fed. Along with these major rivers, rivers Saraswati and Mundeshwari are two other important watercourses flowing through the district. A brief description of the important streams and river channels of the district is depicted in the following paragraphs.

River Ganga (Hooghly or Bhagirathi–Hooghly): The lower course of river Ganga forms the Eastern boundary of the district with adjoining districts of North Twenty-Four Parganas, Kolkata and South Twenty-Four Parganas lying on the other shore. Being the lower course of the river, the flow is huge and carries large amount of silts and sediments. It touches the North-Eastern corner of the district near Bally where Bally Khal and Dankuni Drainage Canal joins the main course. It then flows in slightly South-West to South-ward path and receives Damodar and Rupnarayan as right-bank tributaries. The course of Ganga, especially in the Southern portion of the district is affected by the Tidal Forces of Bay of Bengal down South.

River Damodar: River Damodar is an important Rain-fed River flowing through the district Howrah. It emerges from Chhota Nagpur Plateau in Hazaribagh of the neighboring State of Jharkhand to the North-West of the district and passes in a South-East ward direction across the district. The journey, however short, used to have enormous impact on the human habitation of Bengal over last few Centuries owing to the frequently shifting path and recurrent floods. The river used to be referred to as 'Sorrow of Bengal'. However, subsequent to erection of several Dams and Drainage Canals, mainly under the Damodar Valley Corporation, the incidences of severe floods have been restrained. Due to its frequently shifting paths, several older and smaller channels of Damodar is spread in both side of the route of the river. Out of these, two important

Page 49 of 89



channels pass through district Howrah. The stream flowing to the West of the main flow, emerges as a tidal channel inside C. D. Block Amta II and debouches at the confluence of the river Rupnarayan and Mundeshwari inside the same C. D. Block. Another older channel named 'Kana Damodar' separates from the original river path up-North inside district Barddhaman and after entering district Howrah via district Hugli at C. D. Block Jagatballavpur near village Telihati, flows parallel to the main course. Kana Damodar, ultimately, is joined by Rajapur Drainage Canal to meet Ganga near Uluberia.

River Rupnarayan: Like Damodar, river Rupnarayan is also created by streams coming from Chhota Nagpur Plateau. One significant river of the region named Dwarakeswar being joined by river Shilabati forms river Rupnarayan which passes through districts Purulia, Paschim Medinipur and Purba Medinipur before meeting Ganga as a right bank tributary inside district Howrah. The present flow of the river enters district Howrah at C. D. Block Amta-II, receives river Mundeshwari as a tributary, flows in a more or less North-South direction to create the Western boundary of the district and takes a slight South-Eastward direction while crossing C. D. Block Shyampur-I before finally meeting river Ganga at Geonkhali creating the Southern tip of the district.

River Mundeshwari: River Mundeshwari is a small distributary of river Damodar emerging from the main flow in district Barddhaman. Crossing district Hugli, it enters district Howrah near village Mayrachak in C. D. Block Amta II and meets Rupnarayan as a left bank tributary in Kasmoli Gram Panchayat at the South West of C. D. Block Amta II.

River Saraswati: The ancient river Saraswati is a branch of river Ganga. It separates from the Ganga in district Hugli near Tribeni and flows in tortuous direction inside district Howrah before joining the main river. Saraswati enters district Haora at Baluhati and flows West ward till reaching Domjur, and beyond this point takes a sharp bend towards South to meet the mother river Ganga at Banupur in Sankrail C. D. Block.

Main water features such as tank, lake, reservoirs etc. District Howrah is enriched with a wide and well-connected network of Canals, Khal and Irrigation Channels; many of these, dates back to medieval time. During the British domain many new canals were erected followed erection of irrigation channels after independence. An old course of Chitor (Gaighata) – Bakshi Khal connects rivers Rupnarayan and Damodar. Two parts of Medinipur Drainage Canal passes through the district. The Western part connects rivers Rupnarayan with Damodar and the Eastern part connects rivers Damodar with Ganga and meets Ganga near Uluberia. The Haora Drainage Canal and Rajapur Drainage were built in the end of Nineteenth Century mainly as a part of development project of swampy region by the British. Bally Khal was also built in a similar purpose by the British colonisers connecting river Ganga with swampy lands of Dankuni are in neighboring district Hugli. Sankrail Khal is connected with river Saraswati and Sijberia Khal is connected with river Kana Damodar. However, establishment of Damodar Valley Corporation and Farakka Barrage after independence transformed the water features of the district Haora tremendously during last seven Decades. Located in the lower catchment area of two powerful rivers, Damodar and Ganga; district Haora was prey to frequent flooding till the middle of

Page 50 of 89



Twentieth Century. Many areas used to be submerged in a recurrent manner during Monsoon and numerous low-lying swamps prevailed across the district. During last seventy years, these events became rare and owing to the population pressure, at present there are very few swampy low lands and Beels (also spelt as Bil-Local connotation of marshy lakes and swamps) in the district. Some significant such lakes are still remaining in North-Eastern and Eastern parts of the district near Bally and near Uluberia, close to the path of river Ganga.

a) Drainage System with description of main rivers

Sl.no	Name of the River	Area Drained (square km)	% Area Drained in the District
1	Hooghly	115.17	7.99%
2	Damodar	503.94	35.00%
3	Rupnarayan	127.75	8.87%

Table 7.1: Drainage system with description of main rivers

b) Salient Features of important rivers and streams

Table.7.2: Salient Features of important rivers and streams

Sl.no	Name of the River or Stream	River District (in km) Place of Origin		Altitude at Origin
1	Hooghly	57.54 Giria, Murshidabad		25 m
2	Damodar	49.37	Palamau hills in Jharkhand	910 m
3	Rupnarayan	22.5	North West of Purulia (West Bengal)	213 m

II. Annual deposition of riverbed minerals

Annual deposition of riverbed minerals is dependent on various factors which are explained below.

A) Geomorphological studies

Geomorphological characteristic of a river is foremost factor for annual deposition of sedimentary load. The study includes following parameter:

i) Place of Origin

Details of origin of rivers of Howrah district are furnished in Table 7.3.

Page 51 of 89



Table 7.3: Place of Origin of important rivers and stu	eams
--------------------------------------------------------	------

Sl.no	Name of the River or Stream	Place of Origin		
1	Hoogly	Giria, Murshidabad		
2	Damodar	Palamau hills in Jharkhand		
3	Rupnarayan	North West of Purulia (West Bengal)		

ii) Catchment Area

Rivers of District Howrah are described as off shoots of the rivers Padma or Ganga. The Hugli River, Damodar and Rupnarayan rivers are collectively forming catchment area of Howrah district.

iii) General profile of river stream

River profile has been studied along the cross-section lines which was chosen based on the drastic variation of the river widths, proximity of the operating sand 'ghats' and the position of the sand bars.

Relative disposition of rivers in Howrah district along with the distribution of the section lines are shown in Figure 7.1. River profile section and cross section views are presented in Figures 7.2 and 7.3.

Page 52 of 89



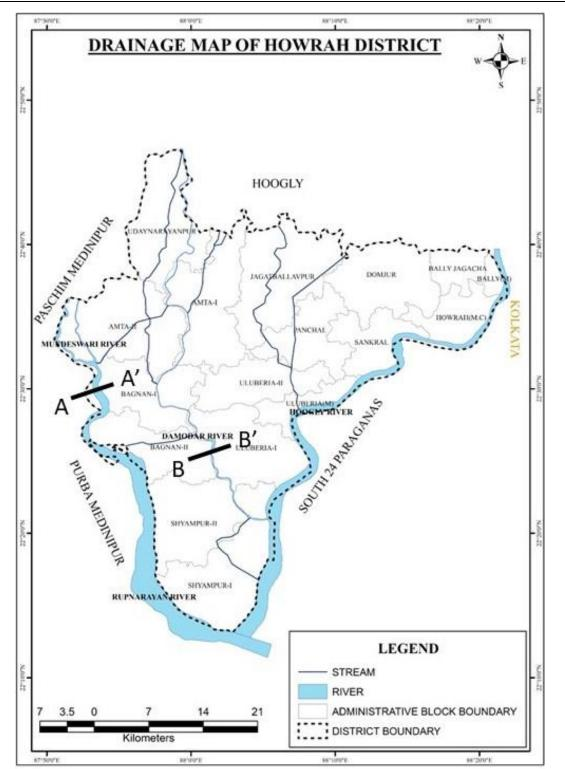


Figure 7.1: Map showing the major rivers along which profile section drawn

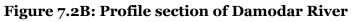
Page 53 of 89





Figure 7.2A: Profile section of Rupnarayan River







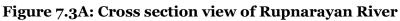




Figure 7.3B: Cross section view of Damodar River

Page 54 of 89



iv) Annual deposition factor

Annual deposition of riverbed materials depends on various factors, such as process of deposition, mode of sediment transport, sediment transport rate, and sediment yield of the river.

1. Process of deposition

Deposition is the processes where material being transported by a river is deposited. Deposition occurs when the forces responsible for sediment transportation are no longer sufficient to overcome the forces of gravity and friction, creating a resistance to motion; this is known as the null-point hypothesis. This can be when a river enters a shallow area or towards its mouth where it meets another body of water.

The principle underlying the null point theory is due to the gravitational force; finer sediments remain in the water column for longer durations allowing transportation outside the surf zone to deposit under calmer conditions. The gravitational effect or settling velocity determines the location of deposition for finer sediments, whereas a grain's internal angle of friction determines the deposition of larger grains on a shore profile.

Deposition of non-cohesive sediments: Large-grain sediments are transported by either bedload or suspended load. In case of bedload, when there is insufficient bed shear stress and fluid turbulence is insufficient to keep the sediment moving, the grains looses horizontal movement and rapidly come to rest. In case of suspended load the grains travel longer distance vertically through the fluid before coming to rest.

Deposition of cohesive sediments: The cohesion of sediment occurs with the small grain sizes associated with silts and clays, or particles smaller than 4Φ or 62.5μ m. If these fine particles remain dispersed in the water column, Stokes law applies to the settling velocity of the individual grains. The face of a clay platelet has a slight negative charge where as the edge has a slight positive charge. When two platelets come into close proximity with each other the face of one particle and the edge of the other are electrostatically attracted, and then have a higher combined mass which leads to quicker deposition through a higher fall velocity.

2. Mode of sediment transport in rivers

Sediment transport in rivers provides a dynamic linkage between flow and channel form. Mainly there are three processes by which sediment load is transported and these are (i) rolling or traction, in which the particle moves along a sedimentary bed but is too heavy to be lifted from it; (ii) saltation; and (iii) suspension, in which particles remain permanently above the bed, sustained there by the turbulent flow of the water.

Another name for sediment transport is sediment load. The total load includes all particles moving as bedload, suspended load, and wash load.

Page 55 of 89



Bed load: Bedload is the portion of sediment transport that rolls, slides or bounces along the bottom of a waterway. This sediment is not truly suspended, as it sustains intermittent contact with the streambed, and the movement is neither uniform nor continuous. Bedload occurs when the force of the water flow is strong enough to overcome the weight and cohesion of the sediment. While the particles are pushed along, they typically do not move as fast as the water around them, as the flow rate is not great enough to fully suspend them. Bedload transport can occur during low flows (smaller particles) or at high flows (for larger particles). Approximately 5-20% of total sediment transport is bedload. In situations where the flow rate is strong enough, some of the smaller bedload particles can be pushed up into the water column and become suspended.

Suspended load: While there is often overlap, the suspended load and suspended sediment are not the same thing. Suspended sediment are any particles found in the water column, whether the water is flowing or not. The suspended load, on the other hand, is the amount of sediment carried downstream within the water column by the water flow. Suspended loads require moving water, as the water flow creates small upward currents (turbulence) that keep the particles above the bed. The size of the particles that can be carried as suspended load is dependent on the flow rate. Larger particles are more likely to fall through the upward currents to the bottom, unless the flow rate increases, increasing the turbulence at the streambed. In addition, suspended sediment will not necessarily remain suspended if the flow rate slows.

Wash load: The wash load is a subset of the suspended load. This load is composed of the finest suspended sediment (typically less than 0.00195 mm in diameter). The wash load is differentiated from the suspended load because it will not settle to the bottom of a waterway during a low or no flow period. Instead, these particles remain in permanent suspension as they are small enough to bounce off water molecules and stay afloat. However, during flow periods, the wash load and suspended load are indistinguishable.

3. Sediment Transport Rate

The rate at which sediment is moved past a cross section of the flow is called either the sediment transport rate or the sediment discharge. It is related to the sediment load, but it's different, just because different fractions of the sediment load are transported at different rates. It can be measured in mass per unit time, or in weight per unit time, or in volume per unit time. The sediment transport rate is commonly denoted by Qs.

4. Estimation of Sedimentation

There are two approaches to obtaining values describing sediment loads in streams. One is based on direct measurement of the quantities of interest, and the other on relations developed between hydraulic parameters and sediment transport potential.

The total bed material load is equal to the sum of the bedload and the bed material part of the suspended load; in terms of volume transport per unit width, qt = qb + qs. Here wash load,

Page 56 of 89



i.e. that part of the suspended load that is too fine to be contained in measurable quantities in the river bed, is excluded from qs.

There are number of equations to compute the total sediment load. Most of these equations have some theoretical and empirical bases.

In 1973, Ackers and White developed a general theory for sediment transport which was calibrated against the flume-transport data then available. Their functions have been widely accepted as one of the best available procedures for estimating the total bed load over the full width of the flow section.

Dendy Bolton formula is often used to calculate the sedimentation yield. But use of these equations to predict sediment yield for a specific location would be unwise because of the wide variability caused by local factors not considered in the equations development. However, they may provide a quick, rough approximation of mean sediment yields on a regional basis. Computed sediment yields normally would be low for highly erosive areas and high for well stabilized drainage basins with high plant density because the equations are derived from average values. The equations express the general relationships between sediment yield, runoff, and drainage area.

5. Sediment Yield

The water that reaches a stream and its tributaries carries sediment eroded from the entire area drained by it. The total amount of erosional debris exported from such a drainage basin is its sediment load or sediment discharge and the sediment yield is the sediment discharge divided by the total drainage area of the river upstream of the cross section at which the sediment discharge is measured or estimated. Sediment yield is generally expressed as a volume or weight per unit area of drainage basin—e.g., as tons per square kilometre. Further, sediment yield is usually measured during a period of years, and the results are thus expressed as an annual average.

v) Replenishment Study (As per EMGSM guidelines, 2020):

Replenishment study for a river solely depends on estimation of sediment load for any river system and the estimation is a time consuming and should be done over a period. The process in general is very slow and hardly measurable on season-to-season basis except otherwise the effect of flood is induced which is again a cyclic phenomenon. Usually, replenishment or sediment deposition quantities can be estimated in the following ways as given below:

> A. Replenishment study based on satellite imagery involves demarcation of sand bars potential for riverbed mining. Both pre and post monsoon images need to be analysed to established potential sand bars. Volume estimation of sand is done by multiplying Depth and Area of the sand bar. The sand bars are interpreted with the help of satellite imagery. Ground truthing has been done for 100% of the total identified sand bars. During ground truthing, width and



length of each segment were physically measured. It has also been observed that in few cases, sand bars have attained more than 3 meters height from the average top level of the river beds. Considerations of sand resources have been restricted within 3 meters from the average top surface of the river bed.

- B. Direct field measurement of the existing leases involving estimation of the volume difference of sand during pre- and post-monsoon period. With systematic data acquisition, a model has developed for calculation of sediment yield and annual replenishment with variable components.
- C. The replenishment estimation based on a theoretical empirical formula with the estimation of bed-load transport comprising of analytical models to calculate the replenishment estimation.

A. Replenishment estimation based on satellite imagery study

Sedimentation in any river is dependent on sediment yield which depends on soil erosion in river's catchment area. Catchment yield is computed using Strange's Monsoon runoff tables for runoff coefficient against rainfall return period. Peak flood discharge is calculated by using Dickens, Jarvis and Rational formula at 25, 50 and 100 years return period. The estimation of bed load transport is done using Ackers and White Equation.

Methodology Adopted: To delineate replenishment percentage in the river bed of the district, below mentioned steps have been followed.

• Field data collation:

Field data collations were done during June 2020 for pre monsoon period and during December 2020 for post monsoon period. In both the cases, relative elevation levels were captured through GPS/DGPS/ Electronic Total Station. Thickness of the sand bars was measured through sectional profiles. In few instances, sieve analysis of the sands was carried out to assess their particle size distribution.

• Selection of Study profiles:

Study profiles are selected based on the occurrence of the sand bars in the channel profiles. Aerial extents of each of the profiles are mapped from satellite imagery.

• Data Compilation:

Following data were compiled for generation of the annual replenishment report:

- > Elevation levels of the different sand ghats and sand bars as measured at site.
- > Extent of the sand bars are measured from the pre monsoon satellite imagery.
- Sand production data of the district.
- Assessment of sediment load in the river:



Assessment of sediment load in a river is subjective to study of the whole catchment area, weathering index of the various rock types which acts as a source of sediments in the specific river bed, rainfall data over a period not less than 20 years, and finally the detail monitoring of the river bed upliftment with time axis. Again, the sediment load estimation is not a dependent variable of the district boundary, but it largely depends upon the aerial extent of the catchment areas, which crosses the district and state boundaries.

• Estimation of annual sand deposition:

The river system of the district does not deposit good quality sand. Rivers of the district mostly carrying silty sand. Major sand producing river of Howrah district is Rupnarayan.

While calculation of the areas of sand bar, a classification system has been adopted with three categories of land identified within the channel areas which is as follows:

- a. The untapped sand bars.
- b. The sand bars worked in the pre-monsoon period.
- c. Main channel course within the channel.

A summary of sediment load comparison between pre- and post-monsoon periods for different rivers Howrah district is given in Table 7.4 and details of each sand bars along with their sand resources in pre monsoon and post monsoon period are provided in Annexure-2. Maps showing distribution of sand bars on rivers of the Howrah district during pre- and post-monsoon periods are depicted in Plate-2A and 2B respectively.

Table 7.4: Sediment Load comparison between Pre- and Post-monsoon periods for
different rivers

River Name	Pre- Monsoon no of ghats	Post- Monsoon no of ghats	Pre-Monsoon Sediment Load (Mcum)	Post Monsoon Sediment Load (Mcum)	Difference (Mcum)	Difference (%)
Rupnarayan	8	9	5.70	5.99	0.29	5
Total	8	9	5.70	5.99	0.29	5

Thus, in Howrah district, about 0.29 million cum of sand has been found as an incremental volume increase when compared between pre- and post-monsoon sand reserve data. Percentage difference is about 105% which is replenishment and aggradation rate for the year.

Long-term satellite imagery study has also been carried out for sand producing rivers of Howrah district to analyse the changes in river course. A representative map, showing long-term erosion-accretion areas on both the banks of Rupnarayan River, Howrah has been prepared and furnished in Plate No. 5. Map shows changes in river channel through erosion and accretion of river bank and in the process the river shows narrowing of width of the river course by almost 600m from 2001 to 2021 and widening of almost 500m in downstream side.

Page 59 of 89



B. Replenishment estimation based on field investigation

The study carried out on existing mining leases to assess the annual replenishment rate. The study involves of measurement of the depth and area of the mining leases through DGPS/Total station just before the closure of the mines in pre-monsoon period and the same areas are resurveyed in the post-monsoon period. The differences between the depths of the surveyed areas are accounted for the volumetric measurement of the replenished sand.

In case of Howrah district, there was no existing mining leases present in the district therefore estimation of replenishment rate based on field investigation has not been carried out.

C. Replenishment estimation based on an empirical formula:

The river reaches with sand provide the resource and thus it is necessary to ascertain the rate of replenishment of the mineral. Regular replenishment study needs to be carried out to keep a balance between deposition and extraction.

Sediment load deposition in a river is dependent on catchment area, weathering index of the various rock types of the catchment area, land-use pattern of the area, rainfall data and grain size distribution of the sediments. Again, the sediment load estimation is not a dependent variable of the district boundary, but it largely depends upon the aerial extents of the catchment areas, which crosses the district and state boundaries.

i. Methodology of the study:

The replenishment estimation is based on a theoretical empirical formula with the estimation of bedload transport comprising of analytical models to calculate the replenishment estimation. Sedimentation in riverbed depends on catchment yield, peak flood discharge due to rainfall, bed load transport rates and sediment yield characteristic of the river. Some of the common methods used for replenishment study are explained below.

a. Catchment Yield Calculation:

The total quantity of surface water that can be expected in a given period from a stream at the outlet of its catchment is known as yield of the catchment in that period. The annual yield from a catchment is the end product of various processes such as precipitation, infiltration and evapotranspiration operating on the catchment.

Page 60 of 89



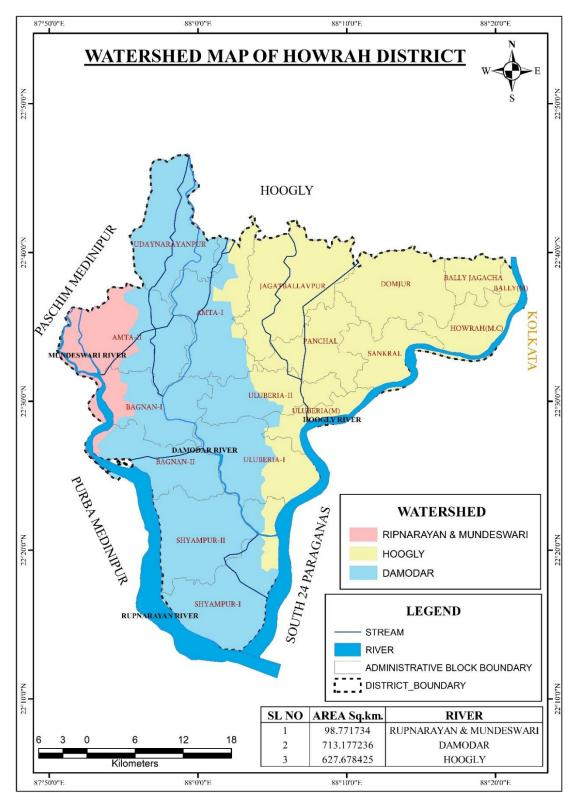


Figure 7.4: Watershed map of Howrah district (Source: World Wild Fund for Nature, September 2020)

Page 61 of 89



Catchment Yield can be estimated using following formula:

Eq.1: Catchment Yield (m³) =Catchment area (m²) \times Runoff coefficient (%) \times Rainfall (m)

The runoff generated from the watershed is analyzed using Strange's Table to get the reliable yield results. Runoff from a catchment is dependent upon annual rainfall as well as catchment characteristics such as soil types and the type of groundcover / land usage. Remote sensing was used for demarcation of catchment area relevant to the drainage system. Runoff coefficient of the catchment has been established based on Strange's Table.

Strange (1892) studied the available rainfall and runoff and obtained yield ratios as functions of indicators representing catchment characleristics (Subramanya, 2008). Catchments are classified as good, average and bad according to the relative magnitudes of yield of sediment. For example, catchment with good forest cover and having soils of high permeability would be classified as bad, while catchment having soils of low permeability and having little or no vegetal cover is termed good. Based on the study Strange established runoff coefficient table as given in Table 7.5.

Total	Runoff coefficient (%)			Total	Runoff coefficient (%)		
monsoon rainfall (mm)	nfall Good Average Bad rainfall		Good catchment	Average catchment	Bad catchment		
25.4	0.1	0.1	0.1	787.4	27.4	20.5	13.7
50.8	0.2	0.2	0.1	812.8	28.5	21.3	14.2
76.2	0.4	0.3	0.2	838.2	29.6	22.2	14.8
101.6	0.7	0.5	0.3	863.6	30.8	23.1	15.4
127	1	0.7	0.5	889	31.9	23.9	15.9
152.4	1.5	1.1	0.7	914.4	33	24.7	16.5
177.8	2.1	1.5	1	939.8	34.1	25.5	17
203.2	2.8	2.1	1.4	965.2	35.3	26.4	17.6
228.6	3.5	2.6	1.7	990.6	36.4	27.3	18.2
254	4.3	3.2	2.1	1016	37.5	28.1	18.7
279.4	5.2	3.9	2.6	1041.4	38.6	28.9	19.3
304.8	6.2	4.6	3.1	1066.8	39.8	29.8	19.9
330.2	7.2	5.4	3.6	1092.2	40.9	30.6	20.4
355.6	8.3	6.2	4.1	1117.6	42	31.5	21
381	9.4	7	4.7	1143	43.1	32.3	21.5
406.4	10.5	7.8	5.2	1168.4	44.3	33.2	22.1
431.8	11.6	8.7	5.8	1193.8	45.4	34	22.7
457.2	12.8	9.6	6.4	1219.2	46.5	34.8	23.2
482.6	13.9	10.4	6.9	1244.6	47.6	35.7	23.8

Table 7.5: Runoff coefficient of the catchment based on Strange's table

Page 62 of 89



Total	Runoff coefficient (%)			Total	Runoff coefficient (%)			
monsoon rainfall (mm)	Good catchment	Average catchment	Bad catchment	monsoon rainfall (mm)	Good catchment	Average catchment	Bad catchment	
508	15	11.3	7.5	1270	48.8	36.6	24.4	
533.4	16.1	12	8	1295.4	49.9	37.4	24.9	
558.8	17.3	12.9	8.6	1320.8	51	38.2	25.5	
584.2	18.4	13.8	9.2	1346.2	52.1	39	26	
609.6	19.5	14.6	9.7	1371.6	53.3	39.9	26.6	
635	20.6	15.4	10.3	1397	54.4	40.8	27.2	
660.4	21.8	16.3	10.9	1422.4	55.5	41.6	27.7	
685.8	22.9	17.1	11.4	1447.8	56.6	42.4	28.3	
711.2	24	18	12	1473.2	57.8	43.3	28.9	
736.6	25.1	18.8	12.5	1498.6	58.9	44.4	29.4	
762	26.3	19.7	13.1	1524	60	45	30	

Rainfalls return period for 25, 50 and 100 years calculated as below:

As per Weibull's Formula (Subramanya, 2008),

Return period/Recurrence interval = (n+1)/m

Where: n number of years on record;

m is the rank of observed occurrences when arranged in descending order.

b. Peak Flood Discharge Calculation:

The term "peak discharge" stands for the highest concentration of runoff from the basin area. The accurate estimation of flood discharge remains one of the major challenges as it depends upon physical characteristic of the catchment area and the flood intensity, duration and distribution pattern. There have been many different approaches for determining the peak runoff from an area. As a result, many different models (equations) for peak discharge estimation have been developed. Formulas used for Peak Discharge calculation areas below:

As per Dicken's formula (Subramanya, 2008),

Eq. 2: Q = CA^{3/4} Where: Q is Maximum flood discharge (m³/sec) in a river A is Area of catchment in Sq. Km C is Constant whose value varies widely between 2.8 to 5.6 for catchments in plains and 14 to 28 for catchments in hills

As per Jarvis formula (Subramanya, 2008),

Eq. 3: $Q = CA^{1/2}$

Where: Q is Maximum flood discharge (m³/sec) in a river A is Area of catchment in Sq. Km

Page 63 of 89



C is Constant whose value varies between 1.77 as minimum and 177 as maximum. Limiting or 100 percent chance floods are given by the value of C of 177

As per Rational formula ((Subramanya, 2008),

Eq. 4: Q = CIA

Where: Q is Maximum flood discharge (m³/sec) in a river A is Area of catchment in Sq. Km C is Runoff coefficient which depends on the characteristics of the

catchment area. It is a ratio of runoff: rainfall

I is Intensity of rainfall (in m/sec)

c. Bed Load Transport Calculation:

The most important problems in river engineering are to predict bed load transport rates in torrential floods flowing from mountainous streams. Three modes of transport namely; rolling, sliding and saltation may occur simultaneously in bed load transport. The different modes of transportation are closely related and it is difficult, if not impossible, to separate them completely. There are number of equations to compute the total sediment load. Most of these equations have some theoretical and empirical bases.

Ackers and White Equation:

Ackers and White (1973) used dimensional analysis based on flow power concept and their proposed formula is as follows.

Eq. 5:
$$C_t = C_s G_s (d_{50}/h) (V/U_*)^{n'} [(Fgr/A_1) - 1]^{m}$$

The dimensionless particle d_{gr} is calculated by:

Eq. 6:
$$d_{gr} = d_{50} (g(G_s-1)/v^2)^{1/3}$$

The particle mobility factor F_{gr} is calculated by:

Eq. 7: $F_{gr}=(U \times n'/(Gs-1)g d_{50})^{1/2} \times (V/(5.66\log(10h/d_{50}))^{1-n'})^{1/2}$

Where,

- A_1 = Critical particle mobility factor
- C_s = Concentration coefficient in the sediment transport function
- C_t = Total sediment concentration
- d_{50} = Median grainsize
- d_{gr} = Dimensionless particle diameter
- F_{gr} = Particle mobility parameter
- g = Acceleration of gravity
- $D_s, S_g =$ Specific gravity
- *h* = Water depth
- *m* = Exponent in the sediment transport function
- n' =Manning roughness coefficient
- U_* = Shear velocity
- *V* = Mean flow velocity
- ν = Kinematic viscosity



Meyer – Peter's equation (Source: Hydrologic Engineering Center):

Meyer-Peter's equation (Ponce, 1989) is based on experimental work carried out at the Federal Institute of Technology, Zurich. Mayer-Peter gave a dimensionless equation based on rational laws. Mayer- Peter equation gave an empirical formula of bed load transport rates in flumes and natural rivers. The simplified Meyer-Peter's equation is given below:

Eq. 8: $g_b = 0.417 [\tau 0 (\eta' / \eta)^{1.5} - \tau c]^{1.5}$

Where,

gb = Rate of bed load transport (by weight) in N per m width of channel per second.

 η' = Manning's coefficient pertaining to grain size on an unrippled bed and Strickler formula i.e. $\eta' = (1/24) \times d1/6$ where d is the median size (d₅₀) of the bed sediment in m.

 η = The actual observed value of the rugosity coefficient on rippled channels. Its value is generally taken as 0.020 for discharges of more than 11cumecs, and 0.0225 for lower discharges.

 τc = Critical shear stress required to move the grain in N/m2 and given by equation τc = 0.687da, where da is mean or average size of the sediment in mm. This arithmetic average size is usually found to vary between d₅₀ and d₆₀.

 τo = Unit tractive force produced by flowing water i.e. γwRS . Truly speaking, its value should be taken as the unit tractive force produced by the flowing water on bed = 0.97 γwRS . R is the hydraulic mean depth of the channel (depth of flow for wider channel) and S is the bed slope.

d. Sediment Yield Estimation:

Sedimentation occurs as the velocity decreases along with its ability to carry sediment. Coarse sediments deposit first, then interfere with the channel conveyance, and may cause additional river meanders and distributaries. The area of the flowing water expands, the depth decreases, the velocity is reduced, and eventually even fine sediments begin to deposit. As a result, deltas may be formed in the upper portion of reservoirs. The deposited material may later be moved to deeper portions of the reservoir by hydraulic processes within the water body.

There are many sediment transport equations which are suitable for use in the prediction of the rate of replenishment of river. Some of the famous sediment transport equations are:

1. Dendy – Bolton Equation

- 2. Yang Equations
- 3. Engelund-Hansen Equation

4. Modified Universal Soil Loss Equation (MUSLE) developed by Williams and Berndt (1977)

Dendy – Bolton Equation:

Dendy – Bolton formula (Dendy and Bolton 1976) is often used to calculate the sedimentation yield because:-

• The formula uses catchment area and mean annual runoff as key determinants.

Page 65 of 89



- It does not differentiate in basin wide smaller streams and their characteristics.
- Dendy and Bolton equation calculates all types of sediment yield i.e. sheet and rill erosion sediments, gully erosion sediments, channel bed and bank erosion sediments and mass movement etc.

Dendy-Bolton determined the combined influence of runoff and drainage area on sediment yield to compute the sediment yield. They developed two equations i.e. for run off less than 2 inch and for run off more than 2 inch, which are given below:

For run off less than 2 inch:

Eq. 9: $(Q < 2in) S = 1289 \times (Q)^{0.46} \times [1.43 - 0.26 \text{ Log } (A)]$

For run off more than 2 inches:

Eq. 10: (Q > 2 in): S= 1958× $(e^{-0.055} \times Q) \times [1.43-0.26 \text{ Log (A)}]$ Where: S = Sediment yield (tons/sq miles/yr)

Q = Mean Annual runoff (inch)

A = Net drainage are in sq mile

Dendy-Bolton formula is often used to calculate the sediment yield. But use of these equations to predict sediment yield for a specific location would be unwise because of the wide variability caused by local factors not considered in the equations development. However, they may provide a quick, rough approximation of mean sediment yields on a regional basis for preliminary watershed planning. Computed sediment yields normally would be low for highly erosive areas and high for well stabilized drainage basins with high vegetation density because the equations are derived from average values. The equations express the general relationships between sediment yield, runoff, and drainage area. Many variables influence sediment yield from a drainage basin. They include climate, drainage area, soils, geology, topography, vegetation and land use. The effect of any of these variables may vary greatly from one geographic location to another, and the relative importance of controlling factors often varies within a given land resource area. Studies revealed that sediment yield per unit area generally decreases; and there is less probability of an intense rainstorm over the entire basin. Both phenomena tend to decrease sediment yield per unit area.

Modified Universal Soil Loss Equation (MUSLE):

Modified universal soil loss equation (MUSLE) for estimation of sediment yield is also widely used. MUSLE is a modification of the Universal Soil Loss Equation (USLE). USLE is an estimate of sheet and rill soil movement down a uniform slope using rainfall energy as the erosive force acting on the soil (Wischmeier and Smith 1978). Depending on soil characteristics (texture, structure, organic matter, and permeability) some soils erode easily while others are inherently more resistant to the erosive action of rainfall.

District Survey Report Howrah District, West Bengal



MUSLE is similar to USLE except for the energy component. USLE depends strictly upon rainfall as the source of erosive energy. MUSLE uses storm-based runoff volumes and runoff peak flows to simulate erosion and sediment yield (Williams 1995). The use of runoff variables rather than rainfall erosivity as the driving force enables MUSLE to estimate sediment yields for individual storm events. The generalized formula of MUSLE is as below:

Eq. 11: Y=11.8× (Q × qP).56 × K × Ls × C × P

Where,

Y = sediment yield of stream (t/yr/km2), Q = average annual runoff (m3), K = soil erodibility factor, qP = Highest discharge recorded (m3/s), Ls = gradient/slope length, C = cover management factor, P = erosion control practice

ii. Estimation of Replenishment:

Howrah district is mainly drained by the Hooghly River, Damodar River and Rupnarayan River. These rivers and its tributary rivers are forming the main catchment area.

For replenishment study, following assumption/calculation are taken in to consideration:

- Catchment area (Watershed area) against each river has been calculated based on remote sensing data.
- Rainfall runoff coefficient as per Strange's table for the catchment area is consider 38.5%, as the rainfall in the district is 1324mm and the characteristic of the catchment of the district is average in nature.
- Peak flood discharge of the river of the district calculated based on Dicken's formula which is more applicable to north Indian and central Indian catchment. Here Dicken constant C is taken as 12 in present study as per published literature by Saha (2002).
- Bed load transport has not been computed in the regional aspect of the district, as the values are highly dependent on local factors such as particle mobility factor, roughness coefficient, Shear velocity, Mean flow velocity, Kinematic viscosity etc.
- Sedimentation yield calculated as per Dendy and Bolton formula as the equations express the general relationships between sediment yield, runoff, and drainage area.
- Computed sediment yields by Dendy Bolton formula normally would be low for highly erosive areas and high for well stabilized drainage basins with high plant density because the equations are derived from average values.
- Dendy and Boltan formula also says that actual sediment yield from individual drainage basin may vary 10-fold or even 100-fold from computed yields. Since the district river basins comprise sedimentary rocks with good average rainfall therefore the estimated replenishment is considered as 50-fold of computed results sediment yield.

The data estimated for each river in the district are given in Table 7.6.



Estimation parameter	Rupnarayan
Catchment Area (m ²)	98770000
Annual Rainfall (m) (in 2020)	1.34
Strange Runoff coefficient (%)	39%
Annual Run-off (m) (in 2020)	0.2948
Catchment Yield (m ³)	50955443
Peak Flood Discharge (m³/sec)	11889128.92
Flow depth d (m)	1
Channel width b (m)	150
Mean velocity v (m/s)	0.01
Channel slope S $_{o}$ (m/m)	0.001
Sediment Yield (Tons/year)	3940.75
Estimated Annual Replenishment (in million m3)	0.07380

Sedimentation rate of a river is dependent on the annual rainfall of the district. Sedimentation rate for the period 2016-2020 of each river is presented in Table 7.7 and Figure 7.5.

Year	Rupnarayan	Annual Rainfall
2017	38.96	1335
2018	90.02	948.2
2019	60.86	1128.8
2020	39.9	1324
2021	27.91	1489.3

Page 68 of 89



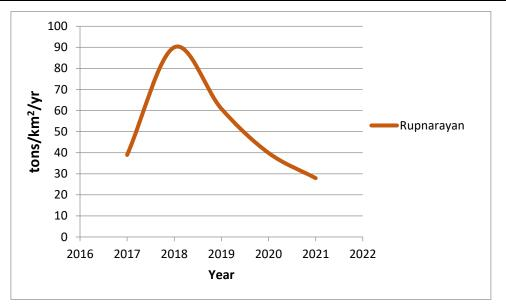


Figure 7.5: Graphical representation of year-wise sedimentation rate

The estimation of sedimentation rate based on empirical formula need critical analysis of different factors related to the LULC property of the catchment area, slope geometry, sediment erosion factor of catchment litho-type. This will help to assess replenishment rate more precisely.

vi) Total potential of minor mineral in the river bed

The major sand producing rivers of the Howrah district is Rupnarayan River. The total mineable potential sand resources are 1.75 Mcum.

B. Geological studies

i) Lithology of the catchment area

The district is largely alluvial plain, formed by the constant shifting of the various rivers of the Ganges Delta. The alluvial formation is found on the top of the surface in different layers and colours. The soil regions in this area are categorized as Ganga flat-lands, Ganges riverine lands and Ganges low lands.

ii) Tectonics and structural behavior of rocks

Howrah District has Thick Gangetic alluvium of quaternary age conceals the sub- surface geology. The physiography of the district is mostly plain. There are pockets of mild slopes here and there. The whole district is bisected by number of rivers and streams.

Page 69 of 89



C. Climate Factorsi) Intensity of rainfall

The average annual rainfall in the district is 1245.06 mm. The variations in the annual rainfall within the district and from year to year are not large. The rainfall during the monsoon season – May to September – constitutes 75 percent of the annual rainfall; July and August are the rainiest months. The district receives a mean annual rainfall varying from 948.20 mm. to 1489.3 mm.

ii) Climate zone

Howrah district belongs to humid tropical monsoon climatic region. According to District Meteorological Department, there is very minor variation of temperature, rainfall and relative humidity in the district.

The climate of this district is characterised by an oppressive hot summer, high humidity nearly all the year round and a well distributed rainfall during the southwest monsoon season. The winter season is from about the middle of November and continues till the end of February. The period from March to May is the summer season. The southwest monsoon season commences by about the beginning of June and lasts till the end of September. October and the first half of November constitute the post-monsoon season.

iii) Temperature variation

Temperature along with other meteorological conditions of the district is more or less uniform. The cold season commences by about the middle of November when the temperature begins to decrease. January is the coldest month with the mean daily maximum and minimum temperature at 28°C and 18°C respectively. By about the end of February the temperature begins to increase and April is s the hottest month, the mean maximum daily temperature is 40°C and the mean minimum daily temperature is 27°C.

Annual Deposition:

Annual deposition of riverbed minerals has been calculated on post-monsoon sand volume. The pre-monsoon sand volume of the river is the depleted resources and is replenished by the monsoon rainfall. For the purpose of estimating mineable mineral potential, the thickness of the sand bar considered extractable based on base flow level is given in Table 7.8.

River Name	Considered Mining Thickness (m)
Rupnarayan	3



Based on geomorphology, geology, climate and mineable thickness of sand bar the annual deposition of riverbed minerals has been estimated. Sand bar area recommended for mineral concession in the table is calculated as per the Enforcement and Monitoring Guidelines for Sand Mining (EMGSM) 2020. As per guidelines, mining depth restricted to 3 meters depth and distance from the bank is ¹/₄th of river width and not less than 7.5 meters. Also, mining is prohibited up to a distance of 1 kilometer (1 km) from major bridges and highways on both sides, or five times (5x) of the span (x) of a bridge/public civil structure (including water intake points) on up-stream side and ten times (10x) the span of such bridge on down-stream side, subjected to a minimum of 250 meters on the upstream side and 500 meters on the downstream side. The annual minable mineral potential is given in Table 7.9.

Table 7.9: Annual mineable mineral potential

Sl. No.	River or Stream	Portion of the river stream recommended for mineral concession	Length of area recommended for mineral concession (in meter)	Average width of area recommended for mineral concession (in meters)	Area recommended for mineral concession (in Sqm)	Mineable mineral potential (in Mcum) (60% of total mineral potential
1	Rupnarayan	7%	5665.494	157.808	971926.187	1.75

III. Riverbed Mineral Potential Process of disposition etc:

Good quantities of silty sands are found to occur in part of rivers. Smaller patches are also available locally in the other smaller rivers as well. Table 7.10 summarizes the potential riverbed mineral deposits of the district.

Table 7.10: Resources of Potential Riverbed Mineral

Boulder (Mcum)	Pebbles/Gravel (Mcum)	Sand/White sand (Mcum)	Total Mineable, Mineral Potential (Mcum)	
-	-	1.75	1.75	

Based on satellite imagery study and field investigation, potential zones for riverbed deposits for each river of the district have been identified and the details of the zones are provided in Table 7.11.

		Area within prohibited zone as			
Rivers or Streams	Administrative		Co-ordinates		per rule 3 of
Streams	Block	Zone	Latitude	Longitude	WBMMC Rules, 2016 (in sq.m)
RUPNARAYAN	AMTA-II	RN ZONE 01	22° 35' 3.793" N	87° 51' 20.022" E	662.716129
RIVER	AM1A-11	KN_ZONE_01	22° 35' 4.839" N	87° 51' 12.978" E	002./10129

Table 7.11: Potential Zone of Riverbed Mineral

Page 71 of 89



Rivers or Streams		Location of potential zones				
	Administrative		Co-or	prohibited zone as per rule 3 of		
	Block	Zone	Latitude	Longitude	WBMMC Rules, 2016 (in sq.m)	
	AMTA-II	RN_ZONE_02	22° 33' 2.725" N	87° 51' 5.747" E		
	AM1A-11		22° 32' 54.397" N	87° 51' 7.211" E	0	
	AMTA-II	RN_ZONE_03	22° 32' 0.095" N	87° 51' 55.240" E	(=0.000000	
	AMIA-II		22° 32' 0.446" N	87° 52' 5.754" E	658.200933	
	BAGNAN-I	DN ZONE of	22° 29' 57.974" N	87° 53' 29.394" E	208016.0588	
	DAGNAN-I	RN_ZONE_04	22° 28' 25.401" N	87° 53' 58.191" E	208010.0588	
	BAGNAN-II		22° 28' 25.593" N	87° 54' 0.834" E		
	DAGNAIN-II	RN_ZONE_05	22° 27' 47.389" N	87° 53' 1.435" E	0	

NO MINING ZONE:

As per the Enforcement and Monitoring Guidelines for Sand Mining (EMGSM) 2020 the restricted zone for mining is a distance from the bank is ¼th of river width and not be less than 7.5 meters. Also, there is a no mining zone up to a distance of 1 kilometer (1 km) from major bridges and highways on both sides, or five times (5x) of the span (x) of a bridge/public civil structure (including water intake points) on up-stream side and ten times (10x) the span of such bridge on down-stream side, subjected to a minimum of 250 meters on the upstream side and 500 meters on the downstream side.

No mining zone has been marked for an area up to a width of 100 meters from the active edge of embankments. Also, the concave side of the river is marked as no mining zone, as mining is this area will affect the course of river in future and will erode the river bank. A representative map of no mining zone shown on River Damodar of Howrah district is given in Figure 7.6. Table 7.12 summarized the area of no mining zones demarcated for each river of the district.

RIVER NAME	BLOCK NAME	ZONE	RESTRICTED AREA (SQ MTS)
RUPNARAYAN RIVER	AMTA-II	RN_ZONE_01	662.716129
	AMTA-II	RN_ZONE_02	0
	AMTA-II	RN_ZONE_03	658.200933
	BAGNAN-I	RN_ZONE_04	208016.0588
	BAGNAN-II	RN_ZONE_05	0

Table 7.12: No mining zone in the district



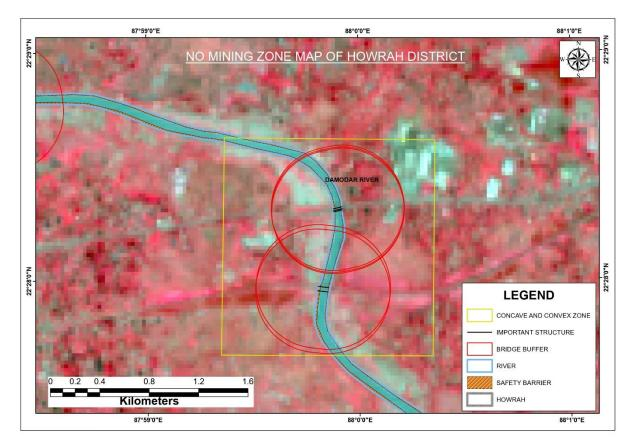


Figure 7.6: A representative map showing no-mining zone demarcated on Damodar River (*Source: ISRO RESOURCE Sat 2 LISS III Sensor, November 2020*)

Page 73 of 89



7.2.2. In-situ Minerals:

I. Mineral Reserve

There are no in-situ mineral resources in the district except silt, silty clay and sand deposits of Hooghly and Damodar flood plains.

II. Mineral Potential

Potential riverbed deposits have been demarcated in this district survey report.

7.3 Mineral development prospect of the district with respect to Minor Mineral

The district does not hold any prospect of major mineral resources. Mining of sand, silt and clay from the river-beds are the important source of revenue generation.

7.4 Exploration requirement of the district

In this district the sand industry might be very much useful. So, the scope of sand exploration in this district is very high and, there is a need for more scientific sand mining procedure.

Page 74 of 89



8 Overview of mining activity in the district

8.1 General overview

In Howrah district mining activity is mainly associated with collection of Clay, silt, sand from river-bed. These materials are primarily utilized for construction purpose.

8.2 List of existing mining leases of the districts

There are no existing sand mining leases present in Nadia district.

8.3 Detail of production of sand and other minerals during last three years

As the district does not hold good potential for sand deposits. That is why the district not having sand mine. Therefore sand production is the district is nil.

Table 8.1: Details of production of sand as per mine plan in Howrah district

Sl. No.	Year	Name of mineral	Total Production (inCft.)	Total Production in cum
1	2016-2017	Sand	NA	
2	2017-2018	Sand	NA	
3	2018-2019	Sand	NA	

Conversion factor: 1cum=35.315 cft

(Source: Directorate of Mines and Minerals, West Bengal)

Page 75 of 89



9 Details of revenue generated from mineral sector during last three years

Revenue generated for last 3 years in Howrah District is furnished in Table 9.1.

Table 9.1: District revenue generation from mineral sector (In cr.)

Year	Royalty (Rupees)	
2016-2017	14,36,15,179	
2017-2018	10,25,62,412	
2018-2019	8,48,85,418	

(Source: Directorate of Mines and Minerals, West Bengal)

Page 76 of 89



10 Transport

Howrah district is well connected through railways. The main railway station in this district is Howrah Railway Terminus commonly known as Howrah Station. It is the oldest and largest railway station of India with more than 20 platforms. This terminal consists 31 stations of Eastern Railways and South Eastern Railways which provides direct rail-link to most important places all over the country.

Howrah district is well connected by river channels. The river Hooghly forming the great communication for commerce, used by boats and small ships, has several important haats or markets on its banks. The network of channels among which the Saraswati, the Kana Damodar, the Damodar and the Rupnarayan, serve as tributaries to the river and the small creeks serve as their sub-tributaries.

Howrah is connected to the other parts of the state as well as country via three national highways. These national Highways run through many villages of the region. According to statistics the Howrah has the total road length of approximately 300 km. This highway connects Howrah to the different important cities. 2 national highways- NH 6 and NH 2 are linked to Vidyasagar Setu through Kona expressway. The starting point of this Grand Trunk Road is at the Acharya Jagadish Chandra Bose, Howrah. This road added up to the road space of Howrah by connecting to Vidyasagar Setu from various locations. The chief one is 8 km long Kona Expressway, built by Kolkata Metropolitan Development Authority serves as a connector of Kolkata to National Highway 2 (NH 2) and therefore is part of Golden project. Kona Expressway also joins with National Highway 6 (NH 6) as well at Nibra town of the Howrah district. This erstwhile State Highway forms National Highway 117 (NH 117) which is 133 km long, along with Diamond Harbour Road (https://www.howrahonline.in/city-guide/highways-in-howrah).

Besides imperial and municipal roads there were six local roads during that time. As per District Statistical Hand Book, Howrah, 2011 in the district, 553 km. of road are maintained by PWD whereas 1,338.2 km. of road are maintained by Zilla Parishad and 3,767.4 km. of road are maintained by Gram Panchayat and Panchayat Samity (census, 2011).

Page 77 of 89



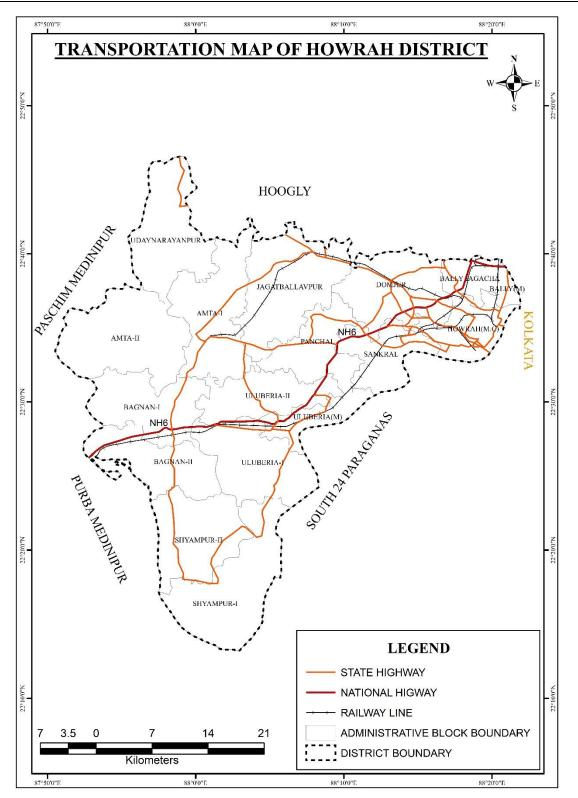


Figure 10.1: Transportation map of Howrah District

(Source: National Informatics Centre)

Page 78 of 89



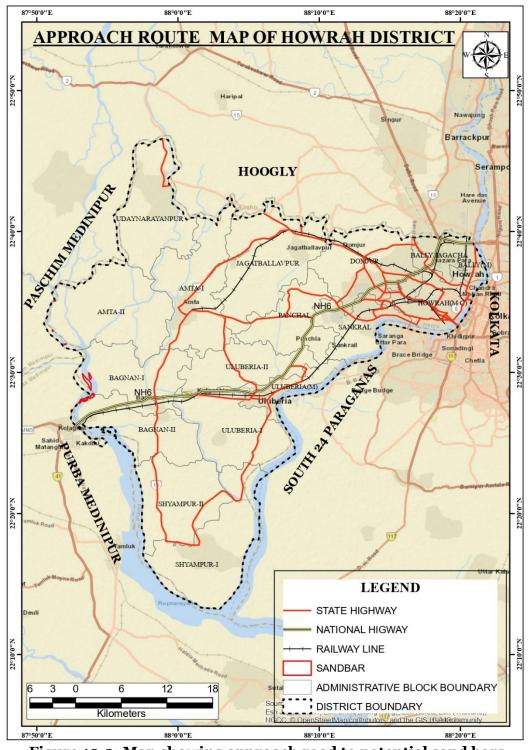


Figure 10.2: Map showing approach road to potential sand bars

(Source: National Informatics Centre)

Page 79 of 89



11 Remedial measure to mitigate the impact of mining

11.1 Environmental Sensitivity

Geo-environmental sensitivity generally hampered due to increases in human population, introduction of new settlements, extension of agricultural lands, roadways etc.

Due to unprecedented growth of population during the last few decades, nature has started reacting sharply to the accumulated human guilt. Soil erosion and its conservation play an important role.

The land use practices play the most important role in determining the stability factors in respect of landslide hazards. Stone quarrying from the slope is another way of human intervention that causes occasional slope failure.

11.2 Sand mining Impact

Another serious environmental problem around the globe in recent years is of sand and gravel mining. Sand mining is a process of extraction of sand from an open pit, river bed, sea beaches, ocean floor, river banks, deltas and island dunes. The extracted sand could be utilized for various types of manufacturing, such as concrete used in the construction of building and other structures. The sand can also be used as an abrasive. The demand for sand will increase with population growth and urbanization. The high demand of sand has led to unsustainable sand mining process resulting in illegal mining.

Although most jurisdictions have legal limit on the location and volume of sand that can be mined, illegal sand extraction is taking place in many parts of the country due to rapid urbanization and industrialization.

Removal or extraction of too much sand from rivers leads to erosion of river banks. Deltas can recede due to sand mining. These destructive effects of sand mining ultimately result in loss of fertile land and property. It also destabilizes the ground and causes failure of engineering structures.

In-stream mining directly alters the channel geometry and bed elevation. Removing sediment from the channel disrupts the pre-existing balance between sediment supply and transporting capacity, typically inducing incision upstream and downstream of the extraction site. The resultant incision alters the frequency of floodplain inundation along the river courses, lowers valley floor water table and frequently leads to destruction of bridges and channelization structures.

Page 80 of 89



11.3 Remedial measure

11.3.1 Sustainable Mining Practices:

- The depth of mining in riverbed shall not exceed 3 meter or base flow level whichever is less, provided that where the Joint Inspection Committee certifies about excessive deposit or over accumulation of mineral in certain reaches requiring channelization, it can go above 3 meters.
- Mining shall be done in layers of 1 meter depth to avoid ponding effect and after first layer is excavated, the process will be repeated for the next layers.
- No stream should be diverted for the purpose of sand mining. No natural water course and/ or water resources are obstructed due to mining operations.
- No blasting shall be resorted to in river mining and without permission at any other place.

11.3.2 Monitoring the Mining of Mineral and its Transportation:

- For each mining lease site, the access should be controlled in a way that vehicles carrying mineral from that area are tracked and accounted for.
- There should be regular monitoring of the mining activities in the State to ensure effective compliance of stipulated EC conditions and of the provisions under the Minor Mineral Concessions Rules framed by the State Government.

11.3.3 Noise Management:

- Noise arising out of mining and processing shall be abated and controlled at source to keep within permissible limit.
- Restricted sand mining operation has to be carried out between 6 am and 7 pm.

11.3.4 Air Pollution and Dust Management:

- The pollution due to transportation load on the environment will be effectively controlled and water sprinkling will also be done regularly.
- Air pollution due to dust, exhaust emission or fumes during mining and processing phase should be controlled and kept in permissible limits specified under environmental laws.
- The mineral transportation shall be carried out through covered trucks only and the vehicles carrying the mineral shall not be overloaded. Wheel washing facility should be installed and used.

11.3.5 Bio-Diversity Protection:

• Restoration of flora affected by mining should be done immediately. Five times the number of trees destroyed by mining to be planted preferably of indigenous species.



Each EC holder shall have to undertake plantation of trees over at least 20% of the total area of lease in the same plot or plots utilised for such working.

- No mining lease shall be granted in the forest area without forest clearance in accordance with the provisions of the Forest Conservation Act, 1980 and the rules made there under.
- Protection of natural home of any wild animal shall have to be ensured.
- No felling of tree near quarry is allowed. For mining lease within 10km of the National Park / Sanctuary or in Eco-Sensitive Zone of the Protected Area, recommendation of Standing Committee of National Board of Wild Life (NBWL) has to be obtained as per the Hon'ble Supreme Court order in I.A. No. 460 of 2004.
- Spring sources should not be affected due to mining activities. Necessary protection measures are to be incorporated.

11.3.6 Management of Instability and Erosion:

- Removal, stacking and utilization of top soil should be ensured during mining. Where top soil cannot be used concurrently, it shall be stored separately for future use keeping in view that the bacterial organism should not die and should be spread nearby area.
- The EC should stipulate conditions for adequate steps to check soil erosion and control debris flow etc. by constructing engineering structures
- Use of oversize material to control erosion and movement of sediments
- No overhangs shall be allowed to be formed due to mining and mining shall not be allowed in area where subsidence of rocks is likely to occur due to steep angle of slope.
- No extraction of stone / boulder / sand in landslide prone areas.
- Controlled clearance of riparian vegetation to be undertaken.

11.3.7 Waste Management:

- Site clearance and tidiness is very much needed to have less visual impact of mining.
- Dumping of waste shall be done in earmarked places as approved in Mining Plan.
- Rubbish burial shall not be done in the rivers.

11.3.8 Pollution Prevention:

- Take all possible precautions for the protection of environment and control of pollution.
- Effluent discharge should be kept to the minimum and it should meet the standards prescribed.



11.3.9 Protection of Infrastructure:

- Mining activities shall not be done for mine lease where mining can cause danger to site of flood protection works, places of cultural, religious, historical, and archeological importance.
- For carrying out mining in proximity to any bridge or embankment, appropriate safety zone should be worked out on case to case basis, taking into account the structural parameters, location aspects and flow rate, and no mining should be carried out in the safety zone so worked out.

Page 83 of 89



12 Suggested reclamation plan for already mined out areas

As per statute all mines/quarries are to be properly reclaimed before final closure of the mine. Reclamation plans should include:

a) A baseline survey of river cross section. The study of cross section is basis for delineating channel form. Cross-sections must be surveyed between two monumented endpoints set on the river banks, and elevations should be referenced based on benchmark set in the area;

b) The proposed mining cross-section data should be plotted over the baseline data to illustrate the vertical extent of the proposed excavation;

c) The cross-section of the replenished bar should be the same as the baseline data. This illustrates that the bar elevation after the bar is replenished will be the same as the bar before extraction;

d) A planimetric map showing the aerial extent of the excavation and extent of the riparian buffers;

e) A planting plan developed by a plant ecologist familiar with the flora of the river for any areas such as roads that need to be restored;

f) Each EC holder shall have to undertake plantation of trees over at least 20% of the total area of the plot or plots of land as subject to such working in accordance with a plan approved by the concerned Divisional Forest Officer holding jurisdiction, provided further the competent authority l.e, The Divisional Forest Officer may fix up norms for plantation of trees in a particular area regarding choice of species, spacing, nos of trees and maintenance etc.

g) A monitoring plan has to establish.

Page 84 of 89



13 Risk assessment and disaster management plan

Risk analysis is the systematic study of risks encountered during various stages of mining operation. Risk analysis seek to identify the risks involved in mining operations, to understand how and when they arise, and estimate the impact (financial or otherwise) of adverse outcomes. The sand mining operation in the district is mainly done manually.

13.1 Identification of risk due to river sand mining

There is no land degradation due to mining activities as mining is done only on river bed dry surface. There will be no OB or waste generation as the sand is exposed in the river bed and is completely saleable. There will be neither any stacking of soil nor creation of OB dumps. The mining activity will be carried out up to a maximum depth of 3m below the surface level. So, there is no chance of slope failure, bench failure in the mines. However, there are some identified risks in the mining activity which are as follows:

- 1. Accident during sand loading and transportation
- 2. Inundation/ Flooding
- 3. Quick Sand Condition

13.2 Mitigation measures

13.2.1 Measures to prevent accidents during loading and transportation:

- During the loading, trucks should be brought to a lower level so that the loading operation suits the ergonomic condition of the workers.
- The workers will be provided with gloves and safety shoes during loading.
- Opening of the side covers of the truck should be done carefully and with warning to prevent injury to the loaders.
- Mining operations will be done during daylight only.
- The truck will be covered with tarpaulin and maintained to prevent any spillage.
- To avoid danger while reversing the trackless vehicles especially at the embankment and tipping points, all areas for reversing of lorries should be made man free as far as possible.
- All transportation within the main working will be carried out directly under the supervision and control of the management.
- Overloading should not be permitted and the maximum permissible speed limit should be ensured.
- There will be regular maintenance of the trucks and the drivers will have valid driving license.



13.2.2 Measures to prevent incidents during Inundation/ Flooding:

To minimize the risk of flooding/ inundation following measures should be under taken:

- Mining will be completely closed during the monsoon months.
- Proper weather information particularly on rain should be kept during the operational period of mines so that precautionary measures will be undertaken.

13.2.3 Measures for mitigation to quick sand condition:

- Quick sand zone and deep water zone will be clearly demarcated and all the mine workers will be made aware of the location.
- Mining will be done strictly as per the approved mining plan.

13.3 Disaster management plan

As the depth of mining will be maximum of 3m below the surface level considering local condition, the risk related to mining activity is much less. The mining operation will be carried out under the supervision of experienced and qualified Mines Manager having Certificate of Competency to manage the mines granted by DGMS. All the provisions of Mines Act 1952, MMR 1961 and Mines Rules 1955 and other laws applicable to mine will strictly be complied. During heavy rainfall and during the monsoon season the mining activities will be closed. Proper coordination with Irrigation Department should be maintained so that at the time of releasing water, if any, from the dam suitable warning/information is given in advance. Special attention and requisite precautions shall be taken while working in areas of geological weakness like existence of slip, fault etc. The mining site will be supplied with first aid facilities and the entire mines worker will have access to that.



14 Conclusions and Recommendations

The District Survey Report has been prepared in conformity with the S O 141 (E), S O 3611 (E) and other sand mining guidelines published by MoEF&CC time to time as well as the requirement specified in WBMMCR, 2016.

Potential areas riverbed deposition has been identified and list is furnished in the report. Estimation of annual sand deposition by replenishment study has also been incorporated in the report.

The district survey report has been prepared by utilizing both primary and secondary data. The primary data generation involved the satellite imagery study, site inspection, survey, ground truthing etc. while secondary data has been acquired through various authenticated sources and satellite imagery studies.

The district is characterized by humid tropical monsoon climate. The average annual rainfall in the district is 1245mm (2017-2021). Average temperature of the district varies from 18°c during January to 40°c during April.

Geologically, the district is occupied by Quaternary sediments of Hugli-Bhagirathi River system. The surficial Quaternary deposits constitute two morpho-stratigraphic / lithostratigraphic units. They are in order of decreasing antiquity Panskura formation of Middle to Late Holocene age (Chinsura formation/Katawa formation) and Present-day Hugli formation (Bhagirathi formation). The Panskura formation occupies almost the entire area of the district and is constituted of fluvial and tidal sediments. The sediments of this formation are characterized by an alternation of oxidized to unoxidized fine to very fine sand, silt with dark grey clay and lies in relatively higher elevation than the Hugli formation. The Hugli formation is characterized by the present-day river flood plain of unoxidized and less compact pale-yellow medium to fine sand and reddish-brown silt in the upper reaches of the rivers and pale to dark grey silt and clay in the lower reaches of the rivers.

The district is largely having flat alluvial plain with a general slope towards South-East direction. It is seen that three tracts are formed in the district. The Eastern tract stretching amongst the Hooghly River and its branch Saraswati River, the central tract traversed by the Damodar River and its branch and the Western tract between the Damodar River and the Rupnarayan River. The average height of the areas for this district above the mean sea level ranges from 5 to 6 meters (Census, 2011).

The district does not hold good potential for riverbed sand deposits. Upside mineral potential of river sand has been calculated as 1.75 Mcum. It requires further systematic and scientific approach to quantify the resource along with their grade assessment.

Page 87 of 89



14.1. Conclusion

- I. The river beds of the district are enriched with sand which is highly potential for mining.
- II. The replenishment study has been carried out during the preparation of this DSR. Both field-based surveys coupled with satellite imagery study and empirical study were carried out to determine the rate of replenishment in each river of the district.
- III. The determined values of various methods as adopted for replenishment study gives a comparable value and in all cases the values are found to be much more as compared to the capping limit (60%) as suggested in the Enforcement & Monitoring Guidelines for Sand Mining (EMGSM) January 2020, Issued by Ministry of Environment, Forest and Climate Change (MoEF&CC) 2020.
- IV. Based on satellite imagery study along with field verification, 0.29 million cum of sand has been found as an incremental volume when compared between pre- and post-monsoon sand reserve data. Percentage difference is about 105% which is replenishment and aggradation rate for the year 2020.
- V. There are no existing mining block present in the district, that is why replenishment study based on field investigation not carried out.
- VI. The total potential river bed deposit for the district comes to about 1.75 Mcum.

14.2. Recommendation:

- 1. The mining lease distribution for the district must be carried out by involving a district level committee constituted with inter-disciplinary members of various departments including irrigation and waterways, DL&LRO, forest, biodiversity, wetland management, SWID or any other relevant department which the district authority may find suitable to include.
- 2. While recommending for Mining Leases, the District Level Committee should ensure the protection of Biodiversity Zones as recorded by relevant Government Agenesis from time to time.
- 3. During finalization of mining leases for the district, strict adherence of Supreme Court orders No 1501 dated 03/06/2022 should be followed.
- 4. Efforts should be given to restrict distribution of mining leases along the confluence zone of the rivers where rich aquatic habitats are reported.
- 5. Since the state of West Bengal has royalty system in volumetric measurement, specific gravity for sand and gravel has not been determined during this study. However, during the finalization of mining lease if it is found necessary such test may be initiated by the state government on case-to-case basis.
- 6. It is recommended to have a periodical review along with primary data collection during pre- and post-monsoon periods to record the seasonal variance of the sedimentation rate on annual basis and update replenishment rate of the district.

Page 88 of 89



References

- Ackers, P., and White, W.R. (1973), Sediment transport: New approach and analysis, ASCE Journal of the Hydraulics Division, Vol. 99, HY11.
- Census (2011), District census handbook Howrah, West Bengal, Census of India 2011, Series 20, Part XII-A.
- CGWB (2017), Dynamic Ground Water Resources of India (As on March 2013), Ministry of Water Resources, Central Ground Water Board, Govt. of India.
- Dendy, F.E., and Bolton, G.C., (1976), Sed<u>iment yield-runoff drainage area relationships in</u> the United States. Journal of Soil and Water Conservation <u>31</u>, <u>264-266</u>.
- GSI (2002), Geology and Mineral Resources of India, GSI Publication.
- Ground Water Year Book Of West Bengal & Andaman & Nicobar Islands, 2020-21, Central Ground Water Board Ministry Of Water Resources Government Of India.
- https://en.wikipedia.org/wiki/Howrah (Access on November 2022)
- http://wbpspm.gov.in/publications/District%20Statistical%20Handbook (Access on November 2022)
- https://imdpune.gov.in/library/public/Climate%20of%20WestBengal.pdf (Access on November 2022)
- Customized Rainfall Information System (CRIS) (imd.gov.in) (Access on November 2022)
- https://www.worldweatheronline.com/Howrah-weather-averages/west-bengal/in.aspx (Access on November 2022)
- http://cgwb.gov.in/documents/Bhujal news 24 1.pdf (Access on November 2022)

https://en.wikipedia.org/wiki/Howrah district#Demographics (Access on November 2022)

- https://pib.gov.in/PressReleasePage.aspx?PRID=1740656 (Access on November 2022)
- http://wiienvis.nic.in/ (Access on November 2022)
- https://esdac.jrc.ec.europa.eu/content/west-bengal-soils-sheet-2 (Access on November 2022)
- Ponce, V. M., (1989), Engineering Hydrology, Principles and Practices, Prentice Hall, 558p.

Subramanya K (2008), Engineering Hydrology. 3rd Edision, Tata McGraw-Hill, New Delhi.

Thapa R., Gupta S.,

- Guin S. and Kaur H. (2017), Assessment of groundwater potential zones using multiinfluencing factor (MIF) and GIS: a case study from Howrah district, West Bengal, Applied Water Science, 7, pp 4117–4131.
- Wischmeier, W.H. and Smith, D.D. (1978) Predicting Rainfall Erosion Losses. A Guide to Conservation Planning. The USDA Agricultural Handbook No. 537, Maryland.

Page 89 of 89



PLATE 1

DRAINAGE MAP OF THE DISTRICT

Page 1 of 17



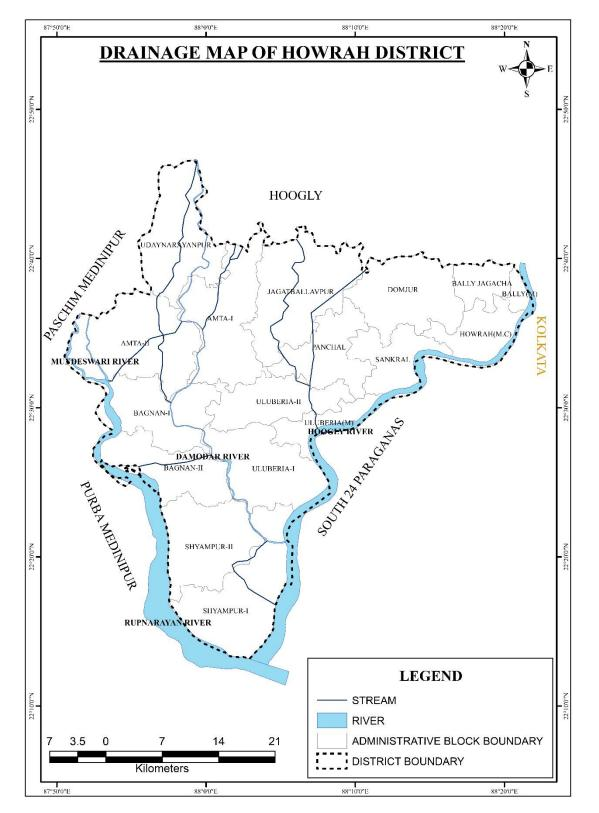


Plate 1A: Drainage Map of the District (Source: National Informatics Centre -NIC Website, September 2020)

Page 2 of 17



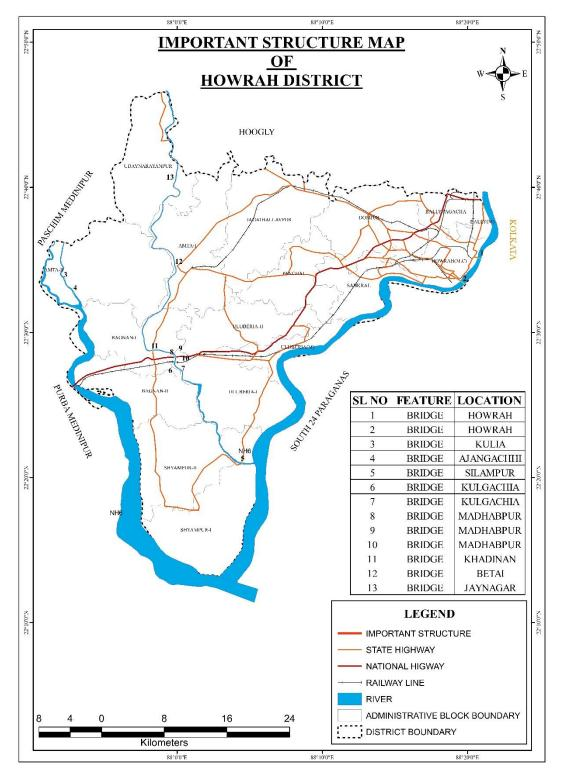


Plate No 1B: Location Map of dams, barrages, bridge showing on drainage system of the district (Source: National Informatics Centre -NIC Website, September 2020)



PLATE 2A

DISTRIBUTION MAP OF SAND BARS ON RIVERS DURING PRE-MONSOON PERIOD OF HOWRAH DISTRICT

Page 4 of 17



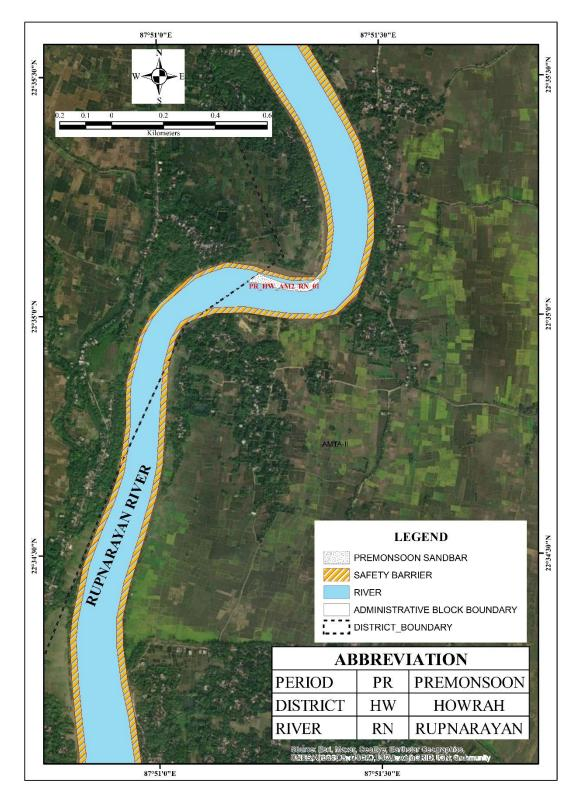


Plate 2A1: Distribution Map of Sand Bars on Rivers During Pre-Monsoon Period of Howrah District (Source: ISRO RESOURCE Sat 2 LISS III Sensor, March 2020)

Page 5 of 17



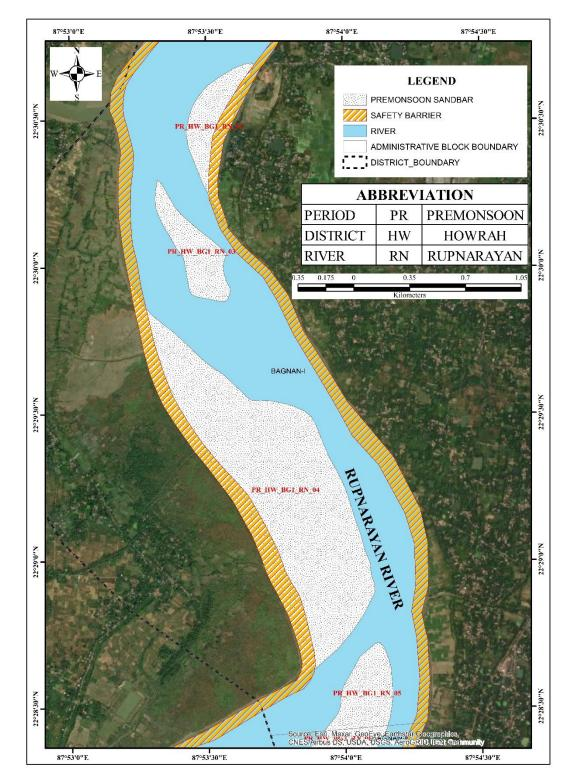


Plate 2A2: Distribution Map of Sand Bars on Rivers During Pre-Monsoon Period of Howrah District (Source: ISRO RESOURCE Sat 2 LISS III Sensor, March 2020)



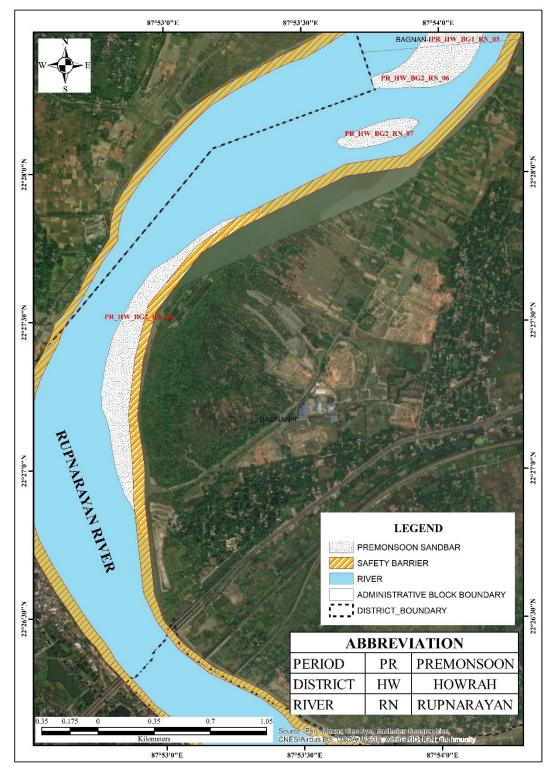


Plate 2A3: Distribution Map of Sand Bars on Rivers During Pre-Monsoon Period of Howrah District (Source: ISRO RESOURCE Sat 2 LISS III Sensor, March 2020)



ANNEXURE 2B

DISTRIBUTION MAP OF SAND BARS ON RIVERS DURING POST-MONSOON PERIOD OF HOWRAH DISTRICT



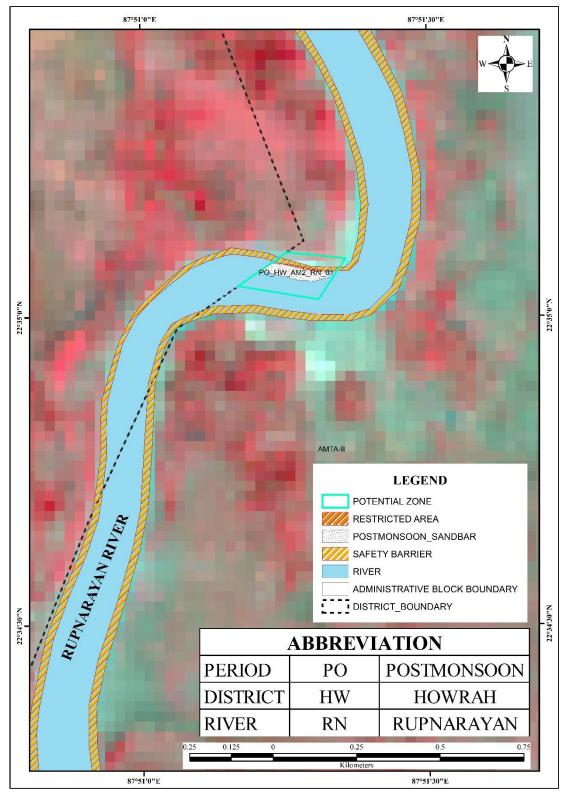


Plate 2B1: Distribution Map of Sand Bars on Rivers During Post-Monsoon Period of Howrah District (Source: ISRO RESOURCE Sat 2 LISS III Sensor, November 2020)

Page 9 of 17



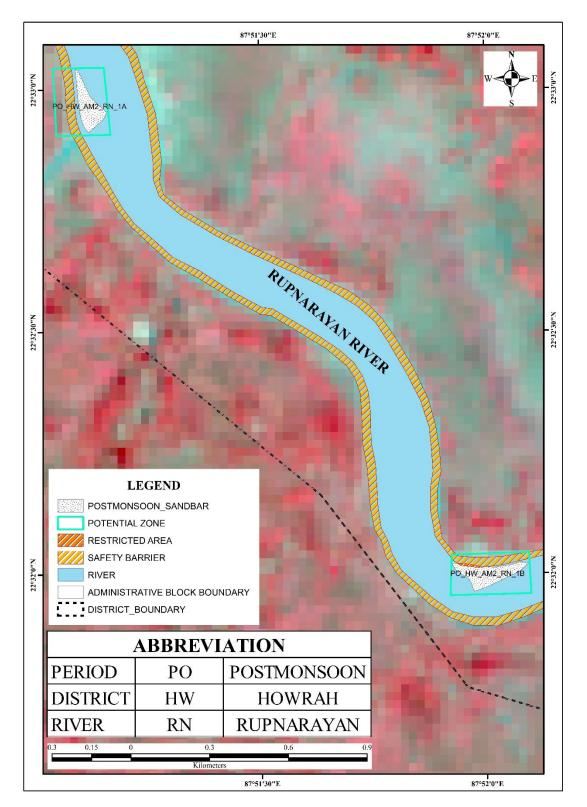


Plate 2B2: Distribution Map of Sand Bars on Rivers During Post-Monsoon Period of Howrah District (Source: ISRO RESOURCE Sat 2 LISS III Sensor, November 2020)

Page 10 of 17



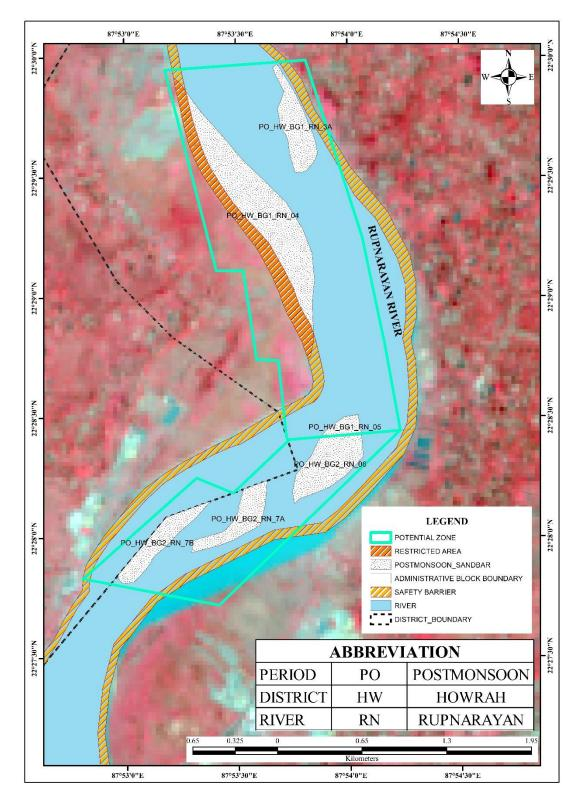


Plate 2B3: Distribution Map of Sand Bars on Rivers During Post-Monsoon Period of Howrah District (Source: ISRO RESOURCE Sat 2 LISS III Sensor, November 2020)

Page 11 of 17



PLATE3

WATERSHED MAP OF HOWRAH DISTRICT

Page 12 of 17



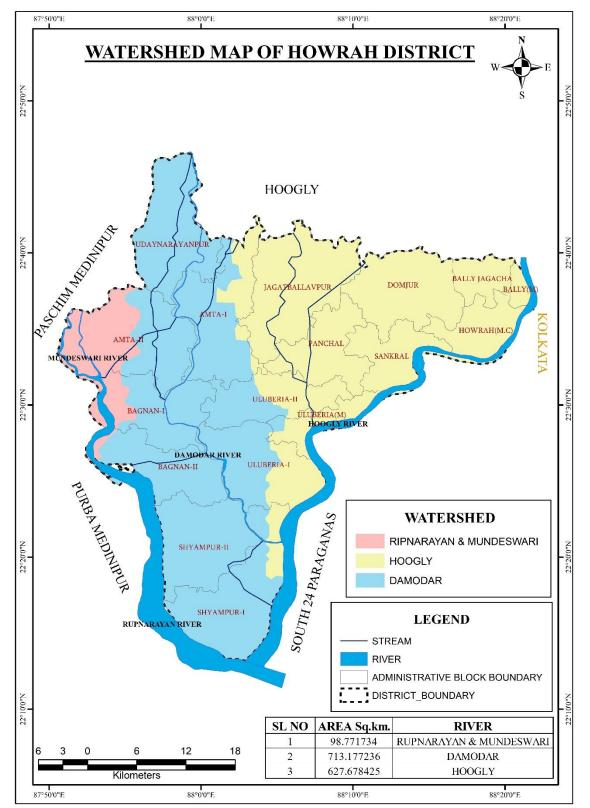


Plate 3A: Watershed map of the district (Source: World Wild Fund for Nature, September 2020)

Page 13 of 17



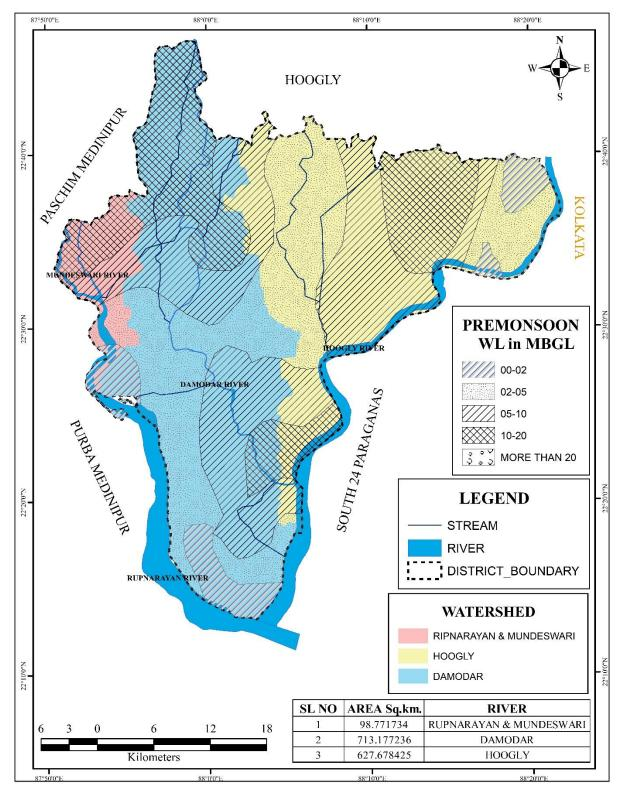


Plate 3B: District Watershed map showing ground water level during Pre-monsoon period (Source: World Wild Fund for Nature, September 2020)

Page 14 of 17



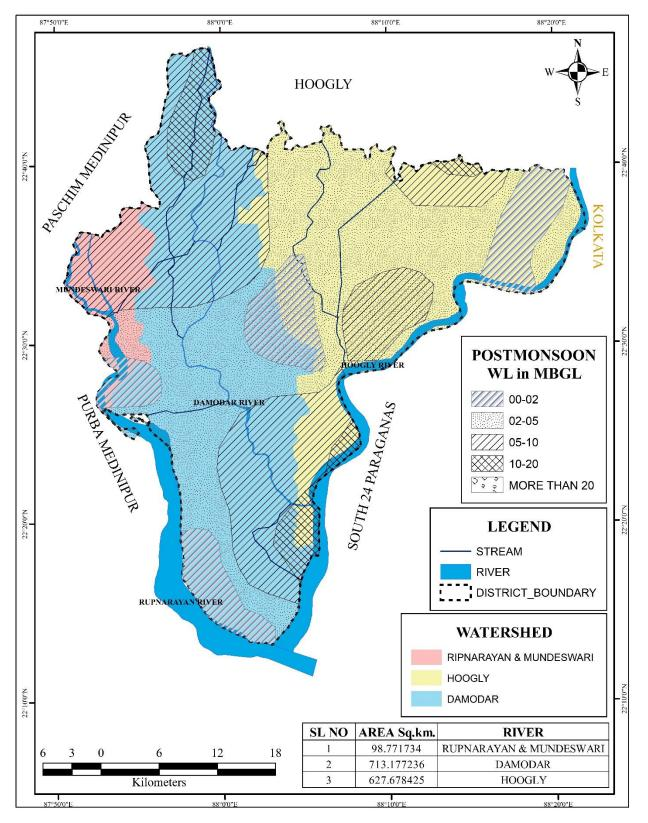


Plate 3C: District Watershed map showing ground water level during Post-monsoon period (Source: World Wild Fund for Nature, September 2020)

Page 15 of 17



PLATE 4

LONG TERM EROSION-ACCRETION MAP

Page 16 of 17



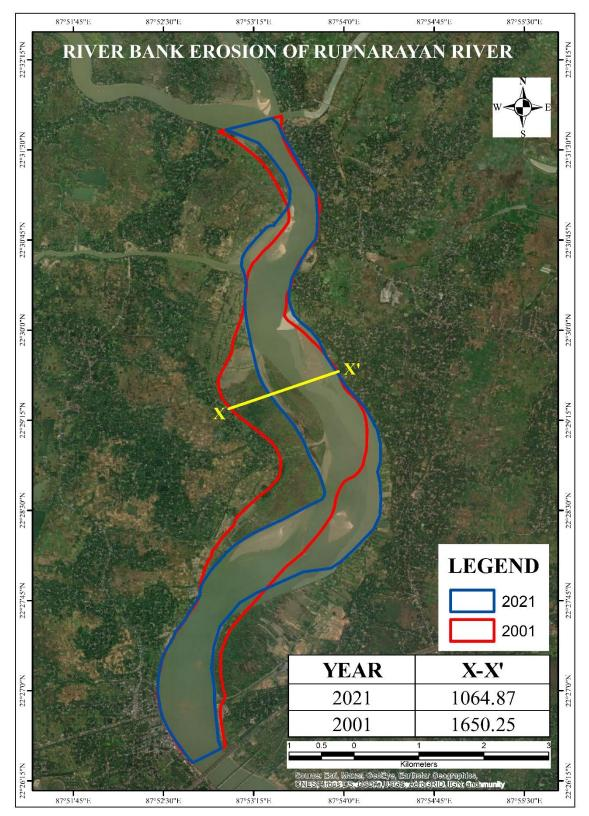


Plate 4: Map showing long-term (10-year or more) erosion-accretion areas on both the banks of Rupnarayan River, Howrah (Source: ISRO RESOURCE Sat 2 LISS III Sensor, November 2022)

Page 17 of 17



Compliance as per Enforcement & Monitoring Guidelines for sand Mining, 2020 (MoEF& CC) for preparation of District Survey Report

Annexure-1

Page 1 of 4



Sl. No.	Particulars	Status
1	District Survey Report for sand mining shall be prepared before the auction/e-auction/grant of the mining lease/Letter of Intent (LoI) by Mining department or department dealing the mining activity in respective states.	Noted.
2	In order to make the inventory of River Bed Material, a detailed survey of the district needs to be carried out, to identify the source of River Bed Material and alternative source of sand (M-Sand). The source will include rivers, de- siltation of reservoir/dams, Patta lands/Khatedari Land, M- sand etc.	Complied with and explained in Chapter 7 pg no 49 to 74.
3	District Survey Report is to be prepared in such a way that it not only identifies the mineral-bearing area but also define the mining and no mining zones considering various environmental and social factors.	Complied with and furnished in pg no 72-73.
4	Identification of the source of Sand & M-Sand. The sources may be from Rivers, Lakes, Ponds, Dams, De-silting locations, Patta land/Khtedari lands. The details in case of Rivers such as [name, length of river, type (Perennial or Non-Perennial), Villages, Tehsil, District], in case of Lakes, Ponds, Dams, De-silting locations [Name, owned/maintained by (State Govt./PSU), area, Villages, Tehsil, District] in case of Patta land/Khtedari lands [Owner Name, Sy No, Area, Agricultural/Non-Agricultural, Villages, Tehsil, District], in case of M-Sand Plant [Owner Name, Sy No, Area, Quantity/Annum, Villages, Tehsil, District], needs to be recorded.	Complied with and given in table 7.4 pg 59.
5	Defining the sources of Sand/M-Sand in the district is the next step for identification of the potential area of deposition/aggradation wherein mining lease could be granted. Detailed survey needs to be carried out for quantification of minerals. The purpose of mining in the river bed is for channelization of rivers so as to avoid the possibility of flooding and to maintain the flow of the rivers. For this, the entire river stretch needs to be surveyed and original ground level (OGL) to be recorded and area of aggradation/deposition needs to be ascertained by comparing the level difference between the outside riverbed OGL and water level. Once the area of aggradation/deposition is identified, then the quantity of River Bed Material available needs to be calculated. The next step is channelization of the river bed and for this central ³ / ₄ th part of the river, width needs to be identified on a map. Out of the ³ / ₄ th part area, where there is a deposition/aggradation of the material needs to be identified. The remaining ¹ / ₄ th area needs to be kept as no mining zone for the protection of banks. The specific gravity of the material also needs to be ascertained by analyzing the sample from a NABL accredited lab. Thus, the quantity of material available in metric ton needs to be calculated for mining and no mining zone.	Complied with and given in table 7.11 pg 71-72.
	Annexure-1	Page 2 of 4



Sl. No.	Particulars	Status
6	The permanent boundary pillars need to be erected after identification of an area of aggradation and deposition outside the bank of the river at a safe location for future surveying. The distance between boundary pillars on each side of the bank shall not be more than 100 meters.	Benchmark Pillars are established in strategic locations while boundary pillars will be fixed while fixation of the mining lease boundary subsequent to district level verification.
7	Identifying the mining and no mining zone shall follow with defining the area of sensitivity by ascertaining the distance of the mining area from the protected area, forest, bridges, important structures, habitation etc. and based on the sensitivity the area needs to be defined in sensitive and non-sensitive area.	Complied with and furnished in pg no 72-73.
8	Demand and supply of the Riverbed Material through market survey needs to be carried out. In addition to this future demand for the next 5 years also needs to be considered.	Complied with and given in pg no 9-10.
9	It is suggested that as far as possible the sensitive areas should be avoided for mining, unless local safety condition arises. Such deviation shall be temporary & shall not be a permanent feature.	Complied with and furnished in pg no 72 to 73.
10	Sand and gravel could be extracted from the downstream of the sand bar at river bends. Retaining the upstream one to two-thirds of the bar and riparian vegetation is accepted as a method to promote channel stability.	Noted. The DSR is composing of all the potential sand zones for defining the resources. In a subsequent phase blocking of potential zones shall be done in due consultation with the district level committee. The areas mentioned in the observation points shall be excluded while blocking of sand mining leases which are part of these potential zones marked in this DSR.
11	The final area selected for the mining should be then divided into mining lease as per the requirement of State Government. It is suggested the mining lease area should be so selected as to cover the entire deposition area. Dividing a large area of deposition/aggradation into smaller mining leases should be avoided as it leads to loss of mineral and indirectly promote illegal mining.	Shall be Complied with.
12	Cluster situation shall be examined. A cluster is formed when one mining lease of homogenous mineral is within 500 meters of the other mining lease. In order to reduce the cluster formation mining lease size should be defined in such a way that distance between any two clusters preferably should not be less than 2.5 Km. Mining lease should be defined in such a way that the total area of the mining leases in a cluster should not be more than 10 Ha.	Noted. Due care will be taken while distribution of mining leases either to prevent cluster situation or keeping the prescribed distance in-between two mining clusters.
13	The number of a contiguous cluster needs to be ascertained. Contiguous cluster is formed when one cluster is at a distance of 2.5 Km from the other cluster.	Noted and shall be complied with.

Page 3 of 4



Sl. No.	Particulars	Status
14	The mining outside the riverbed on Patta land/Khatedari land be granted when there is possibility of replenishment of material. In case, there is no replenishment then mining lease shall only be granted when there is no riverbed mining possibility within 5 KM of the Patta land/Khatedari land. For government projects, mining could be allowed on Patta land/Khatedari land but the mining should only be done by the Government agency and material should not be used for sale in the open market. Cluster situation as mentioned in para k above is also applicable for the mining in Patta land/Khatedari land.	Noted.
15	The State Government should define the transportation route from the mining lease considering the maximum production from the mines as at this stage the size of mining leases, their location, the quantity of mineral that can be mined safely etc. is available with the State Government. It is suggested that the transportation route should be selected in such a way that the movement of trucks/tippers/tractors from the villages having habitation should be avoided. The transportation route so selected should be verified by the State Government for its carrying capacity.	Noted and final transport route will be submitted during preparation of mine plan.
16	Potential site for mining having its impact on the forest, protected area, habitation, bridges etc, shall be avoided. For this, a sub-divisional committee may be formed which after the site visit shall decide its suitability for mining.	Shall be Complied with.
17	Public consultation-The Comments of the various stakeholders may be sought on the list of mining lease to be auctioned. The State Government shall give an advertisement in the local and national newspaper for seeking comments of the general public on the list of mining lease included in the DSR. The DSR should be placed in the public domain for at least one month from the date of publication of the advertisement for obtaining comments of the general public. The comments so received shall be placed before the sub-divisional committee for active consideration. The final list of sand mining areas [leases to be granted on riverbed &Patta land/Khatedari land, de- siltation location (ponds/lakes/dams), M-Sand Plants (alternate source of sand)] after the public hearing needs to be defined in the final DSR.	After publication of the West Bengal Sand Mining Policy, 2021, it is now eminent that State owned The West Bengal Mineral Development and Trading Corporation Limited (WBMDTCL) shall be responsible for mining of sand/ gravel/ river bed materials in whole state of West Bengal. However, the existing mining leases which were in effect before hand of this Gazzate notification July 2021 will be in operation till the year 2027-28. In order to have the rational distribution of mining leases as per the prevailing norms and guidelines grant of mining leases in the state of West Bengal shall be carried out in phases till all the blocks are under the ambit of WBMDTCL. This DSR thus consist of the identified potential sand deposite areas within which the existing and future mining leases shall occur. The details of the mining leases as and when granted shall follow the procedure described in EMGSM 2020 and prevailing norms.
18	The LOI should not be granted for mining area falling on both riverbed and outside riverbed. Therefore, in the same lease, both types of area should not be included.	Shall be Complied with.

Page 4 of 4



Estimation of Sand Resources based on sediment load comparison between Pre and Post Monsoon period of Howrah District

Annexure-2

Page 1 of 2



Abbreviation used in the table as below

ABBREVIATION					
PERIOD	PR	PREMONSOON			
PERIOD PO		POSTMONSOON			
DISTRICT	HW	HOWRAH			
RIVER	RN	RUPNARAYAN			
BLOCK	AM2	AMTA-II			
BLOCK	BG1	BAGNAN-I			
BLOCK	BG2	BAGNAN-II			

		onsoon		P	ost mon	soon					
SL No	Sand Bar_Code	RL (m)	Area in sq.m.	Sand Thickne ss in m.	Sand Volume in M.Cum	SL No	Sand Bar_Code	RL (m)	Area in sq.m.	Sand Thick ness in m.	Sand Volu me in M. Cum
	Estimation of Sand Resources in Pre monsoon period & Post monsoon period in sand bar regions of Rurnarayan River										
1	PR_HW_AM2_RN_01	4	7329.3095	2.50	0.02	1	PO_HW_AM2_RN_01	4.5	26612.77965	3.00	0.08
2	PR_HW_BG1_RN_02	3	170498.0143	2.50	0.43	2	PO_HW_AM2_RN_1A	3.5	206173.9659	3.00	0.62
3	PR_HW_BG1_RN_03	3	143533.5622	2.50	0.36	3	PO_HW_AM2_RN_1B	3.5	115179.3589	3.00	0.35
4	PR_HW_BG1_RN_04	3	1281957.020 9	2.50	3.20	4	PO_HW_BG1_RN_3A	3.5	125666.4229	3.00	0.38
5	PR_HW_BG1_RN_05	3	143273.1919	2.50	0.36	5	PO_HW_BG1_RN_04	3.5	621316.2971	3.00	1.86
6	PR_HW_BG2_RN_06	3	114824.4507	2.50	0.29	6	PO_HW_BG1_RN_05	3.5	531810.7429	3.00	1.60
7	PR_HW_BG2_RN_07	3	52360.7632	2.50	0.13	7	PO_HW_BG2_RN_06	3.5	162307.5589	3.00	0.49
8	PR_HW_BG2_RN_08	3	367686.5928	2.50	0.92	8	PO_HW_BG2_RN_7A	3.5	103591.5743	3.00	0.31
						9	PO_HW_BG2_RN_7B	3.5	104951.6541	3.00	0.31

Annexure-2

Page 2 of 2



Annexure 3 Boundary Coordinates of Potential Blocks of Howrah District

Annexure-3

Page 1 of 5



Abbreviation used in the table as below

ABBREVIATION					
PERIOD	PR	PREMONSOON			
PERIOD	PO	POSTMONSOON			
DISTRICT	HW	HOWRAH			
RIVER	RN	RUPNARAYAN			
BLOCK	AM2	AMTA-II			
BLOCK	BG1	BAGNAN-I			
BLOCK	BG2	BAGNAN-II			

SAND BAR CODE	POINT NO	LATITUDE	LONGITUDE
	1	22° 35' 5.214" N	87° 51' 13.565" E
	2	22° 35' 5.106" N	87° 51' 14.736" E
	3	22° 35' 4.362" N	87° 51' 18.170" E
	4	22° 35' 4.389" N	87° 51' 19.163" E
HW_AM2_RN_01	5	22° 35' 4.175" N	87° 51' 19.583" E
	6	22° 35' 3.827" N	87° 51' 19.658" E
	7	22° 35' 3.444" N	87° 51' 18.168" E
	8	22° 35' 3.494" N	87° 51' 16.547" E
	9	22° 35' 4.530" N	87° 51' 12.494" E
	1	22° 32' 54.695" N	87° 51' 7.225" E
	2	22° 32' 55.107" N	87° 51' 6.835" E
	3	22° 32' 56.001" N	87° 51' 6.380" E
	4	22° 32' 56.992" N	87° 51' 6.091" E
	5	22° 32' 58.270" N	87° 51' 5.868" E
HW_AM2_RN_1A	6	22° 33' 2.535" N	87° 51' 5.476" E
	7	22° 33' 2.413" N	87° 51' 5.865" E
	8	22° 33' 0.542" N	87° 51' 6.777" E
	9	22° 32' 59.185" N	87° 51' 7.438" E
	10	22° 32' 57.227" N	87° 51' 9.668" E
	11	22° 32' 56.363" N	87° 51' 9.214" E
	1	22° 32' 1.197" N	87° 52' 5.558" E
	2	22° 32' 0.228" N	87° 52' 4.483" E
	3	22° 31' 59.480" N	87° 52' 2.785" E
	4	22° 31' 58.228" N	87° 51' 59.970" E
HW_AM2_RN_1B	5	22° 31' 57.719" N	87° 51' 58.370" E
	6	22° 31' 57.912" N	87° 51' 58.186" E
	7	22° 31' 58.537" N	87° 51' 57.991" E
	8	22° 31' 58.895" N	87° 51' 57.825" E
	9	22° 31' 59.291" N	87° 51' 57.515" E
Annexure-3	k		Page 2 of



SAND BAR CODE	POINT NO	LATITUDE	LONGITUDE
	10	22° 31' 59.626" N	87° 51' 57.035" E
	11	22° 32' 0.000" N	87° 51' 56.284" E
	12	22° 32' 0.382" N	87° 51' 55.830" E
	13	22° 32' 0.935" N	87° 51' 55.395" E
	14	22° 32' 1.163" N	87° 51' 55.476" E
	15	22° 32' 1.182" N	87° 51' 56.089" E
	16	22° 32' 0.917" N	87° 51' 56.512" E
	17	22° 32' 0.737" N	87° 51' 59.867" E
	18	22° 32' 0.680" N	87° 52' 1.155" E
	19	22° 32' 1.328" N	87° 52' 4.439" E
	1	22° 29' 31.321" N	87° 53' 48.637" E
	2	22° 29' 31.008" N	87° 53' 46.621" E
	3	22° 29' 31.195" N	87° 53' 45.828" E
	4	22° 29' 35.621" N	87° 53' 44.412" E
	5	22° 29' 39.238" N	87° 53' 44.012" E
	6	22° 29' 40.960" N	87° 53' 43.090" E
	7	22° 29' 43.067" N	87° 53' 41.920" E
	8	22° 29' 47.053" N	87° 53' 41.236" E
	9	22° 29' 51.361" N	87° 53' 42.983" E
	10	22° 29' 57.320" N	87° 53' 39.953" E
	11	22° 29' 58.223" N	87° 53' 41.167" E
	12	22° 29' 50.976" N	87° 53' 45.977" E
	13	22° 29' 47.425" N	87° 53' 47.765" E
	14	22° 29' 40.753" N	87° 53' 50.676" E
	15	22° 29' 37.817" N	87° 53' 51.616" E
	16	22° 29' 35.755" N	87° 53' 51.848" E
	17	22° 29' 33.672" N	87° 53' 50.883" E
	1	22° 28' 51.125" N	87° 53' 50.452" E
	2	22° 28' 52.922" N	87° 53' 49.856" E
	3	22° 28' 57.929" N	87° 53' 46.787" E
	4	22° 29' 1.723" N	87° 53' 45.376" E
	5	22° 29' 13.332" N	87° 53' 38.831" E
	6	22° 29' 23.884" N	87° 53' 28.945" E
HW_BG1_RN_04	7	22° 29' 31.873" N	87° 53' 23.394" E
	8	22° 29' 38.170" N	87° 53' 20.471" E
	9	22° 29' 51.496" N	87° 53' 16.621" E
	10	22° 29' 46.804" N	87° 53' 20.252" E
	11	22° 29' 34.361" N	87° 53' 31.712" E
	12	22° 29' 23.620" N	87° 53' 43.439" E

Page 3 of 5



SAND BAR CODE	POINT NO	LATITUDE	LONGITUDE
	13	22° 29' 17.081" N	87° 53' 47.757" E
	14	22° 29' 11.156" N	87° 53' 50.209" E
	15	22° 29' 4.317" N	87° 53' 50.864" E
	16	22° 28' 58.613" N	87° 53' 50.242" E
	1	22° 28' 25.770" N	87° 54' 3.279" E
	2	22° 28' 24.983" N	87° 53' 52.421" E
HW_BG1_RN_05	3	22° 28' 27.083" N	87° 53' 54.176" E
	4	22° 28' 29.981" N	87° 53' 58.602" E
	5	22° 28' 30.567" N	87° 54' 2.385" E
	1	22° 28' 24.983" N	87° 53' 52.421" E
	2	22° 28' 25.770" N	87° 54' 3.279" E
	3	22° 28' 20.031" N	87° 54' 3.729" E
	4	22° 28' 15.513" N	87° 53' 59.274" E
	5	22° 28' 12.295" N	87° 53' 54.453" E
HW_BG2_RN_06	6	22° 28' 9.524" N	87° 53' 46.444" E
	7	22° 28' 8.349" N	87° 53' 45.106" E
	8	22° 28' 11.364" N	87° 53' 44.642" E
	9	22° 28' 15.509" N	87° 53' 45.525" E
	10	22° 28' 20.442" N	87° 53' 49.826" E
	11	22° 28' 23.945" N	87° 53' 51.581" E
	1	22° 27' 57.984" N	87° 53' 24.918" E
	2	22° 27' 56.271" N	87° 53' 17.511" E
	3	22° 27' 59.213" N	87° 53' 17.855" E
	4	22° 28' 0.330" N	87° 53' 21.763" E
	5	22° 28' 1.454" N	87° 53' 25.952" E
	6	22° 28' 3.722" N	87° 53' 28.464" E
	7	22° 28' 6.533" N	87° 53' 30.088" E
	8	22° 28' 7.307" N	87° 53' 30.072" E
HW_BG2_RN_7A	9	22° 28' 12.011" N	87° 53' 31.549" E
	10	22° 28' 14.085" N	87° 53' 37.797" E
	11	22° 28' 14.025" N	87° 53' 37.781" E
	12	22° 28' 8.347" N	87° 53' 37.382" E
	13	22° 28' 2.966" N	87° 53' 35.963" E
	14	22° 28' 1.331" N	87° 53' 32.760" E
	15	22° 28' 1.206" N	87° 53' 32.248" E
	16	22° 27' 59.340" N	87° 53' 28.828" E
	1	22° 27' 48.888" N	87° 53' 1.942" E
HW_BG2_RN_7B	2	22° 27' 48.654" N	87° 52' 58.870" E
	3	22° 27' 49.587" N	87° 52' 57.897" E

Page 4 of 5



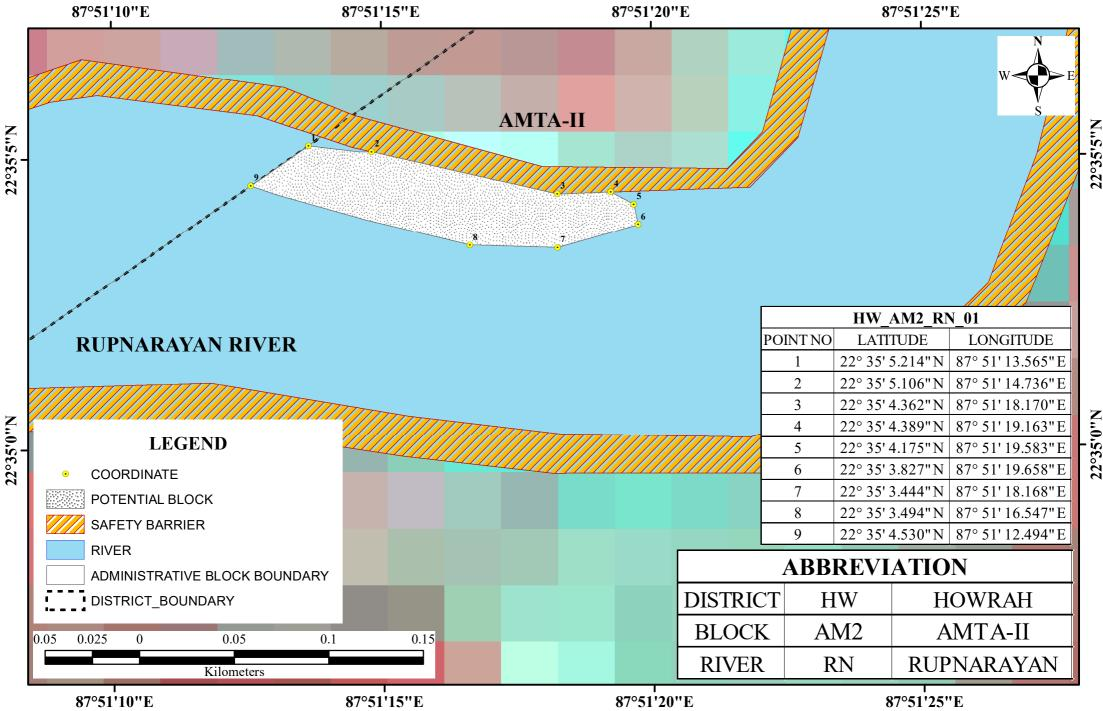
SAND BAR CODE	POINT NO	LATITUDE	LONGITUDE
	4	22° 27' 50.621" N	87° 52' 57.605" E
	5	22° 28' 5.092" N	87° 53' 10.705" E
	6	22° 28' 9.044" N	87° 53' 22.612" E
	7	22° 28' 4.991" N	87° 53' 18.705" E
	8	22° 28' 1.200" N	87° 53' 14.024" E
	9	22° 27' 58.102" N	87° 53' 10.919" E
	10	22° 27' 55.419" N	87° 53' 7.458" E
	11	22° 27' 52.301" N	87° 53' 5.345" E

Page 5 of 5

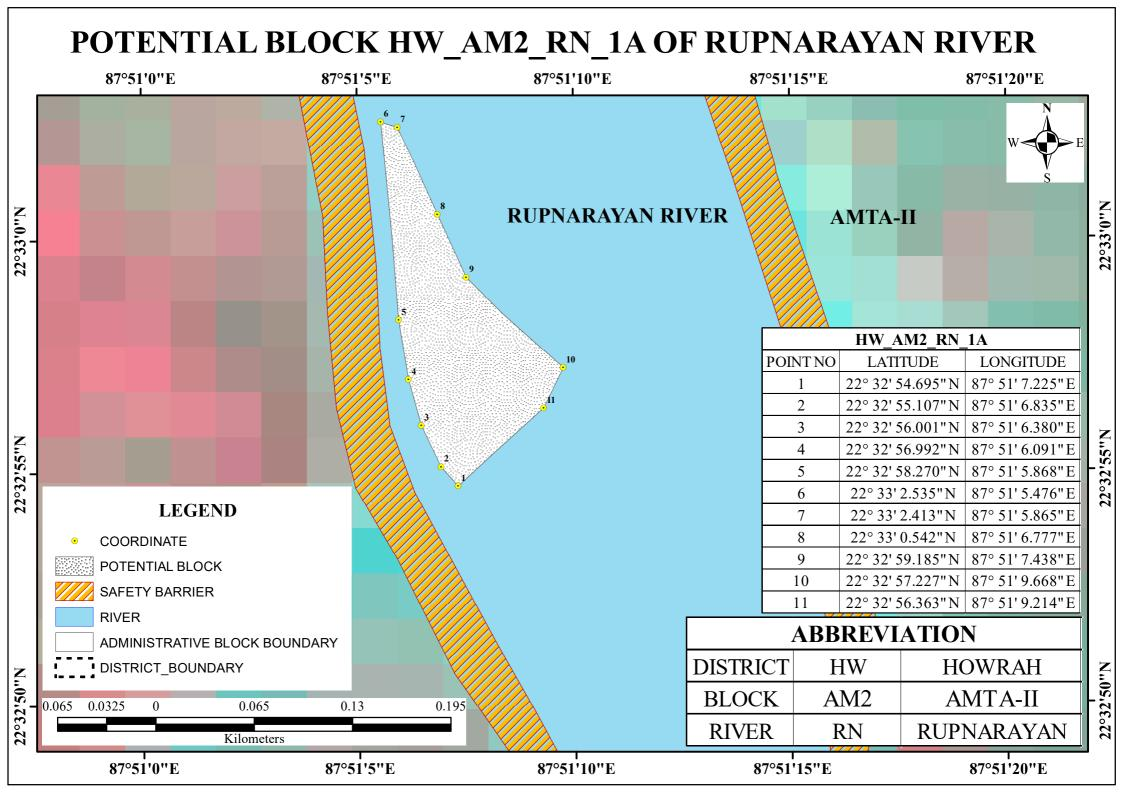


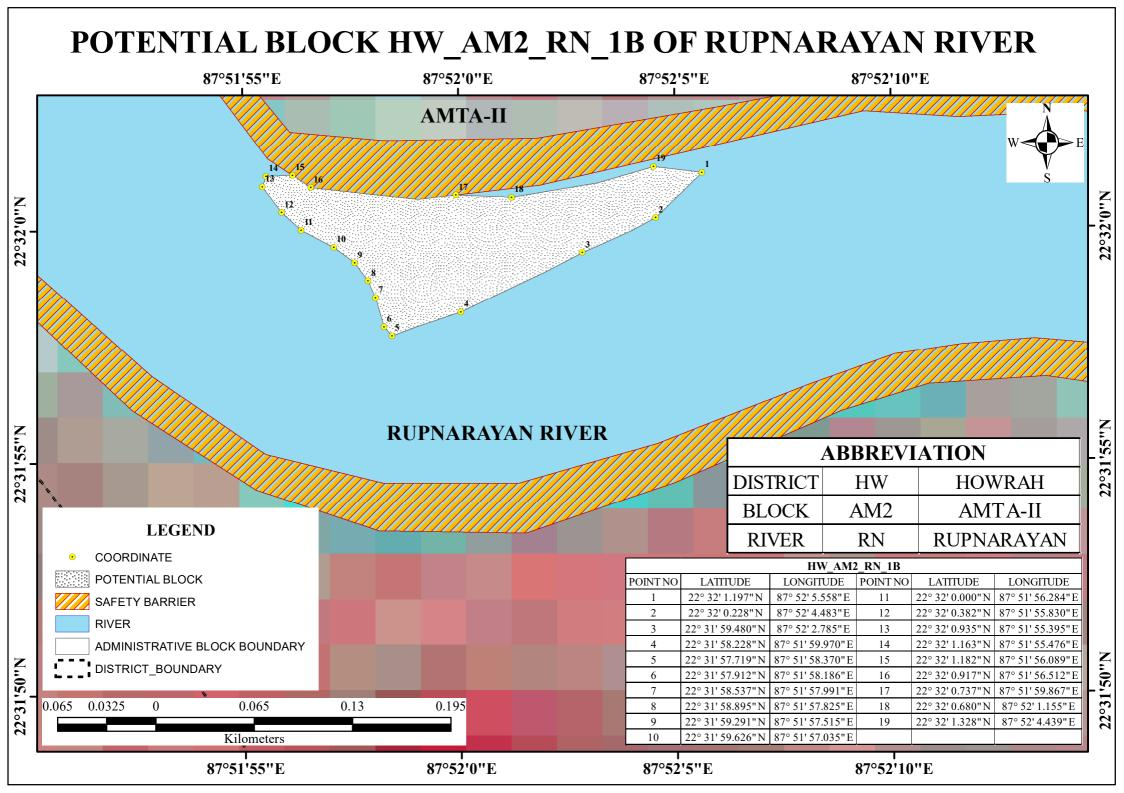
Annexure 4 Map showing of Potential Blocks of Howrah District

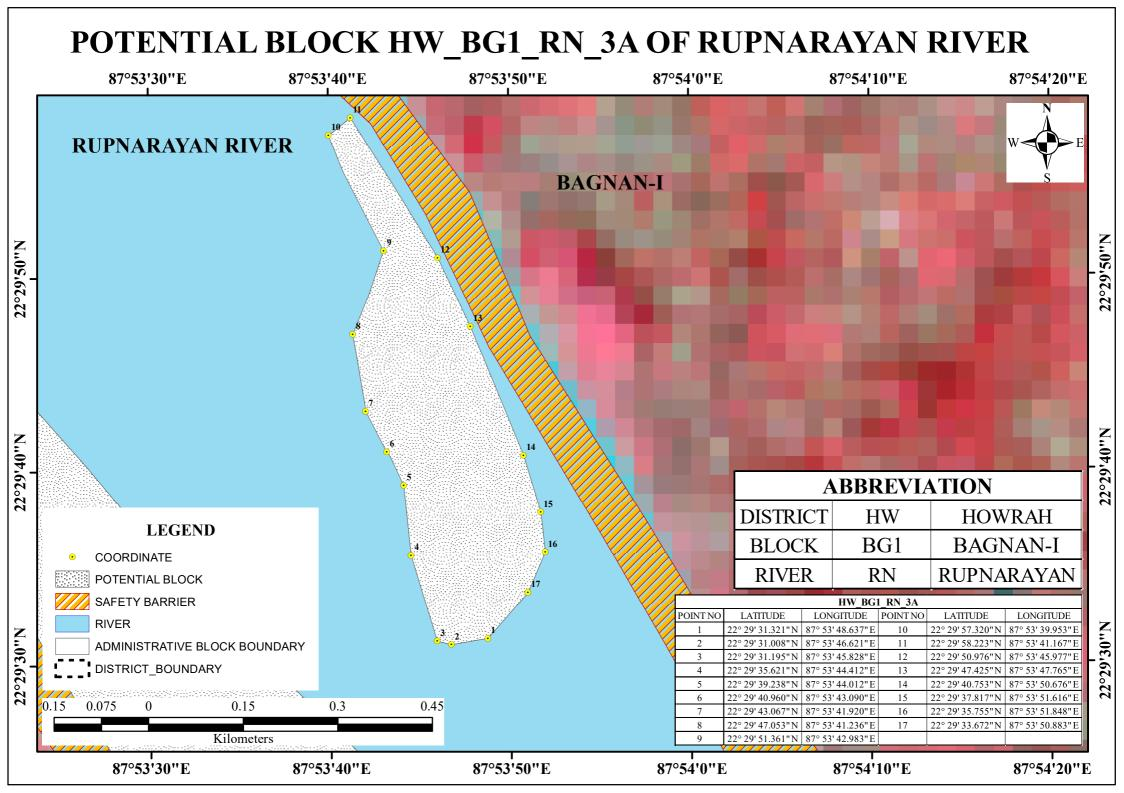


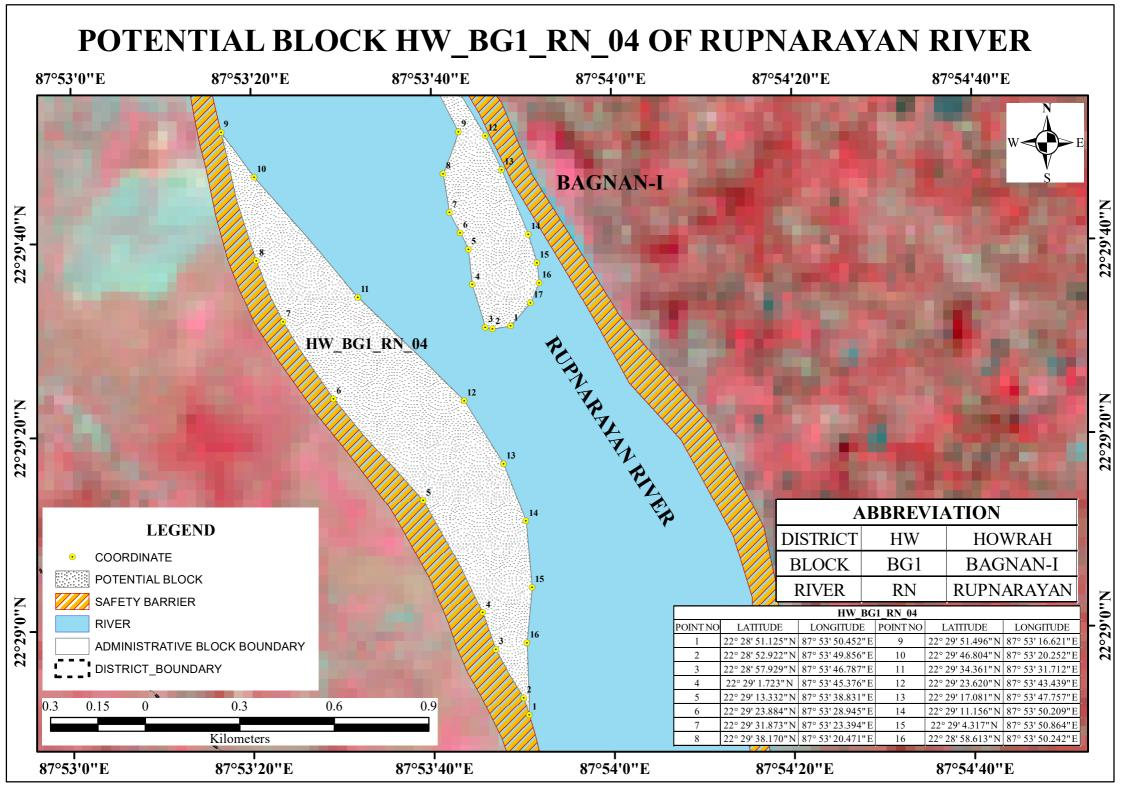


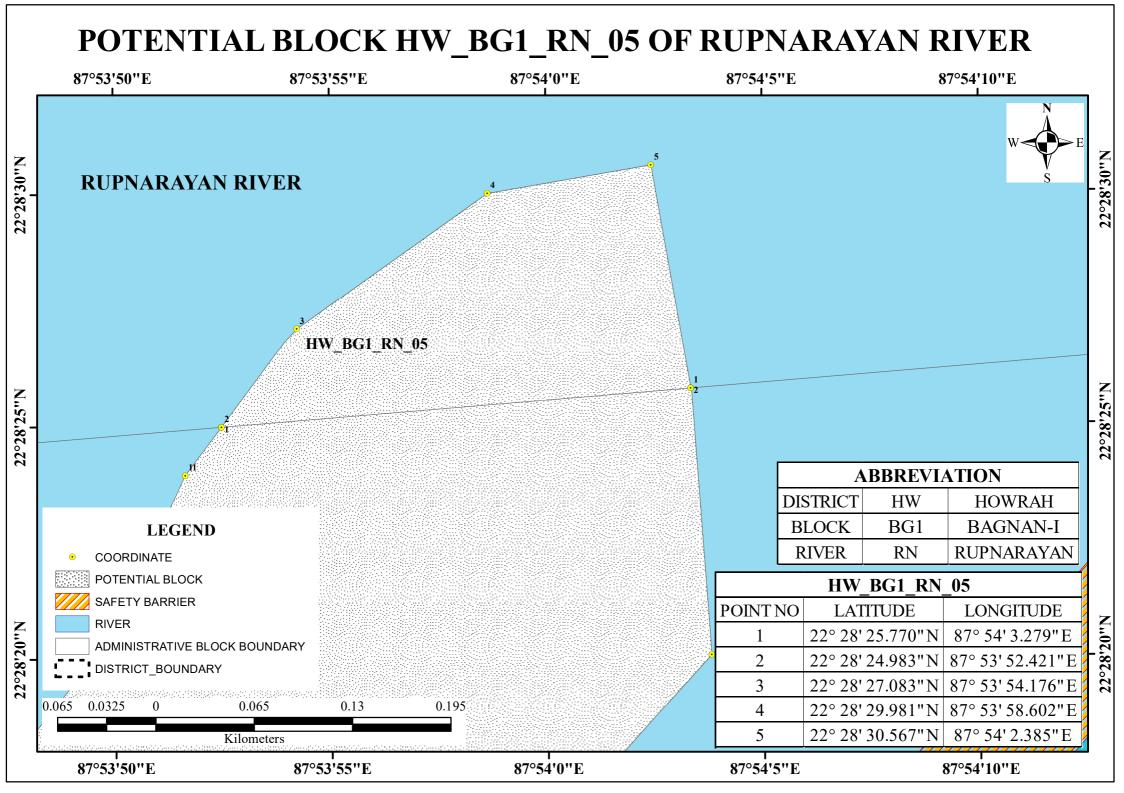
22°35'0"N



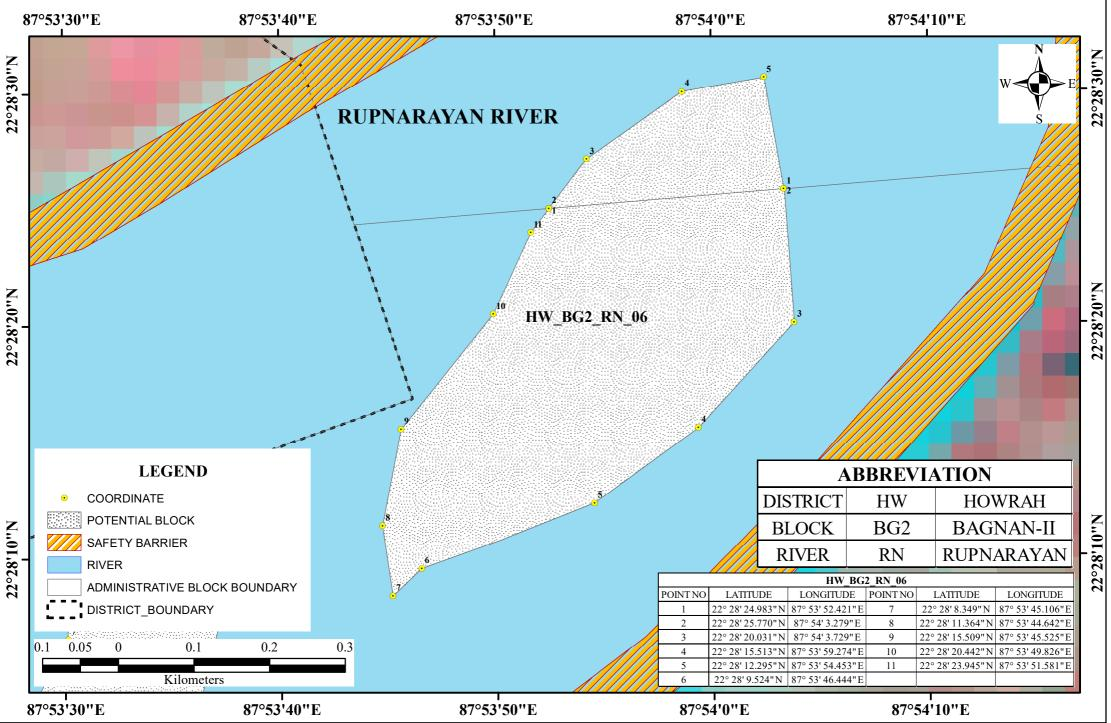




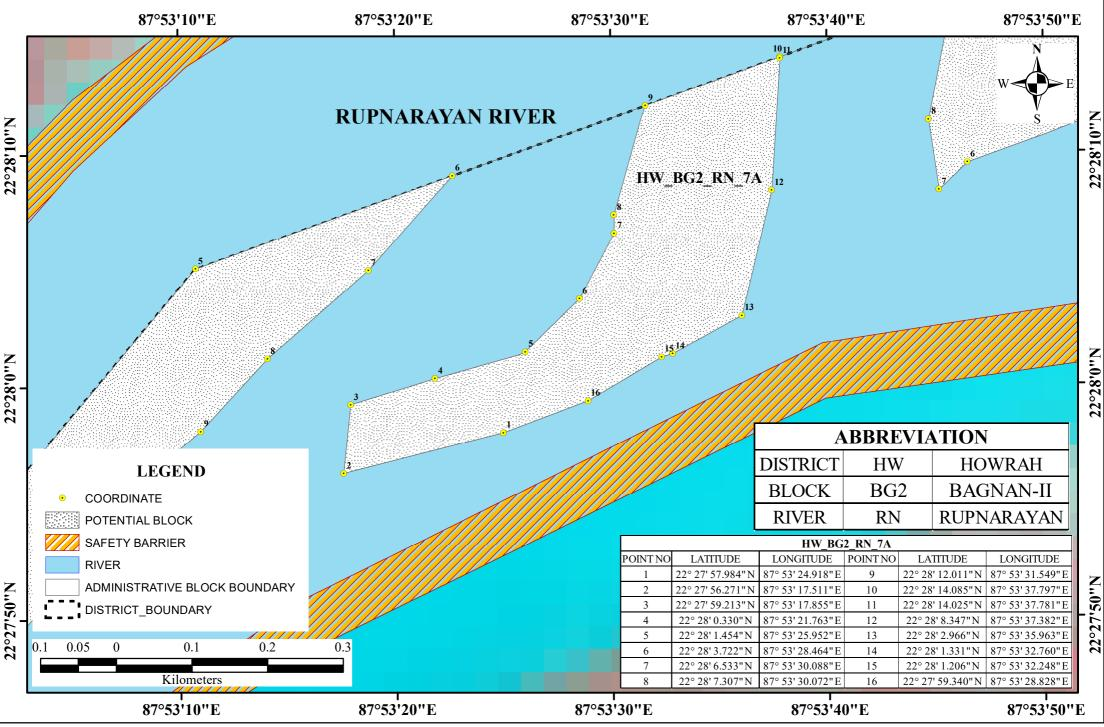




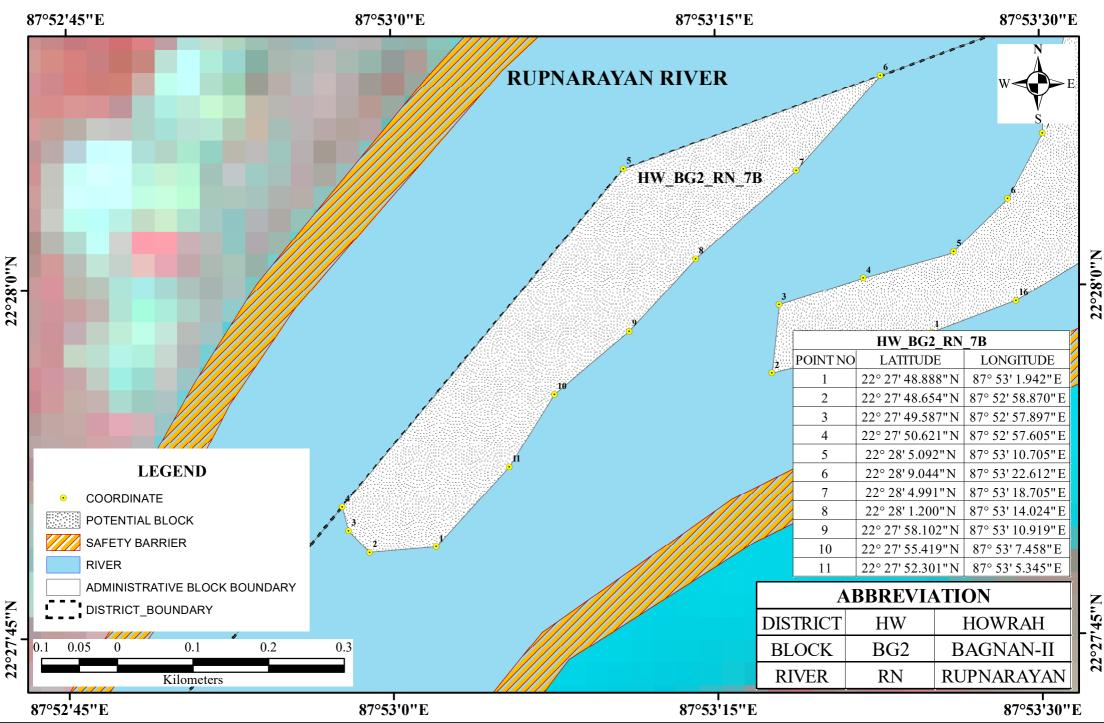
POTENTIAL BLOCK HW_BG2_RN_06 OF RUPNARAYAN RIVER



POTENTIAL BLOCK HW_BG2_RN_7A OF RUPNARAYAN RIVER



POTENTIAL BLOCK HW_BG2_RN_7B OF RUPNARAYAN RIVER





Annexure 5 SEIAA 88th Meeting (21st February, 2023) Minutes of Meeting

--***--State Environment Impact Assessment Authority West Bengal Minutes of SEIAA Meeting --***--

Subject: **88th meeting of SEIAA**

Venue:- Conference Room of Environment Department, Prani Sampad Bhavan, 5th Floor, LB – Block, Sector – III, Salt Lake, Kolkata – 700106

From :- **21 February 2023**

To :- 21 February 2023

(1) Proposed construction of a Residential complex with all modern amenities at Premises No. 1, Rustomjee Parsee Road, Ward No. 6, Borough–I, P.S. – Cossipore, Kolkata – 700002, West Bengal by **M/s. Oswal Residential Buildings LLP.**

Proposal No. :- SIA/WB/INFRA2/408662/2022, File No. : EN/T-II-1/078/2022, Type-EC

INTRODUCTION

The proponent made online application vide proposal no. SIA/WB/INFRA2/408662/2022 dated 03 Dec 2022 seeking environment clearance under the provisions of the EIA Notification, 2006 for the above-mentioned project. The proposed project activity is listed at SL. No. 8(a) Building / Construction projects under Category "B2" of EIA Notification 2006.

SEAC recommended the proposed project for Environmental Clearance during its 63rd meeting held on 18.01.2023.

PROJECT DETAILS

The project of M/s Oswal Residential Buildings LLP located in as follows :

S. No.	State	District
(1.)	West Bengal	Kolkata

DELIBERATION IN SEIAA

SEIAA considered the recommendation of SEAC and observed that the project proponent (PP) should submit the following in the PARIVESH Portal:-

- 1. Original land ownership document/s.
- 2. Original land classification document and subsequent changes, if any.
- 3. In case the proposed project area belonged to more than one owner, an amalgamation certificate from KMC.
- 4. NGT order dated 13.02.2015 and its compliance.
- 5. Guidelines framed by the trustees of KOPT as mentioned in the point no. 2(i) in the letter vide no. Admn./6454/Antrix Housing/2 dated 16.08.2016.

RECOMMENDATIONS OF SEIAA

Therefore, the application for EC is deferred for additional information.

CONCLUSION

Deferred (Additional Information).

(2) Proposed project for installation of 2x10 Tonnes Induction Furnaces at JL No. 90, Touzi No. 1, C.S. Plot Nos. 33(P), 34(P), 35(F), 36(F), 37(F), 38(F), 57(P), 61(P), 596(P), 597(P), 698(P), 599(P), 600(P), 602(P), 604(P), 605(P), 606(P), 608(P), 609(P), 36/532, Touzi No. 10, C.S. Plot Nos. 37(P), 38(P), 39(F), 40(F), 41(P), 42(P), 579(P), 589(P), 590(P), 591(F), 592(F), 593(P), 595(P), 597(P), 427(F), Raturia, Angadpur Industrial Area, Dist – Paschim Bardhaman, Durgapur – 713215, West Bengal by **M/s. C. P. Re-Rollers Limited.**

Proposal No. :- SIA/WB/IND/69795/2019, File No. : EN/T-II-1/021/2019, Type-EC

INTRODUCTION

The proponent made online application vide proposal no. SIA/WB/IND/69795/2019 dated 08 Dec 2021 along with copies of EIA/EMP seeking environment clearance under the provisions of the EIA Notification, 2006 for the above-mentioned project. The proposed project activity is listed at SL. No. 3(a) Metallurgical industries (ferrous & non ferrous) under Category "B1" of EIA Notification 2006.

The project proponent (PP) obtained ToR for the proposed project vide Memo No. 414-2N-26/2019(E) dated 06.05.2019 against proposal no. SIA/WB/IND/30878/2019.

SEAC recommended the proposed project for Environmental Clearance during its 50th meeting held on 31.08.2022 with the additional conditions mentioned in O.M. issued by MoEF&CC vide F No. 22-23/2018.IA.III(Pt.) dated 31.10.2019 as the project is located within the municipal boundaries of Durgapur Municipal Corporation which is declared as Severely Polluted Area.

The proposal was placed before SEIAA in its 79th meeting held on 10.11.2022 and it was observed that some documents required to be uploaded in the PARIVESH Portal. The project proponent uploaded documents on 15.02.2023.

PROJECT DETAILS

The project of M/s C. P. Re-Rollers Limited located in as follows :

S. No.	State	District		
(1.)	West Bengal	Paschim Bardhaman		

DELIBERATION IN SEIAA

SEIAA considered the submission uploaded by the project proponent on 15.02.2023 and observed that based on the order of the Hon'ble NGT, Eastern Bench, Kolkata decided to conduct a site inspection of the industrial unit on 28.02.2023 and a hearing of the PP on 02.03.2023 before passing appropriate orders. It was also observed that the plantation plan approved by the DFO is to be uploaded.

RECOMMENDATIONS OF SEIAA

Therefore, the application for EC is deferred for further consideration.

<u>CONCLUSIO</u>N

Deferred for further consideration.

(3) Proposed Residential, mercantile & MLCP project near Vega Circle Mall, Sevok Road, at Plot no. (LR) - 555, 611, Plot no. (RS) - 82, 82/298, 81/297, Khatian no. (LR) - 545, 2516, Khatian no. (RS) - 282/1, 282/3, 282/5, JL No.- 02, Mouza- Dabgram, Parganas Baikunthapur, P.S.- Bhaktinagar, District- Jalpaiguri, under Siliguri Municipal Corporation, West Bengal by **M/s. Shree Vinayak Constructions.**

Proposal No. :- SIA/WB/MIS/257178/2022, File No. : EN/T-II-1/008/2022, Type-EC

INTRODUCTION

The proponent made online application vide proposal no. **SIA/WB/MIS/257178/2022** dated **17 Feb 2022** seeking environment clearance under the provisions of the EIA Notification, 2006 for the above-mentioned project. The proposed project activity is listed at SL. No. **8(a) Building and Construction** projects under Category "**B2**" of EIA Notification 2006.

The SEAC in its 55th meeting held on 09.11.2022 recommended that based on the letter vide No. 2945/WL/2W-682(Part-III)/2019 dated 28.09.2022 received from Principal Chief Conservator of Forest (Wildlife) and Chief Wildlife Warden wherein it was confirmed that the proposed project site is falling within the eco-sensitive zone of Mahananda Wildlife Sanctuary. Hon'ble Supreme Court of India in its order dated 03.06.2022 in its L.A No.1000 of 2003 in W.P.202 of 1995 ordered that no new structure shall be permitted to come up in ESZ, hence, permission for the above proposal (SIA/WB/MIS/257178/2022) cannot be granted.

The proposal was placed before SEIAA in its 81st meeting held on 06.12.2022 and it was decided to request the PP for a hearing before the final decision on the EC application is taken. Accordingly, the PP is requested to appear before SEIAA for hearing in the 88th meeting on 21.02.2023.

PROJECT DETAILS

The project of M/s. Shree Vinayak Constructions located in as follows :

S. No.	State	District
(1.)	West Bengal	Jalpaiguri

DELIBERATION IN SEIAA

The PP attended the hearing before SEIAA and submitted copies of few documents from the Divisional Forest Officer, Darjeeling Wildlife Division along with enclosures wherein it is mentioned that the project site lies at a distance of about 6.35 km and 6.6 km respectively which is falling out of ESZ declared for Mahananda Wildlife Sancutary. The PP to be intimated to submit NOC / clearance from Chief Wildlife Warden, West Bengal in this regard.

RECOMMENDATIONS OF SEIAA

Therefore, the application for EC is deferred for additional information.

CONCLUSION

Deferred (Additional Information).

(4) Proposed Dhantali Sand Mine on Bura Raidak river in area of 1.21 Ha. (3.00 Acres) at Plot No: 05(RS), JL No.: 28, Mouza – Dhantali, Block – Kumargram, Dist – Alipurduar, West Bengal by Atiar Rahaman.

Proposal No. :- SIA/WB/MIN/412060/2022, File No. : EN/T-II-1/003/2023, Type-EC

INTRODUCTION

The proponent made online application vide proposal no. **SIA/WB/MIN/412060/2022** dated **28 Dec 2022** seeking environment clearance under the provisions of the EIA Notification, 2006 for the above-mentioned project. The proposed project activity is listed at SL. No. **1(a) Mining of minerals** projects under Category "**B2**" of EIA Notification 2006.

SEAC recommended for rejection of the proposed project for Environmental Clearance during its 63rd meeting held on 18.01.2023. Based on the submission and presentation made by the project proponent, the SEAC during its 63rd meeting held on 18.01.2023 observed that the plot area for the proposed project (geo-coordinates) as reported in the approved Mine Plan does not fall within the potential mining zone recorded in the approved District Survey Report (DSR) of Alipurduar district. SEAC further observed that the plot area appears to be near Buxa National Park. The PP has not uploaded valid LoI, cluster certificate from the competent authority, and other relevant documents from the competent authority.

The SEAC, therefore, recommended that the proposed project, in its present form, cannot be considered for further processing of Environmental Clearance.

PROJECT DETAILS

The project of Atiar Rahaman located in as follows :

S. No.	State	District
(1.)	West Bengal	Alipurduar

DELIBERATION IN SEIAA

SEIAA considered the recommendation of SEAC and accepted the same.

RECOMMENDATIONS OF SEIAA

The EC application is rejected.

CONCLUSION

Rejected.

(5) Proposed Chittalghata Sand & stone Mine on Mahananda river in area of 11.24 Acres / 4.55 Ha. at Plot No: 604, 606, 607, 610, 612, 613, 619, 620, 622, 624-627, 630, JL No.: 1, Mouza – Chittalghata, PS – Chopra, Dist – Uttar Dinajpur, West Bengal by **Krishna Agarwal.**

Proposal No. :- SIA/WB/MIN/408730/2022, File No. : EN/T-II-1/002/2023, Type-EC

INTR	ODUCTION								
The	proponent	made	online	application	vide	proposal	no.	SIA/WB/MIN/408730/2022	dated

22 Dec 2022 seeking environment clearance under the provisions of the EIA Notification, 2006 for the above-mentioned project. The proposed project activity is listed at SL. No. **1(a) Mining of minerals** projects under Category "**B2**" of EIA Notification 2006.

SEAC recommended for rejection of the proposed project for Environmental Clearance during its 63rd meeting held on 18.01.2023. Based on the submission and presentation made by the PP, the SEAC during its 63rd meeting held on 18.01.2023 observed that the plot area for the proposed project (geo-coordinates) as reported in the approved Mine Plan does not fall within the potential mining zone recorded in the approved District Survey Report (DSR) of Uttar Dinajpur district. Also, the PP has not uploaded valid LoI, cluster certificate from the competent authority, and a few other relevant documents.

The SEAC, therefore, recommended that the proposed project, in its present form, cannot be considered for further processing of Environmental Clearance.

PROJECT DETAILS

The project of Krishna Agarwal located in as follows :

S. No.	State	District
(1.)	West Bengal	Uttar Dinajpur

DELIBERATION IN SEIAA

SEIAA considered the recommendation of SEAC and accepted the same.

RECOMMENDATIONS OF SEIAA

The EC application is rejected.

CONCLUSION

Rejected.

(6) Proposed Kotalsole Sand Mine on Kangsabati river in area of 11.86 Acres / 4.80 Ha. at Plot No: 194, JL No.: 108, Mouza – Kotalsole, Block & PS – Sarenga, Dist – Bankura, West Bengal by **Arun Kumar.**

Proposal No. :- SIA/WB/MIN/411215/2022, File No. : EN/T-II-1/117/2022, Type-EC

INTRODUCTION

The proponent made online application vide proposal no. SIA/WB/MIN/411215/2022 dated 18 Dec 2022 seeking environment clearance under the provisions of the EIA Notification, 2006 for the above-mentioned project. The proposed project activity is listed at SL. No. 1(a) Mining of minerals under Category "B2" of EIA Notification 2006.

SEAC recommended for rejection of the proposed project for Environmental Clearance during its 63rd meeting held on 18.01.2023. Based on the submission and presentation made by the PP, the SEAC during its 63rd meeting held on 18.01.2023 observed that the plot area for the proposed project (geo-coordinates) as reported in the approved Mine Plan does not fall within the potential mining zone recorded in the approved District Survey Report (DSR) of Bankura district. Also, the PP has not uploaded valid LoI, cluster certificate from the competent authority, and other relevant documents.

The SEAC, therefore, recommended that the proposed project, in its present form, cannot be considered for further processing of Environmental Clearance.

PROJECT DETAILS

The project of Arun Kumar located in as follows :

S. No.	State	District
(1.)	West Bengal	Bankura

DELIBERATION IN SEIAA

SEIAA considered the recommendation of SEAC and accepted the same.

RECOMMENDATIONS OF SEIAA

The EC application is rejected.

CONCLUSION

Rejected.

(7) Proposed Chhoto Chowkirboss Sand Mine on river Raidak-I in area of : 2.89 Acres (1.95 Ha) at Plot No: 430, 447, 448, 750, & 752(LR), JL No.: 124, Mouza – Chhoto Chowkirboss, Block – Alipurduar II, Dist - Alipurduar, West Bengal by **S** Agarwal.

Proposal No. :- SIA/WB/MIN/409371/2022, File No. : EN/T-II-1/116/2022, Type-EC

INTRODUCTION

The proponent made online application vide proposal no. **SIA/WB/MIN/409371/2022** dated **14 Dec 2022** seeking environment clearance under the provisions of the EIA Notification, 2006 for the above-mentioned project. The proposed project activity is listed at SL. No. **1(a) Mining of minerals** under Category "**B2**" of EIA Notification 2006.

SEAC recommended for rejection of the proposed project for Environmental Clearance during its 63rd meeting held on 18.01.2023. Based on the submission and presentation made by the PP, the SEAC during its 63rd meeting held on 18.01.2023 observed that the plot area for the proposed project (geo-coordinates) as reported in the approved Mine Plan does not fall within the potential mining zone recorded in the approved District Survey Report (DSR) of Alipurduar district. SEAC further observed that the plot area appears to be near Buxa National Park.

The SEAC, therefore, recommended that the proposed project, in its present form, cannot be considered for further processing of Environmental Clearance.

PROJECT DETAILS

The project of S Agarwal located in as follows :

S. No.	State	District
(1.)	West Bengal	Alipurduar

DELIBERATION IN SEIAA

SEIAA considered the recommendation of SEAC and accepted the same.

RECOMMENDATIONS OF SEIAA

The EC application is rejected.

CONCLUSION

Rejected.

(8) Proposed Malbagicha Sand Mine on river Silabati in area of 2.82 acres (1.14 Ha) at Plot No. 48(P), 56, 57(P), 58(P), 59, 60, 61(P), & 62(P), J.L. No.- 411, Mouza – Malbagicha, PS – Garhbeta, Dist – Paschim Medinipur, West Bengal by **Ataur Rahaman Mondal.**

Proposal No. :- SIA/WB/MIN/260787/2022, File No. : EN/T-II-1/080/2022, Type-EC

INTRODUCTION

The proponent made online application vide proposal no. **SIA/WB/MIN/260787/2022** dated **13 Dec 2022** seeking environment clearance under the provisions of the EIA Notification, 2006 for the above-mentioned project. The proposed project activity is listed at SL. No. **1(a) Mining of minerals** under Category "**B2**" of EIA Notification 2006.

SEAC recommended for rejection of the proposed project for Environmental Clearance during its 63rd meeting held on 18.01.2023. Based on the submission and presentation made by the PP, the SEAC during its 63rd meeting held on 18.01.2023 observed that the plot area for the proposed project (geo-coordinates) as reported in the approved Mine Plan does not fall within the potential mining zone recorded in the approved District Survey Report (DSR) of Paschim Medinipur district. Also, the PP has not uploaded valid LoI, cluster certificate from the competent authority, and a few other relevant documents.

The SEAC, therefore, recommended that the proposed project, in its present form, cannot be considered for further processing of Environmental Clearance.

PROJECT DETAILS

The project of Ataur Rahaman Mondal located in as follows :

S. No.	State	District
(1.)	West Bengal	Paschim Medinipur

DELIBERATION IN SEIAA

SEIAA considered the recommendation of SEAC and accepted the same.

RECOMMENDATIONS OF SEIAA

The EC application is rejected.

CONCLUSION

Rejected.

(9) Proposed Chhipra Sand Mine on river Raidak-I in area of 2.82 Ha. at Plot no: 336, 337 & 355 (LR), J.L. No.-125, Mouza: Chhipra, Block: Alipurduar-II, District: Alipurduar, West Bengal by **HMHG Construction.**

Proposal No. :- SIA/WB/MIN/409416/2022, File No. : EN/T-II-1/115/2022, Type-EC

INTRODUCTION

The proponent made online application vide proposal no. **SIA/WB/MIN/409416/2022** dated **13 Dec 2022** seeking environment clearance under the provisions of the EIA Notification, 2006 for the above-mentioned project. The proposed project activity is listed at SL. No. **1(a) Mining of minerals** under Category "**B2**" of EIA Notification 2006.

SEAC recommended for rejection of the proposed project for Environmental Clearance during its 63rd meeting held on 18.01.2023. Based on the submission and presentation made by the PP, the SEAC during its 63rd meeting held on 18.01.2023 observed that the plot area for the proposed project (geo-coordinates) as reported in the approved Mine Plan does not fall within the potential mining zone recorded in the approved District Survey Report (DSR) of Alipurduar district. SEAC further observed that the plot area appears to be near Buxa National Park.

The SEAC, therefore, recommended that the proposed project, in its present form, cannot be considered for further processing of Environmental Clearance.

PROJECT DETAILS

The project of M/s. HMHG Construction located in as follows :

S. No.	State	District
(1.)	West Bengal	Alipurduar

DELIBERATION IN SEIAA

SEIAA considered the recommendation of SEAC and accepted the same.

RECOMMENDATIONS OF SEIAA

The EC application is rejected.

CONCLUSION

Rejected.

(10) Proposed Bhalukmura Sand Mine on river Silabati in area of 5 acres (2.02 Ha) at Plot No. 16(P), 63(P) & 77(P), J.L. No.- 795, Mouza – Bhalukmura, PS – Garhbeta, Dist – Paschim Medinipur, West Bengal by **Prasanta Karak**.

Proposal No. :- SIA/WB/MIN/260047/2022, File No. : EN/T-II-1/081/2022, Type-EC

INTRODUCTION

The proponent made online application vide proposal no. **SIA/WB/MIN/260047/2022** dated **12 Dec 2022** seeking environment clearance under the provisions of the EIA Notification, 2006 for the above-mentioned project. The proposed project activity is listed at SL. No. **1(a) Mining of minerals** under Category "**B2**" of EIA Notification 2006.

SEAC recommended for rejection of the proposed project for Environmental Clearance during its 63rd meeting held on 18.01.2023. Based on the submission and presentation made by the PP, the SEAC during its 63rd meeting held on 18.01.2023 observed that the plot area for the proposed project (geo-coordinates) as reported in the approved Mine Plan does not fall within the potential mining zone recorded in the approved District Survey Report (DSR) of Paschim Medinipur district. Also, the PP has not uploaded valid LoI, cluster certificate from the competent authority, and a few other relevant documents.

The SEAC, therefore, recommended that the proposed project, in its present form, cannot be considered for further processing of Environmental Clearance.

PROJECT DETAILS

The project of **Prasanta Karak** located in as follows :

S. No.	State	District
(1.)	West Bengal	Paschim Medinipur

DELIBERATION IN SEIAA

SEIAA considered the recommendation of SEAC and accepted the same.

RECOMMENDATIONS OF SEIAA

The EC application is rejected.

CONCLUSION

Rejected.

(11) Proposed Bangpur Sand Mine on river Damodar in area of 7.96 acres (3.22 Ha) at Plot No. 1859(P), 1860(P) & ors. J.L. No.- 32, Mouza – Bangpur, PS – Bardhaman, Dist – Purba Bardhaman, West Bengal by **Sanjay Bhakta**.

Proposal No. :- SIA/WB/MIN/409062/2022, File No. : EN/T-II-1/119/2022, Type-EC

INTRODUCTION

The proponent made online application vide proposal no. **SIA/WB/MIN/409062/2022** dated **08 Dec 2022** seeking environment clearance under the provisions of the EIA Notification, 2006 for the above-mentioned project. The proposed project activity is listed at SL. No. **1(a) Mining of minerals** under Category "**B2**" of EIA Notification 2006.

SEAC recommended for rejection of the proposed project for Environmental Clearance during its 63rd meeting held on 18.01.2023. Based on the submission and presentation made by the PP, the SEAC during its 63rd meeting held on 18.01.2023 observed that the plot area for the proposed project (geo-coordinates) as reported in the approved Mine Plan does not fall within the potential mining zone recorded in the approved District Survey Report (DSR) of Purba Bardhaman district. Also, the PP has not uploaded valid LoI, cluster certificate from the competent authority, and a few other relevant documents.

The SEAC, therefore, recommended that the proposed project, in its present form, cannot be considered for further processing of Environmental Clearance.

PROJECT DETAILS

The project of **Sanjay Bhakta** located in as follows :

S. No.	State	District
(1.)	West Bengal	Purba Bardhaman

DELIBERATION IN SEIAA

SEIAA considered the recommendation of SEAC and accepted the same.

RECOMMENDATIONS OF SEIAA

The EC application is rejected.

CONCLUSION

Rejected.

(12) Proposed Nimai Sand and Stone Mine in NIMAI SIL 8 Sand Block on river Balason in the area of 2.7 Ha (6.67 Acres) at Mouza - Nimai, J.L. No.: 57, Plot Nos. 289(P), 290(P), 315(P), 321(P), 322(P), P.S. – Matigara, Dist. – Darjeeling, West Bengal by **Santosh Singh.**

Proposal No. :- SIA/WB/MIN/273925/2022, File No. : EN/T-II-1/010/2023, Type-EC

INTRODUCTION

The proponent made online application vide proposal no. **SIA/WB/MIN/273925/2022** dated **28 Nov 2022** seeking environment clearance under the provisions of the EIA Notification, 2006 for the above-mentioned project. The proposed project activity is listed at SL. No. **1(a) Mining of minerals** under Category "**B2**" of EIA Notification 2006.

SEAC recommended for rejection of the proposed project for Environmental Clearance during its 64^{th} meeting held on 01.02.2023. This application for EC was noted to be a duplicate one. An earlier application for the same project was considered in the 61^{st} meeting of SEAC held on 04.01.2023. Considering the above, the SEAC recommended that the proposal may be rejected.

PROJECT DETAILS

The project of **Santosh Singh** located in as follows :

S. No.	State	District
(1.)	West Bengal	Darjeeling

DELIBERATION IN SEIAA

SEIAA considered the recommendation of SEAC and accepted the same.

RECOMMENDATIONS OF SEIAA

The EC application is rejected.

CONCLUSION Rejected.

(13) Proposed Fakirpur Sand Mine on river Damodar over an area of 5 Ha (12.33 Acres) at Mouza - Fakirpur, J.L. No.: 25, Plot No. 1293(P), 1377(P) etc. P.S. – Bardhaman, Dist. – Purba Bardhaman, West Bengal by **Mohan Choudhury.**

Proposal No. :- SIA/WB/MIN/264681/2022, File No. : EN/T-II-1/019/2023, Type-EC

INTRODUCTION

The proponent made online application vide proposal no. SIA/WB/MIN/264681/2022 dated 24 Dec 2022 seeking environment clearance under the provisions of the EIA Notification, 2006 for the above-mentioned project. The proposed project activity is listed at SL. No. 1(a) Mining of minerals under Category "B2" of EIA Notification 2006.

SEAC recommended for rejection of the proposed project for Environmental Clearance during its 64th meeting held on 01.02.2023. The PP appeared for the presentation without NABET accredited consultant. It was also observed that the lease area is 5 ha. and therefore, should have been applied under ToR category as specified in the O.M. issued by MoEF&CC dated 12.12.2018.

Based on the submission and presentation made by the PP, the SEAC observed that the geo-coordinates of the proposed plot given in the approved Mining cum Progressive Mine Closure Plan does not give a proper representation of the lease area for the proposed project. Also, the PP has not uploaded valid LOI, original LOI mentioning the plot nos. showing the exact location, cluster certificate from the competent authority, and other related documents.

The SEAC, therefore, recommended that the proposed project, in its present form, cannot be considered for further processing of Environmental Clearance.

PROJECT DETAILS

The project of Mohan Choudhury located in as follows :

S. No.	State	District
(1.)	West Bengal	Purba Bardhaman
	West Deligui	i urou Burununun

DELIBERATION IN SEIAA

SEIAA considered the recommendation of SEAC and accepted the same.

RECOMMENDATIONS OF SEIAA

The EC application is rejected.

CONCLUSION

Rejected.

(14) Proposed Krishnadebpur Sand Mine on river Bhagirathi over an area of 1.84 Ha (4.54 Acres) at Mouza - Krishnadebpur, J.L. No.: 91 Plot No. 2251(P), (HAL 3199, 3200 & ORS., P.S. – Kalna, Dist. – Purba Bardhaman, West Bengal by **Basiruddin Seikh.**

Proposal No. :- SIA/WB/MIN/274629/2022, File No. : EN/T-II-1/016/2023, Type-EC

INTRODUCTION

The proponent made online application vide proposal no. **SIA/WB/MIN/274629/2022** dated **18 Jan 2023** seeking environment clearance under the provisions of the EIA Notification, 2006 for the above-mentioned project. The proposed project activity is listed at SL. No. **1(a) Mining of minerals** under Category "**B2**" of EIA Notification 2006.

SEAC recommended for rejection of the proposed project for Environmental Clearance during its 64th meeting held on 01.02.2023. The PP appeared for the presentation without NABET accredited consultant. Based on the submission and presentation made by the PP, the SEAC observed that the plot area for the proposed project (geo-coordinates) as reported in the approved Mining cum Progressive Mine Closure Plan does not fall within the potential mining zone recorded in the approved District Survey Report (DSR) of Purba Bardhaman district. Also, the PP has not uploaded cluster certificate from the competent authority, and other related documents.

The SEAC, therefore, recommended that the proposed project, in its present form, cannot be considered for further processing of Environmental Clearance.

PROJECT DETAILS

The project of Basiruddin Seikh located in as follows :

S. No.	State	District
(1.)	West Bengal	Purba Bardhaman

DELIBERATION IN SEIAA

SEIAA considered the recommendation of SEAC and accepted the same.

RECOMMENDATIONS OF SEIAA

The EC application is rejected.

CONCLUSION

Rejected.

(15) Proposed Kansra Sand Mine on river Damodar over an area of 1.75 Ha (4.3 Acres) at Mouza - Kansra, J.L. No.: 44 Plot No. 1345(P), Block & P.S. – Jamalpur, Dist. – Purba Bardhaman, West Bengal by **Basudev Majhi**.

Proposal No. :- SIA/WB/MIN/262037/2022, File No. : EN/T-II-1/017/2023, Type-EC

INTRODUCTION

The proponent made online application vide proposal no. **SIA/WB/MIN/262037/2022** dated **26 Dec 2022** seeking environment clearance under the provisions of the EIA Notification, 2006 for the above-mentioned project. The proposed project activity is listed at SL. No. **1(a) Mining of minerals** under Category "**B2**" of EIA Notification 2006.

SEAC recommended for rejection of the proposed project for Environmental Clearance during its 64th meeting held on 01.02.2023. The PP did not engage any NABET accredited environmental consultant and appeared himself for the EC presentation. Based on the submission and presentation made by the PP, the SEAC observed that the plot area for the proposed project (geo-coordinates) as reported in the approved Mining cum Progressive Mine Closure Plan does not fall within the potential mining zone recorded in the approved District Survey Report (DSR) of Purba Bardhaman district. Also, the PP has not uploaded valid LOI, original LOI mentioning the plot nos. showing the exact location and cluster certificate from the competent authority, and other related documents.

The SEAC, therefore, recommended that the proposed project, in its present form, cannot be considered for further processing of Environmental Clearance.

PROJECT DETAILS

The project of Basudev Majhi located in as follows :

S. No.	State	District
(1.)	West Bengal	Purba Bardhaman

DELIBERATION IN SEIAA

SEIAA considered the recommendation of SEAC and accepted the same.

RECOMMENDATIONS OF SEIAA

The EC application is rejected.

CONCLUSION

Rejected.

(16) Proposed Kogram Sand Mine on river Ajay over an area of 3.4 Ha (8.41 Acres) at Mouza - Kogram, J.L. No.: 58 Plot No. 284(P), 285(P) & Ors. P.S. – Mongalkote, Dist. – Purba Bardhaman, West Bengal by **Ashok Kumar Saha**.

Proposal No. :- SIA/WB/MIN/408625/2022, File No. : EN/T-II-1/015/2023, Type-EC

INTRODUCTION

The proponent made online application vide proposal no. SIA/WB/MIN/408625/2022 dated 19 Jan 2023 seeking environment clearance under the provisions of the EIA Notification, 2006 for the above-mentioned project. The proposed project activity is listed at SL. No. 1(a) Mining of minerals under Category "B2" of EIA Notification 2006.

SEAC recommended for rejection of the proposed project for Environmental Clearance during its 64th meeting held on 01.02.2023. The PP did not engage any NABET accredited environmental consultant and appeared himself for the EC presentation. Based on the submission and presentation made by the PP, the SEAC observed that the plot area for the proposed project (geo-coordinates) as reported in the approved Mining cum Progressive Mine Closure Plan does not fall within the potential mining zone recorded in the approved District Survey Report (DSR) of Purba Bardhaman. Also, the PP has not uploaded pre-feasibility report and cluster certificate from the competent authority, and other related documents.

The SEAC, therefore, recommended that the proposed project, in its present form, cannot be considered for further processing of Environmental Clearance.

PROJECT DETAILS

The project of Ashok Kumar Saha located in as follows :

S. No.	State	District
(1.)	West Bengal	Purba Bardhaman

DELIBERATION IN SEIAA

SEIAA considered the recommendation of SEAC and accepted the same.

RECOMMENDATIONS OF SEIAA

The EC application is rejected.

CONCLUSION

Rejected.

(17) Proposed Bhattagram Sand Mine on river Silabati over an area of 0.80 Ha (1.98 Acres) at Mouza - Bhattagram, J.L. No.: 399, Plot No. 680(P), P.S. – Garhbeta, Dist. – Paschim Medinipur, West Bengal by **Mr. Bablu Sarkar.**

Proposal No. :- SIA/WB/MIN/259966/2022, File No. : EN/T-II-1/021/2023, Type-EC

INTRODUCTION

The proponent made online application vide proposal no. SIA/WB/MIN/259966/2022 dated 21 Jan 2023 seeking environment clearance under the provisions of the EIA Notification, 2006 for the above-mentioned project. The proposed project activity is listed at SL. No. 1(a) Mining of minerals under Category "B2" of EIA Notification 2006.

SEAC recommended for rejection of the proposed project for Environmental Clearance during its 64th meeting held on 01.02.2023. Based on the submission and presentation made by the PP, the SEAC observed that the plot area for the proposed project (geo-coordinates) as reported in the approved Mine Plan does not fall within the potential mining zone recorded in the approved District Survey Report (DSR) of Paschim Medinipur district. Also, the PP has not uploaded valid LoI, cluster certificate from the competent authority and other related documents.

The SEAC, therefore, recommended that the proposed project, in its present form, cannot be considered for further processing of Environmental Clearance.

PROJECT DETAILS

The project of Mr. Bablu Sarkar located in as follows :

S. No.	State	District
(1.)	West Bengal	Paschim Medinipur
DEI IDED AU		

DELIBERATION IN SEIAA

SEIAA considered the recommendation of SEAC and accepted the same.

RECOMMENDATIONS OF SEIAA

The EC application is rejected.

CONCLUSION

Rejected.

(18) Proposed Idilpur Sand Mine on river Damodar over an area of 4.98 Ha (12.3 Acres) at Mouza - Idilpur, J.L. No.: 24, Plot No. 829(P) to 131(P), 1267, 1420(P), 1425(P) - 1428(P), 1430(P), 1431(P), 1436(P), 1603(P), 1604(P), P.S. – Bardhaman, Dist. – Purba Bardhaman, West Bengal by **Namita Enterprise, Idilpur.**

Proposal No. :- SIA/WB/MIN/262127/2022, File No. : EN/T-II-1/023/2023, Type-EC

INTRODUCTION

The proponent made online application vide proposal no. **SIA/WB/MIN/262127/2022** dated **23 Dec 2022** seeking environment clearance under the provisions of the EIA Notification, 2006 for the above-mentioned project. The proposed project activity is listed at SL. No. **1(a) Mining of minerals** under Category "**B2**" of EIA Notification 2006.

SEAC recommended for rejection of the proposed project for Environmental Clearance during its 64th meeting held on 01.02.2023. The PP did not engage any NABET accredited environmental consultant and appeared himself for the EC presentation. Based on the submission and presentation made by the PP, the SEAC observed that the plot area for the proposed project (geo-coordinates) as reported in the approved Mining cum Progressive Mine Closure Plan does not fall within the potential mining zone recorded in the approved District Survey Report (DSR) of Purba Bardhaman. Also, the PP has not uploaded valid LoI, cluster certificate from the competent authority, and other related documents.

The SEAC, therefore, recommended that the proposed project, in its present form, cannot be considered for further processing of Environmental Clearance.

PROJECT DETAILS

The project of Namita Enterprise, Idilpur located in as follows :

S. No.	State	District
(1.)	West Bengal	Purba Bardhaman

DELIBERATION IN SEIAA

SEIAA considered the recommendation of SEAC and accepted the same.

RECOMMENDATIONS OF SEIAA

The EC application is rejected.

CONCLUSION

Rejected.

(19) Proposed Baranda Sand Mine on river Silabati over an area of 0.90 Ha (2.22 Acres) at Mouza - Baranda, J.L. No.: 572, Plot No. 1(P) P.S. – Garhbeta, Dist. – Paschim Medinipur, West Bengal by **Ataur Rahaman Mondal.**

Proposal No. :- SIA/WB/MIN/260727/2022, File No. : EN/T-II-1/020/2023, Type-EC

INTRODUCTION

The proponent made online application vide proposal no. **SIA/WB/MIN/260727/2022** dated **21 Jan 2023** seeking environment clearance under the provisions of the EIA Notification, 2006 for the above-mentioned project. The proposed project activity is listed at SL. No. **1(a) Mining of minerals** under Category "**B2**" of EIA Notification 2006.

SEAC recommended for rejection of the proposed project for Environmental Clearance during its 64th meeting held on 01.02.2023. Based on the submission and presentation made by the PP, the SEAC observed that the plot area for the proposed project (geo-coordinates) as reported in the approved Mine Plan does not fall within the potential mining zone recorded in the approved District Survey Report (DSR) of Paschim Medinipur district. Also, the PP has not uploaded cluster certificate from the competent authority and other related documents.

The SEAC, therefore, recommended that the proposed project, in its present form, cannot be considered for further processing of Environmental Clearance.

PROJECT DETAILS

The project of Ataur Rahaman Mondal located in as follows :

S. No.	State	District
(1.)	West Bengal	Paschim Medinipur

DELIBERATION IN SEIAA

SEIAA considered the recommendation of SEAC and accepted the same.

RECOMMENDATIONS OF SEIAA

The EC application is rejected.

CONCLUSION

Rejected.

(20) Proposed Residential cum Commercial Complex at L.R. Plot No. – 81, 82, 83, 84, 101, 102, L.R. Khatian No. – 3409, J.L. No. – 72, Mouza – Kawakhari, Pargana – Patharghata, P.S. – Matigara, under Matigara Panchayat Samity, Dist. – Darjeeling, West Bengal by **M/s. Realm Construction** (VIOLATION CASE).

Proposal No. :- SIA/WB/INFRA2/411577/2022, File No. : EN/T-II-1/004/2023, Type-TOR

INTRODUCTION

The proponent made online application under violation category vide proposal no. SIA/WB/INFRA2/411577/2022 dated 26 Dec 2022 seeking Terms of reference (TOR) under the provisions of the EIA Notification, 2006 for the above mentioned proposed project. The proposed project activity is listed at S. No. 8(a) Building and Construction projects under Category B2 of EIA Notification, 2006.

The SEAC during its 62nd meeting held on 11.01.2023 recommended the proposal for Standard Terms of Reference under violation category.

PROJECT DETAILS

The project of M/s. Realm Construction located in as follows :

S. No.	State	District
(1.)	West Bengal	Darjeeling

The salient features of the project submitted by the project proponent is available at <u>Report</u> under online proposal no. **SIA/WB/INFRA2/411577/2022.**

DELIBERATION IN SEIAA

SEIAA considered the recommendation of SEAC and decided that the PP should provide the following documents:-

- 1. A notarized affidavit as per the enclosed format given in Annexure 1.
- 2. Land ownership documents along with mutation certificate.
- 3. Developers Agreement.
- 4. The plot nos. mentioned in the certificate in land conversion and other documents do not match with the land use certificate issued by Matigara Panchayat Samity.
- 5. Concurrence for waste water discharge, solid waste disposal and other services from the Competent

Authority.

- 6. Ground water permission from the Competent Authority indicating the quantity of water to be abstracted and also the running hours of the pump for the bore wells.
- 7. Power of Attorney in the name of M/s. Realm Construction.
- 8. Present status of construction of the project clearly showing the violation portion with photographs.
- 9. Commitment / undertaking regarding shape of '*Nalah*' to confirm that the character and physical *shape* of the said Nalah will remain unchanged. Management plan of the *Nalah* during construction phase and also for the post construction phase, along with plan of protection of the micro-flora and fauna at the bank of the *Nalah*. The ownership of that particular segment of a continuous *Nalah* should be ensured.
- 10. Depth of 'Nalah' throughout the entire stretch.
- 11. No high-tension electrical line should run across the proposed project site. Communication with WBSEDCL regarding relocation of the pole should be submitted.
- 12. Basement depth. A report on the impact of basement on confined water /groundwater flow to be submitted.
- 13. Subsurface hydro-geological study of the area. Detail Chemical analysis of groundwater from at least nearby five wells along with their geographical location and depth should also be submitted with the hydrogeological report. Detail design of all artificial recharge structures should be submitted based on sub-surface geology.
- 14. Measures taken to control pollution from surface runoff during monsoon.
- 15. Storm water management during construction and post construction phase.
- 16. Undertaking to be submitted regarding location of recharge pits which should be shifted away from driveway.
- 17. While submitting the land use plan within the project area, the details (exact width) of underground service lines including fire, electrical, sewerage and drainage should be depicted with a different colour in order to assess that the area required for exclusive tree plantation does not overlap with these underground service lines. The plan should be certified by the project architect.
- 18. Proposal for organic waste composter.

RECOMMENDATIONS OF SEIAA

Therefore, the application for EC is deferred for additional information.

CONCLUSION

Deferred (Additional Information).

Annexure – 1

UNDERTAKING for Building projects

(To be done on Non-Judicial Stamp Paper of valuation Rs.10/- and duly notarized)

3. THAT in terms of EIA Notification 2006 and amendments thereof, our project falls within the purview environment clearance.

4. THAT M/s._____ has failed to get prior environmental clearance as per statutory provisions of El Notification due to the reasons mentioned below: (please mentioned the reasons) –

i.

No.

- ii.
- iii.

iv.

5. THAT M/s._____ has submitted the application form for obtaining necessary Terms of Referen / Environmental Clearance as per EIA Notification, 2006 and its amendments issued by the Ministry of Environment, Forest Climate Change & Standard Operating Procedure (SoP) issued by MoEF&CC vide its OM dated 07.07.2021 which w upheld by hon'ble Supreme Court vide its order dated 09.12.2021 (MoEF&CC O.M. No.22-21/2020-IA.III[E 138949] date 28.01.2022).

6. Now I, on behalf of the Project Proponent undertake the followings :-

a) To comply with all statutory requirements/norms, for obtaining Environmental Clearance;

- b) To take all necessary permissions/licences/clearances from the concerned Government Departments and to subm compliance before the State Level Appraisal Committee, West Bengal;
- c) To take all measures for the protection of the environment as may be prescribed by the Central Government or the Sta Government from time to time at the expenses of the project proponent.

7. THAT the project proponent also undertakes not to repeat such violation in future, in case of violation, the ToR/E shall be liable to be terminated.

The above-mentioned statements are true to the best of my knowledge and belief.

(21) Proposed Jujuti Sand mining project of 9.13 acres / 3.69 Ha. in Damodar river at Plot No. 1101(P)/D, Mouza – Jujuti, JL No. 123, PS - Galsi, Dist – Purba Bardhaman, West Bengal by **Raja Ghosh.**

Proposal No. :- SIA/WB/MIN/60356/2021, File No. : EN/T-II-1/114/2022, Type-TOR

INTRODUCTION

The proponent made online application vide proposal no. **SIA/WB/MIN/60356/2021** dated **21 Dec 2022** seeking Terms of reference (TOR) under the provisions of the EIA Notification, 2006 for the above mentioned proposed project. The proposed project activity is listed at S. No. **1(a) Mining of minerals** projects under Category **B** of EIA Notification, 2006.

The SEAC during its 63rd meeting held on 18.01.2023 recommended issuance of standard Terms of Reference for EIA preparation for the project with the following additional conditions :-

- 1. A Cluster certificate from the competent authority should be submitted.
- 2. A need-based EMP, prepared in accordance with the MoEF&CC Office Memorandum vide F. No. 22-65/2017.IA.III dated 30.09.2020.
- 3. Details of accredited consultant including valid NABET accreditation certificate should be submitted.
- 4. Study report on base flow level measured at 5 points with date and supporting photographs. It should be committed that mining will be done at least 1m above the base flow level. Accordingly, if required, the proposal may also be revised.

The proponent, – while applying for environmental clearance, shall upload in the PARIVESH portal, the EIA/EMP report along with the documents/ sought above.

PROJECT DETAILS

The project of Raja Ghosh located in as follows :

S. No.	State	District
(1.)	West Bengal	Purba Bardhaman

The salient features of the project submitted by the project proponent is available at <u>Report</u> under online proposal no. **SIA/WB/MIN/60356/2021.**

DELIBERATION IN SEIAA

SEIAA considered the recommendation of SEAC and accepted the same.

RECOMMENDATIONS OF SEIAA

SEIAA approved the proposal for ToR.

<u>CONCLUSION</u>

Approved ToR.

Conditions

A. STANDARD TERMS OF REFERENCE

- 1. Year-wise production details since 1994 should be given, clearly stating the highest production achieved in any one year prior to 1994. It may also be categorically informed whether there had been any increase in production after the EIA Notification 1994 came into force, w.r.t. the highest production achieved prior to 1994.
- 2. A copy of the document in support of the fact that the Proponent is the rightful lessee of the mine should be given.
- 3. All documents including approved mine plan, EIA and Public Hearing should be compatible with one another in terms of the mine lease area, production levels, waste generation and its management, mining technology etc. and should be in the name of the lessee.
- 4. All corner coordinates of the mine lease area, superimposed on a High Resolution Imagery/ toposheet, topographic sheet, geomorphology and geology of the area should be provided. Such an Imagery of the proposed area should clearly show the land use and other ecological features of the study area (core and buffer zone).
- 5. Information should be provided in Survey of India Toposheet in 1:50,000 scale indicating geological map of the area, geomorphology of land forms of the area, existing minerals and mining history of the area, important water bodies, streams and rivers and soil characteristics.
- 6. Details about the land proposed for mining activities should be given with information as to whether mining conforms to the land use policy of the State; land diversion for mining should have approval from State land use board or the concerned authority.
- 7. It should be clearly stated whether the proponent Company has a well laid down Environment Policy approved by its Board of Directors? If so, it may be spelt out in the EIA Report with description of the prescribed operating process/procedures to bring into focus any infringement/deviation/violation of the environmental or forest norms/ conditions? The hierarchical system or administrative order of the Company to deal with the environmental issues and for ensuring compliance with the EC conditions may also be given. The system of reporting of non-compliances / violations of environmental norms to the Board of Directors of the Company and/or shareholders or stakeholders at large, may also be detailed in the EIA Report.
- 8. Issues relating to Mine Safety, including subsidence study in case of underground mining and slope study in case of open cast mining, blasting study etc. should be detailed. The proposed safeguard measures in each case should also be provided.
- 9. The study area will comprise of 10 km zone around the mine lease from lease periphery and the data contained in the EIA such as waste generation etc. should be for the life of the mine / lease period.
- 10. Land use of the study area delineating forest area, agricultural land, grazing land, wildlife sanctuary, national park, migratory routes of fauna, water bodies, human settlements and other ecological features should be indicated. Land use plan of the mine lease area should be prepared to encompass preoperational, operational and post operational phases and submitted. Impact, if any, of change of land use should be given.
- 11. Details of the land for any Over Burden Dumps outside the mine lease, such as extent of land area, distance from mine lease, its land use, R&R issues, if any, should be given.
- 12. A Certificate from the Competent Authority in the State Forest Department should be provided, confirming the involvement of forest land, if any, in the project area. In the event of any contrary claim by the Project Proponent regarding the status of forests, the site may be inspected by the State Forest Department along with the Regional Office of the Ministry to ascertain the status of forests, based on which, the Certificate in this regard as mentioned above be issued. In all such cases, it would be desirable for representative of the State Forest Department to assist the Expert Appraisal Committees.

- 13. Status of forestry clearance for the broken up area and virgin forestland involved in the Project including deposition of net present value (NPV) and compensatory afforestation (CA) should be indicated. A copy of the forestry clearance should also be furnished.
- 14. Implementation status of recognition of forest rights under the Scheduled Tribes and other Traditional Forest Dwellers (Recognition of Forest Rights) Act, 2006 should be indicated.
- 15. The vegetation in the RF / PF areas in the study area, with necessary details, should be given.
- 16. A study shall be got done to ascertain the impact of the Mining Project on wildlife of the study area and details furnished. Impact of the project on the wildlife in the surrounding and any other protected area and accordingly, detailed mitigative measures required, should be worked out with cost implications and submitted.
- 17. Location of National Parks, Sanctuaries, Biosphere Reserves, Wildlife Corridors, Ramsar site Tiger/Elephant Reserves/(existing as well as proposed), if any, within 10 km of the mine lease should be clearly indicated, supported by a location map duly authenticated by Chief Wildlife Warden. Necessary clearance, as may be applicable to such projects due to proximity of the ecologically sensitive areas as mentioned above, should be obtained from the Standing Committee of National Board of Wildlife and copy furnished.
- 18. A detailed biological study of the study area [core zone and buffer zone (10 km radius of the periphery of the mine lease)] shall be carried out. Details of flora and fauna, endangered, endemic and RET Species duly authenticated, separately for core and buffer zone should be furnished based on such primary field survey, clearly indicating the Schedule of the fauna present. In case of any scheduled-I fauna found in the study area, the necessary plan alongwith budgetary provisions for their conservation should be prepared in consultation with State Forest and Wildlife Department and details furnished. Necessary allocation of funds for implementing the same should be made as part of the project cost.
- 19. Proximity to Areas declared as 'Critically Polluted' or the Project areas likely to come under the 'Aravali Range', (attracting court restrictions for mining operations), should also be indicated and where so required, clearance certifications from the prescribed Authorities, such as the SPCB or State Mining Department should be secured and furnished to the effect that the proposed mining activities could be considered.
- 20. Similarly, for coastal Projects, A CRZ map duly authenticated by one of the authorized agencies demarcating LTL. HTL, CRZ area, location of the mine lease w.r.t CRZ, coastal features such as mangroves, if any, should be furnished. (Note: The Mining Projects falling under CRZ would also need to obtain approval of the concerned Coastal Zone Management Authority).
- 21. R&R Plan/compensation details for the Project Affected People (PAP) should be furnished. While preparing the R&R Plan, the relevant State/National Rehabilitation & Resettlement Policy should be kept in view. In respect of SCs /STs and other weaker sections of the society in the study area, a need based sample survey, family-wise, should be undertaken to assess their requirements, and action programmes prepared and submitted accordingly, integrating the sectorial programmes of line departments of the State Government. It may be clearly brought out whether the village(s) located in the mine lease area will be shifted or not. The issues relating to shifting of village(s) including their R&R and socio-economic aspects should be discussed in the Report.
- 22. One season (non-monsoon) [i.e. March-May (Summer Season); October-December (post monsoon season) ; December-February (winter season)]primary baseline data on ambient air quality as per CPCB Notification of 2009, water quality, noise level, soil and flora and fauna shall be collected and the AAQ and other data so compiled presented date-wise in the EIA and EMP Report. Site-specific meteorological data should also be collected. The location of the monitoring stations should be such as to represent whole of the study area and justified keeping in view the pre-dominant downwind direction and location of sensitive receptors. There should be at least one monitoring station within 500 m of the mine lease in the pre-dominant downwind direction. The mineralogical composition of PM10, particularly for free silica, should be given.
- 23. Air quality modeling should be carried out for prediction of impact of the project on the air quality of the area. It should also take into account the impact of movement of vehicles for transportation of mineral. The details of the model used and input parameters used for modeling should be provided. The air quality contours may be shown on a location map clearly indicating the location of the site, location of sensitive receptors, if any, and the habitation.

The wind roses showing pre-dominant wind direction may also be indicated on the map.

- 24. The water requirement for the Project, its availability and source should be furnished. A detailed water balance should also be provided. Fresh water requirement for the Project should be indicated.
- 25. Necessary clearance from the Competent Authority for drawl of requisite quantity of water for the Project should be provided.
- 26. Description of water conservation measures proposed to be adopted in the Project should be given. Details of rainwater harvesting proposed in the Project, if any, should be provided.
- 27. Impact of the Project on the water quality, both surface and groundwater, should be assessed and necessary safeguard measures, if any required, should be provided.
- 28. Based on actual monitored data, it may clearly be shown whether working will intersect groundwater. Necessary data and documentation in this regard may be provided. In case the working will intersect groundwater table, a detailed Hydro Geological Study should be undertaken and Report furnished. The Report inter-alia, shall include details of the aquifers present and impact of mining activities on these aquifers. Necessary permission from Central Ground Water Authority for working below ground water and for pumping of ground water should also be obtained and copy furnished.
- 29. Details of any stream, seasonal or otherwise, passing through the lease area and modification / diversion proposed, if any, and the impact of the same on the hydrology should be brought out.
- 30. Information on site elevation, working depth, groundwater table etc. Should be provided both in AMSL and bgl. A schematic diagram may also be provided for the same.
- 31. A time bound Progressive Greenbelt Development Plan shall be prepared in a tabular form (indicating the linear and quantitative coverage, plant species and time frame) and submitted, keeping in mind, the same will have to be executed up front on commencement of the Project. Phase-wise plan of plantation and compensatory afforestation should be charted clearly indicating the area to be covered under plantation and the species to be planted. The details of plantation already done should be given. The plant species selected for green belt should have greater ecological value and should be of good utility value to the local population with emphasis on local and native species and the species which are tolerant to pollution.
- 32. Impact on local transport infrastructure due to the Project should be indicated. Projected increase in truck traffic as a result of the Project in the present road network (including those outside the Project area) should be worked out, indicating whether it is capable of handling the incremental load. Arrangement for improving the infrastructure, if contemplated (including action to be taken by other agencies such as State Government) should be covered. Project Proponent shall conduct Impact of Transportation study as per Indian Road Congress Guidelines.
- 33. Details of the onsite shelter and facilities to be provided to the mine workers should be included in the EIA Report.
- 34. Conceptual post mining land use and Reclamation and Restoration of mined out areas (with plans and with adequate number of sections) should be given in the EIA report.
- 35. Occupational Health impacts of the Project should be anticipated and the proposed preventive measures spelt out in detail. Details of pre-placement medical examination and periodical medical examination schedules should be incorporated in the EMP. The project specific occupational health mitigation measures with required facilities proposed in the mining area may be detailed.
- 36. Public health implications of the Project and related activities for the population in the impact zone should be systematically evaluated and the proposed remedial measures should be detailed along with budgetary allocations.
- 37. Measures of socio economic significance and influence to the local community proposed to be provided by the Project Proponent should be indicated. As far as possible, quantitative dimensions may be given with time frames for implementation.
- 38. Detailed environmental management plan (EMP) to mitigate the environmental impacts which, should inter-alia include the impacts of change of land use, loss of agricultural and grazing land, if any, occupational health impacts besides other impacts specific to the proposed Project.

- 39. Public Hearing points raised and commitment of the Project Proponent on the same along with time bound Action Plan with budgetary provisions to implement the same should be provided and also incorporated in the final EIA/EMP Report of the Project.
- 40. Details of litigation pending against the project, if any, with direction /order passed by any Court of Law against the Project should be given.
- 41. The cost of the Project (capital cost and recurring cost) as well as the cost towards implementation of EMP should be clearly spelt out.
- 42. A Disaster management Plan shall be prepared and included in the EIA/EMP Report.
- 43. Benefits of the Project if the Project is implemented should be spelt out. The benefits of the Project shall clearly indicate environmental, social, economic, employment potential, etc.
- 44. Besides the above, the below mentioned general points are also to be followed:
 - a. Executive Summary of the EIA/EMP Report
 - b. All documents to be properly referenced with index and continuous page numbering.
 - c. Where data are presented in the Report especially in Tables, the period in which the data were collected and the sources should be indicated.
 - d. Project Proponent shall enclose all the analysis/testing reports of water, air, soil, noise etc. using the MoEF&CC/NABL accredited laboratories. All the original analysis/testing reports should be available during appraisal of the Project.
 - e. Where the documents provided are in a language other than English, an English translation should be provided.
 - f. The Questionnaire for environmental appraisal of mining projects as devised earlier by the Ministry shall also be filled and submitted.
 - g. While preparing the EIA report, the instructions for the Proponents and instructions for the Consultants issued by MoEF&CC vide O.M. No. J-11013/41/2006-IA.II(I) dated 4th August, 2009, which are available on the website of this Ministry, should be followed.
 - h. Changes, if any made in the basic scope and project parameters (as submitted in Form-I and the PFR for securing the TOR) should be brought to the attention of MoEF&CC with reasons for such changes and permission should be sought, as the TOR may also have to be altered. Post Public Hearing changes in structure and content of the draft EIA/EMP (other than modifications arising out of the P.H. process) will entail conducting the PH again with the revised documentation.
 - i. As per the circular no. J-11011/618/2010-IA.II(I) dated 30.5.2012, certified report of the status of compliance of the conditions stipulated in the environment clearance for the existing operations of the project, should be obtained from the Regional Office of Ministry of Environment, Forest and Climate Change, as may be applicable.
 - j. The EIA report should also include (i) surface plan of the area indicating contours of main topographic features, drainage and mining area, (ii) geological maps and sections and (iii) sections of the mine pit and external dumps, if any, clearly showing the land features of the adjoining area.

B. Additional Conditions :

- 1. Cluster certificate from the competent authority should be submitted.
- 2. Need-based EMP, prepared in accordance with the MoEF&CC Office Memorandum vide F. No. 22-65/2017.IA.III dated 30.09.2020.
- 3. Details of accredited consultant including valid NABET accreditation certificate should be submitted.
- 4. Study report on base flow level measured at 5 points with date and supporting photographs. It should be

committed that mining will be done at least 1m above the base flow level. Accordingly, if required, the proposal may also be revised.

The project proponent is requested to submit the final EIA/EMP prepared as per the above-mentioned ToRs and incorporating all the issues raised during Public Hearing / Public Consultation to the SEAC for further consideration of the proposal for environmental clearance.

The proponent, – while applying for environmental clearance, shall upload in the PARIVESH portal, the EIA/EMP report along with the documents/ sought above.

The ToR is valid for a period of 3 (three) years from the date of issue.

(22) Proposed Chaitpur Sand Mine project in river Damodar in area of 7.75 Acres / 3.14 Hectares at Plot No. 1453(P), 1454(P), 1480(P), 1564(P), 1581(P), 1585(P), JL No. 84, Mouza – Chairpur, PS – Bardhaman, Dist – Purba Bardhaman, West Bengal by **Buddhadeb Adhikari.**

Proposal No. :- SIA/WB/MIN/73729/2022, File No. : EN/T-II-1/087/2022, Type-TOR

INTRODUCTION

The proponent made online application vide proposal no. **SIA/WB/MIN/73729/2022** dated **21 Dec 2022** seeking Terms of reference (TOR) under the provisions of the EIA Notification, 2006 for the above mentioned proposed project. The proposed project activity is listed at S. No. **1(a) Mining of minerals** projects under Category **B** of EIA Notification, 2006.

The SEAC during its 63rd meeting held on 18.01.2023 recommended issuance of Standard Terms of Reference for EIA preparation for the project with the following additional conditions :-

- 1. Valid LOI from the competent authority.
- 2. Cluster certificate from the competent authority should be submitted.
- 3. Need-based EMP, prepared in accordance with the MoEF&CC Office Memorandum vide F. No. 22-65/2017.IA.III dated 30.09.2020.
- 4. Details of accredited consultant including valid NABET accreditation certificate should be submitted.
- 5. Study report on base flow level measured at 5 points with date and supporting photographs. It should be committed that mining will be done at least 1m above the base flow level. Accordingly, if required, the proposal may also be revised.

The proponent, – while applying for environmental clearance, shall upload in the PARIVESH portal, the EIA/EMP report along with the documents/ sought above.

PROJECT DETAILS

The project of Buddhadeb Adhikari located in as follows :

S. No.	State	District
(1.)	West Bengal	Purba Bardhaman

The salient features of the project submitted by the project proponent is available at <u>Report</u> under online proposal no.

SIA/WB/MIN/73729/2022.

DELIBERATION IN SEIAA

SEIAA considered the recommendation of SEAC and accepted the same.

RECOMMENDATIONS OF SEIAA

SEIAA approved the proposal for ToR.

CONCLUSION

Approved ToR.

Conditions

A. STANDARD TERMS OF REFERENCE

- 1. Year-wise production details since 1994 should be given, clearly stating the highest production achieved in any one year prior to 1994. It may also be categorically informed whether there had been any increase in production after the EIA Notification 1994 came into force, w.r.t. the highest production achieved prior to 1994.
- 2. A copy of the document in support of the fact that the Proponent is the rightful lessee of the mine should be given.
- 3. All documents including approved mine plan, EIA and Public Hearing should be compatible with one another in terms of the mine lease area, production levels, waste generation and its management, mining technology etc. and should be in the name of the lessee.
- 4. All corner coordinates of the mine lease area, superimposed on a High Resolution Imagery/ toposheet, topographic sheet, geomorphology and geology of the area should be provided. Such an Imagery of the proposed area should clearly show the land use and other ecological features of the study area (core and buffer zone).
- 5. Information should be provided in Survey of India Toposheet in 1:50,000 scale indicating geological map of the area, geomorphology of land forms of the area, existing minerals and mining history of the area, important water bodies, streams and rivers and soil characteristics.
- 6. Details about the land proposed for mining activities should be given with information as to whether mining conforms to the land use policy of the State; land diversion for mining should have approval from State land use board or the concerned authority.
- 7. It should be clearly stated whether the proponent Company has a well laid down Environment Policy approved by its Board of Directors? If so, it may be spelt out in the EIA Report with description of the prescribed operating process/procedures to bring into focus any infringement/deviation/violation of the environmental or forest norms/ conditions? The hierarchical system or administrative order of the Company to deal with the environmental issues and for ensuring compliance with the EC conditions may also be given. The system of reporting of non-compliances / violations of environmental norms to the Board of Directors of the Company and/or shareholders or stakeholders at large, may also be detailed in the EIA Report.
- 8. Issues relating to Mine Safety, including subsidence study in case of underground mining and slope study in case of open cast mining, blasting study etc. should be detailed. The proposed safeguard measures in each case should also be provided.
- 9. The study area will comprise of 10 km zone around the mine lease from lease periphery and the data contained in

the EIA such as waste generation etc. should be for the life of the mine / lease period.

- 10. Land use of the study area delineating forest area, agricultural land, grazing land, wildlife sanctuary, national park, migratory routes of fauna, water bodies, human settlements and other ecological features should be indicated. Land use plan of the mine lease area should be prepared to encompass preoperational, operational and post operational phases and submitted. Impact, if any, of change of land use should be given.
- 11. Details of the land for any Over Burden Dumps outside the mine lease, such as extent of land area, distance from mine lease, its land use, R&R issues, if any, should be given.
- 12. A Certificate from the Competent Authority in the State Forest Department should be provided, confirming the involvement of forest land, if any, in the project area. In the event of any contrary claim by the Project Proponent regarding the status of forests, the site may be inspected by the State Forest Department along with the Regional Office of the Ministry to ascertain the status of forests, based on which, the Certificate in this regard as mentioned above be issued. In all such cases, it would be desirable for representative of the State Forest Department to assist the Expert Appraisal Committees.
- 13. Status of forestry clearance for the broken up area and virgin forestland involved in the Project including deposition of net present value (NPV) and compensatory afforestation (CA) should be indicated. A copy of the forestry clearance should also be furnished.
- 14. Implementation status of recognition of forest rights under the Scheduled Tribes and other Traditional Forest Dwellers (Recognition of Forest Rights) Act, 2006 should be indicated.
- 15. The vegetation in the RF / PF areas in the study area, with necessary details, should be given.
- 16. A study shall be got done to ascertain the impact of the Mining Project on wildlife of the study area and details furnished. Impact of the project on the wildlife in the surrounding and any other protected area and accordingly, detailed mitigative measures required, should be worked out with cost implications and submitted.
- 17. Location of National Parks, Sanctuaries, Biosphere Reserves, Wildlife Corridors, Ramsar site Tiger/Elephant Reserves/(existing as well as proposed), if any, within 10 km of the mine lease should be clearly indicated, supported by a location map duly authenticated by Chief Wildlife Warden. Necessary clearance, as may be applicable to such projects due to proximity of the ecologically sensitive areas as mentioned above, should be obtained from the Standing Committee of National Board of Wildlife and copy furnished.
- 18. A detailed biological study of the study area [core zone and buffer zone (10 km radius of the periphery of the mine lease)] shall be carried out. Details of flora and fauna, endangered, endemic and RET Species duly authenticated, separately for core and buffer zone should be furnished based on such primary field survey, clearly indicating the Schedule of the fauna present. In case of any scheduled-I fauna found in the study area, the necessary plan along with budgetary provisions for their conservation should be prepared in consultation with State Forest and Wildlife Department and details furnished. Necessary allocation of funds for implementing the same should be made as part of the project cost.
- 19. Proximity to Areas declared as 'Critically Polluted' or the Project areas likely to come under the 'Aravali Range', (attracting court restrictions for mining operations), should also be indicated and where so required, clearance certifications from the prescribed Authorities, such as the SPCB or State Mining Department should be secured and furnished to the effect that the proposed mining activities could be considered.
- 20. Similarly, for coastal Projects, A CRZ map duly authenticated by one of the authorized agencies demarcating LTL. HTL, CRZ area, location of the mine lease w.r.t CRZ, coastal features such as mangroves, if any, should be furnished. (Note: The Mining Projects falling under CRZ would also need to obtain approval of the concerned Coastal Zone Management Authority).
- 21. R&R Plan/compensation details for the Project Affected People (PAP) should be furnished. While preparing the R&R Plan, the relevant State/National Rehabilitation & Resettlement Policy should be kept in view. In respect of SCs /STs and other weaker sections of the society in the study area, a need based sample survey, family-wise, should be undertaken to assess their requirements, and action programmes prepared and submitted accordingly, integrating the sectorial programmes of line departments of the State Government. It may be clearly brought out

whether the village(s) located in the mine lease area will be shifted or not. The issues relating to shifting of village(s) including their R&R and socio-economic aspects should be discussed in the Report.

- 22. One season (non-monsoon) [i.e. March-May (Summer Season); October-December (post monsoon season) ; December-February (winter season)]primary baseline data on ambient air quality as per CPCB Notification of 2009, water quality, noise level, soil and flora and fauna shall be collected and the AAQ and other data so compiled presented date-wise in the EIA and EMP Report. Site-specific meteorological data should also be collected. The location of the monitoring stations should be such as to represent whole of the study area and justified keeping in view the pre-dominant downwind direction and location of sensitive receptors. There should be at least one monitoring station within 500 m of the mine lease in the pre-dominant downwind direction. The mineralogical composition of PM10, particularly for free silica, should be given.
- 23. Air quality modeling should be carried out for prediction of impact of the project on the air quality of the area. It should also take into account the impact of movement of vehicles for transportation of mineral. The details of the model used and input parameters used for modeling should be provided. The air quality contours may be shown on a location map clearly indicating the location of the site, location of sensitive receptors, if any, and the habitation. The wind roses showing pre-dominant wind direction may also be indicated on the map.
- 24. The water requirement for the Project, its availability and source should be furnished. A detailed water balance should also be provided. Fresh water requirement for the Project should be indicated.
- 25. Necessary clearance from the Competent Authority for drawl of requisite quantity of water for the Project should be provided.
- 26. Description of water conservation measures proposed to be adopted in the Project should be given. Details of rainwater harvesting proposed in the Project, if any, should be provided.
- 27. Impact of the Project on the water quality, both surface and groundwater, should be assessed and necessary safeguard measures, if any required, should be provided.
- 28. Based on actual monitored data, it may clearly be shown whether working will intersect groundwater. Necessary data and documentation in this regard may be provided. In case the working will intersect groundwater table, a detailed Hydro Geological Study should be undertaken and Report furnished. The Report inter-alia, shall include details of the aquifers present and impact of mining activities on these aquifers. Necessary permission from Central Ground Water Authority for working below ground water and for pumping of ground water should also be obtained and copy furnished.
- 29. Details of any stream, seasonal or otherwise, passing through the lease area and modification / diversion proposed, if any, and the impact of the same on the hydrology should be brought out.
- 30. Information on site elevation, working depth, groundwater table etc. Should be provided both in AMSL and bgl. A schematic diagram may also be provided for the same.
- 31. A time bound Progressive Greenbelt Development Plan shall be prepared in a tabular form (indicating the linear and quantitative coverage, plant species and time frame) and submitted, keeping in mind, the same will have to be executed up front on commencement of the Project. Phase-wise plan of plantation and compensatory afforestation should be charted clearly indicating the area to be covered under plantation and the species to be planted. The details of plantation already done should be given. The plant species selected for green belt should have greater ecological value and should be of good utility value to the local population with emphasis on local and native species and the species which are tolerant to pollution.
- 32. Impact on local transport infrastructure due to the Project should be indicated. Projected increase in truck traffic as a result of the Project in the present road network (including those outside the Project area) should be worked out, indicating whether it is capable of handling the incremental load. Arrangement for improving the infrastructure, if contemplated (including action to be taken by other agencies such as State Government) should be covered. Project Proponent shall conduct Impact of Transportation study as per Indian Road Congress Guidelines.
- 33. Details of the onsite shelter and facilities to be provided to the mine workers should be included in the EIA

Report.

- 34. Conceptual post mining land use and Reclamation and Restoration of mined out areas (with plans and with adequate number of sections) should be given in the EIA report.
- 35. Occupational Health impacts of the Project should be anticipated and the proposed preventive measures spelt out in detail. Details of pre-placement medical examination and periodical medical examination schedules should be incorporated in the EMP. The project specific occupational health mitigation measures with required facilities proposed in the mining area may be detailed.
- 36. Public health implications of the Project and related activities for the population in the impact zone should be systematically evaluated and the proposed remedial measures should be detailed along with budgetary allocations.
- 37. Measures of socio-economic significance and influence to the local community proposed to be provided by the Project Proponent should be indicated. As far as possible, quantitative dimensions may be given with time frames for implementation.
- 38. Detailed environmental management plan (EMP) to mitigate the environmental impacts which, should inter-alia include the impacts of change of land use, loss of agricultural and grazing land, if any, occupational health impacts besides other impacts specific to the proposed Project.
- 39. Public Hearing points raised and commitment of the Project Proponent on the same along with time bound Action Plan with budgetary provisions to implement the same should be provided and also incorporated in the final EIA/EMP Report of the Project.
- 40. Details of litigation pending against the project, if any, with direction /order passed by any Court of Law against the Project should be given.
- 41. The cost of the Project (capital cost and recurring cost) as well as the cost towards implementation of EMP should be clearly spelt out.
- 42. A Disaster management Plan shall be prepared and included in the EIA/EMP Report.
- 43. Benefits of the Project if the Project is implemented should be spelt out. The benefits of the Project shall clearly indicate environmental, social, economic, employment potential, etc.
- 44. Besides the above, the below mentioned general points are also to be followed:
 - a. Executive Summary of the EIA/EMP Report
 - b. All documents to be properly referenced with index and continuous page numbering.
 - c. Where data are presented in the Report especially in Tables, the period in which the data were collected and the sources should be indicated.
 - d. Project Proponent shall enclose all the analysis/testing reports of water, air, soil, noise etc. using the MoEF&CC/NABL accredited laboratories. All the original analysis/testing reports should be available during appraisal of the Project.
 - e. Where the documents provided are in a language other than English, an English translation should be provided.
 - f. The Questionnaire for environmental appraisal of mining projects as devised earlier by the Ministry shall also be filled and submitted.
 - g. While preparing the EIA report, the instructions for the Proponents and instructions for the Consultants issued by MoEF&CC vide O.M. No. J-11013/41/2006-IA.II(I) dated 4th August, 2009, which are available on the website of this Ministry, should be followed.
 - h. Changes, if any made in the basic scope and project parameters (as submitted in Form-I and the PFR for securing the TOR) should be brought to the attention of MoEF&CC with reasons for such changes and permission should be sought, as the TOR may also have to be altered. Post Public Hearing changes in structure and content of the draft EIA/EMP (other than modifications arising out of the P.H. process) will

entail conducting the PH again with the revised documentation.

- i. As per the circular no. J-11011/618/2010-IA.II(I) dated 30.5.2012, certified report of the status of compliance of the conditions stipulated in the environment clearance for the existing operations of the project, should be obtained from the Regional Office of Ministry of Environment, Forest and Climate Change, as may be applicable.
- j. The EIA report should also include (i) surface plan of the area indicating contours of main topographic features, drainage and mining area, (ii) geological maps and sections and (iii) sections of the mine pit and external dumps, if any, clearly showing the land features of the adjoining area.

B. Additional Terms of Reference

- 1) Valid LOI from the competent authority.
- 2) Cluster certificate from the competent authority should be submitted.
- 3) Need-based EMP, prepared in accordance with the MoEF&CC Office Memorandum vide F. No. 22-65/2017.IA.III dated 30.09.2020.
- 4) Details of accredited consultant including valid NABET accreditation certificate should be submitted.
- 5) Study report on base flow level measured at 5 points with date and supporting photographs. It should be committed that mining will be done at least 1m above the base flow level. Accordingly, if required, the proposal may also be revised.

The project proponent is requested to submit the final EIA/EMP prepared as per the above-mentioned ToRs and incorporating all the issues raised during Public Hearing / Public Consultation to the SEAC for further consideration of the proposal for environmental clearance.

The proponent, – while applying for environmental clearance, shall upload in the PARIVESH portal, the EIA/EMP report along with the documents/ sought above.

The ToR is valid for a period of 3 (three) years from the date of issue.

(23) Proposed Ghanesharpur sand mine on Kangshabati river at JL no. 109, Plot No. 84(P), 85(P) & 86(P), Mouza - Ghanesharpur, P.S. - Sadar, Dist.- Paschim Medinipur, West Bengal by **Kartick Jana**.

Proposal No. :- SIA/WB/MIN/72819/2022, File No. : EN/T-II-1/007/2023, Type-TOR

INTRODUCTION

The proponent made online application vide proposal no. SIA/WB/MIN/72819/2022 dated 07 Jan 2023 seeking Terms of reference (TOR) under the provisions of the EIA Notification, 2006 for the above mentioned proposed project. The proposed project activity is listed at S. No. 1(a) Mining of minerals projects under Category B of EIA Notification, 2006.

The SEAC during its 64th meeting held on 01.02.2023 recommended issuance of standard Terms of Reference for EIA preparation for the project with the following additional conditions: -

- 1. Valid LOI to be obtained from the competent authority.
- 2. Necessary cluster certificate may be obtained from the competent authority and the same may be submitted/ uploaded along with the EIA.
- 3. As stipulated in the MoEF&CC Office Memorandum vide F. No. 22-65/2017.IA.III dated 30.09.2020 all the commitments made by the project proponent to address the concerns raised during the public consultation shall be

clearly spelt out and the same shall be made part of the Environment Management Plan.

- 4. Details of accreditation of the environmental consultant including a copy of the valid NABET accreditation certificate should be submitted/ uploaded.
- 5. A base line study may be conducted on the base flow level (to be measured at least at 5 points giving the dates of measurement). The study report should also contain supporting photographs. It should be committed that mining will be done at least 1m above the base flow level. Accordingly, if required, the proposal may be revised.

The proponent, – while applying for environmental clearance, shall upload in the PARIVESH portal, the EIA/EMP report along with the documents/ reports sought above.

PROJECT DETAILS

The project of Kartick Jana located in as follows :

S. No.	State	District
(1.)	West Bengal	Paschim Medinipur

The salient features of the project submitted by the project proponent is available at <u>Report</u> under online proposal no. **SIA/WB/MIN/72819/2022.**

DELIBERATION IN SEIAA

SEIAA considered the recommendation of SEAC and accepted the same.

RECOMMENDATIONS OF SEIAA

SEIAA approved the proposal for ToR.

CONCLUSION

Approved ToR.

Conditions

A. STANDARD TERMS OF REFERENCE

- 1. Year-wise production details since 1994 should be given, clearly stating the highest production achieved in any on year prior to 1994. It may also be categorically informed whether there had been any increase in production afte the EIA Notification 1994 came into force, w.r.t. the highest production achieved prior to 1994.
- 2. A copy of the document in support of the fact that the Proponent is the rightful lessee of the mine should be given.
- 3. All documents including approved mine plan, EIA and Public Hearing should be compatible with one another it terms of the mine lease area, production levels, waste generation and its management, mining technology etc. an should be in the name of the lessee.
- 4. All corner coordinates of the mine lease area, superimposed on a High Resolution Imagery/ toposheet, topographi sheet, geomorphology and geology of the area should be provided. Such an Imagery of the proposed area should clearly show the land use and other ecological features of the study area (core and buffer zone).

- 5. Information should be provided in Survey of India Toposheet in 1:50,000 scale indicating geological map of th area, geomorphology of land forms of the area, existing minerals and mining history of the area, important wate bodies, streams and rivers and soil characteristics.
- 6. Details about the land proposed for mining activities should be given with information as to whether mining conforms to the land use policy of the State; land diversion for mining should have approval from State land us board or the concerned authority.
- 7. It should be clearly stated whether the proponent Company has a well laid down Environment Policy approved by its Board of Directors? If so, it may be spelt out in the EIA Report with description of the prescribed operatin process/procedures to bring into focus any infringement/deviation/violation of the environmental or forest norms conditions? The hierarchical system or administrative order of the Company to deal with the environmental issue and for ensuring compliance with the EC conditions may also be given. The system of reporting of non compliances / violations of environmental norms to the Board of Directors of the Company and/or shareholders o stakeholders at large, may also be detailed in the EIA Report.
- 8. Issues relating to Mine Safety, including subsidence study in case of underground mining and slope study in cas of open cast mining, blasting study etc. should be detailed. The proposed safeguard measures in each case should also be provided.
- 9. The study area will comprise of 10 km zone around the mine lease from lease periphery and the data contained in the EIA such as waste generation etc. should be for the life of the mine / lease period.
- 10. Land use of the study area delineating forest area, agricultural land, grazing land, wildlife sanctuary, national park migratory routes of fauna, water bodies, human settlements and other ecological features should be indicated. Land use plan of the mine lease area should be prepared to encompass preoperational, operational and post operational phases and submitted. Impact, if any, of change of land use should be given.
- 11. Details of the land for any Over Burden Dumps outside the mine lease, such as extent of land area, distance fron mine lease, its land use, R&R issues, if any, should be given.
- 12. A Certificate from the Competent Authority in the State Forest Department should be provided, confirming the involvement of forest land, if any, in the project area. In the event of any contrary claim by the Project Proponen regarding the status of forests, the site may be inspected by the State Forest Department along with the Regiona Office of the Ministry to ascertain the status of forests, based on which, the Certificate in this regard as mentioned above be issued. In all such cases, it would be desirable for representative of the State Forest Department to assis the Expert Appraisal Committees.
- 13. Status of forestry clearance for the broken up area and virgin forestland involved in the Project including deposition of net present value (NPV) and compensatory afforestation (CA) should be indicated. A copy of the forestry clearance should also be furnished.
- 14. Implementation status of recognition of forest rights under the Scheduled Tribes and other Traditional Fores Dwellers (Recognition of Forest Rights) Act, 2006 should be indicated.
- 15. The vegetation in the RF / PF areas in the study area, with necessary details, should be given.
- 16. A study shall be got done to ascertain the impact of the Mining Project on wildlife of the study area and detail furnished. Impact of the project on the wildlife in the surrounding and any other protected area and accordingly detailed mitigative measures required, should be worked out with cost implications and submitted.
- 17. Location of National Parks, Sanctuaries, Biosphere Reserves, Wildlife Corridors, Ramsar site Tiger/Elephar Reserves/(existing as well as proposed), if any, within 10 km of the mine lease should be clearly indicated supported by a location map duly authenticated by Chief Wildlife Warden. Necessary clearance, as may b applicable to such projects due to proximity of the ecologically sensitive areas as mentioned above, should b obtained from the Standing Committee of National Board of Wildlife and copy furnished.
- 18. A detailed biological study of the study area [core zone and buffer zone (10 km radius of the periphery of the min lease)] shall be carried out. Details of flora and fauna, endangered, endemic and RET Species duly authenticated separately for core and buffer zone should be furnished based on such primary field survey, clearly indicating the separately for core and buffer zone should be furnished based on such primary field survey.

Schedule of the fauna present. In case of any scheduled-I fauna found in the study area, the necessary plan alon, with budgetary provisions for their conservation should be prepared in consultation with State Forest and Wildlif Department and details furnished. Necessary allocation of funds for implementing the same should be made as par of the project cost.

- 19. Proximity to Areas declared as 'Critically Polluted' or the Project areas likely to come under the 'Aravali Range (attracting court restrictions for mining operations), should also be indicated and where so required, clearanc certifications from the prescribed Authorities, such as the SPCB or State Mining Department should be secured an furnished to the effect that the proposed mining activities could be considered.
- 20. Similarly, for coastal Projects, A CRZ map duly authenticated by one of the authorized agencies demarcating LTL HTL, CRZ area, location of the mine lease w.r.t CRZ, coastal features such as mangroves, if any, should b furnished. (Note: The Mining Projects falling under CRZ would also need to obtain approval of the concerned Coastal Zone Management Authority).
- 21. R&R Plan/compensation details for the Project Affected People (PAP) should be furnished. While preparing th R&R Plan, the relevant State/National Rehabilitation & Resettlement Policy should be kept in view. In respect o SCs /STs and other weaker sections of the society in the study area, a need based sample survey, family-wise should be undertaken to assess their requirements, and action programmes prepared and submitted accordingly integrating the sectorial programmes of line departments of the State Government. It may be clearly brought ou whether the village(s) located in the mine lease area will be shifted or not. The issues relating to shifting o village(s) including their R&R and socio-economic aspects should be discussed in the Report.
- 22. One season (non-monsoon) [i.e. March-May (Summer Season); October-December (post monsoon season) December-February (winter season)]primary baseline data on ambient air quality as per CPCB Notification o 2009, water quality, noise level, soil and flora and fauna shall be collected and the AAQ and other data so compile presented date-wise in the EIA and EMP Report. Site-specific meteorological data should also be collected. Th location of the monitoring stations should be such as to represent whole of the study area and justified keeping i view the pre-dominant downwind direction and location of sensitive receptors. There should be at least on monitoring station within 500 m of the mine lease in the pre-dominant downwind direction. The mineralogica composition of PM10, particularly for free silica, should be given.
- 23. Air quality modeling should be carried out for prediction of impact of the project on the air quality of the area. I should also take into account the impact of movement of vehicles for transportation of mineral. The details of the model used and input parameters used for modeling should be provided. The air quality contours may be shown or a location map clearly indicating the location of the site, location of sensitive receptors, if any, and the habitation The wind roses showing pre-dominant wind direction may also be indicated on the map.
- 24. The water requirement for the Project, its availability and source should be furnished. A detailed water balanc should also be provided. Fresh water requirement for the Project should be indicated.
- 25. Necessary clearance from the Competent Authority for drawl of requisite quantity of water for the Project should be provided.
- 26. Description of water conservation measures proposed to be adopted in the Project should be given. Details o rainwater harvesting proposed in the Project, if any, should be provided.
- 27. Impact of the Project on the water quality, both surface and groundwater, should be assessed and necessar safeguard measures, if any required, should be provided.
- 28. Based on actual monitored data, it may clearly be shown whether working will intersect groundwater. Necessar data and documentation in this regard may be provided. In case the working will intersect groundwater table, detailed Hydro Geological Study should be undertaken and Report furnished. The Report inter-alia, shall includ details of the aquifers present and impact of mining activities on these aquifers. Necessary permission from Centra Ground Water Authority for working below ground water and for pumping of ground water should also b obtained and copy furnished.
- 29. Details of any stream, seasonal or otherwise, passing through the lease area and modification / diversion proposed

if any, and the impact of the same on the hydrology should be brought out.

- 30. Information on site elevation, working depth, groundwater table etc. Should be provided both in AMSL and bgl. *A* schematic diagram may also be provided for the same.
- 31. A time bound Progressive Greenbelt Development Plan shall be prepared in a tabular form (indicating the linea and quantitative coverage, plant species and time frame) and submitted, keeping in mind, the same will have to b executed up front on commencement of the Project. Phase-wise plan of plantation and compensatory afforestation should be charted clearly indicating the area to be covered under plantation and the species to be planted. Th details of plantation already done should be given. The plant species selected for green belt should have greate ecological value and should be of good utility value to the local population with emphasis on local and native species and the species which are tolerant to pollution.
- 32. Impact on local transport infrastructure due to the Project should be indicated. Projected increase in truck traffic a a result of the Project in the present road network (including those outside the Project area) should be worked out indicating whether it is capable of handling the incremental load. Arrangement for improving the infrastructure, i contemplated (including action to be taken by other agencies such as State Government) should be covered. Project Proponent shall conduct Impact of Transportation study as per Indian Road Congress Guidelines.
- 33. Details of the onsite shelter and facilities to be provided to the mine workers should be included in the EIA Report.
- 34. Conceptual post mining land use and Reclamation and Restoration of mined out areas (with plans and with adequate number of sections) should be given in the EIA report.
- 35. Occupational Health impacts of the Project should be anticipated and the proposed preventive measures spelt out in detail. Details of pre-placement medical examination and periodical medical examination schedules should be incorporated in the EMP. The project specific occupational health mitigation measures with required facilitie proposed in the mining area may be detailed.
- 36. Public health implications of the Project and related activities for the population in the impact zone should be systematically evaluated and the proposed remedial measures should be detailed along with budgetary allocations.
- 37. Measures of socio-economic significance and influence to the local community proposed to be provided by th Project Proponent should be indicated. As far as possible, quantitative dimensions may be given with time frame for implementation.
- 38. Detailed environmental management plan (EMP) to mitigate the environmental impacts which, should inter-ali include the impacts of change of land use, loss of agricultural and grazing land, if any, occupational health impact besides other impacts specific to the proposed Project.
- 39. Public Hearing points raised and commitment of the Project Proponent on the same along with time bound Action Plan with budgetary provisions to implement the same should be provided and also incorporated in the fina EIA/EMP Report of the Project.
- 40. Details of litigation pending against the project, if any, with direction /order passed by any Court of Law agains the Project should be given.
- 41. The cost of the Project (capital cost and recurring cost) as well as the cost towards implementation of EMP should be clearly spelt out.
- 42. A Disaster management Plan shall be prepared and included in the EIA/EMP Report.
- 43. Benefits of the Project if the Project is implemented should be spelt out. The benefits of the Project shall clearly indicate environmental, social, economic, employment potential, etc.
- 44. Besides the above, the below mentioned general points are also to be followed:
 - a. Executive Summary of the EIA/EMP Report (enclosed as Annexure A).
 - b. All documents to be properly referenced with index and continuous page numbering.
 - c. Where data are presented in the Report especially in Tables, the period in which the data were collected and the sources should be indicated.

- d. Project Proponent shall enclose all the analysis/testing reports of water, air, soil, noise etc. using the MoEF&CC/NABL accredited laboratories. All the original analysis/testing reports should be available during appraisal of the Project.
- e. Where the documents provided are in a language other than English, an English translation should b provided.
- f. The Questionnaire for environmental appraisal of mining projects as devised earlier by the Ministry shall also be filled and submitted.
- g. While preparing the EIA report, the instructions for the Proponents and instructions for the Consultants issue by MoEF&CC vide O.M. No. J-11013/41/2006-IA.II(I) dated 4th August, 2009, which are available on th website of this Ministry, should be followed.
- h. Changes, if any made in the basic scope and project parameters (as submitted in Form-I and the PFR fo securing the TOR) should be brought to the attention of MoEF&CC with reasons for such changes an permission should be sought, as the TOR may also have to be altered. Post Public Hearing changes in structur and content of the draft EIA/EMP (other than modifications arising out of the P.H. process) will entai conducting the PH again with the revised documentation.
- i. As per the circular no. J-11011/618/2010-IA.II(I) dated 30.5.2012, certified report of the status of complianc of the conditions stipulated in the environment clearance for the existing operations of the project, should b obtained from the Regional Office of Ministry of Environment, Forest and Climate Change, as may b applicable.
- j. The EIA report should also include (i) surface plan of the area indicating contours of main topographi features, drainage and mining area, (ii) geological maps and sections and (iii) sections of the mine pit an external dumps, if any, clearly showing the land features of the adjoining area.

B. Additional Terms of Reference

- 1. Valid LOI to be obtained from the competent authority.
- 2. Necessary cluster certificate may be obtained from the competent authority and the same may be submitted/ uploa along with the EIA.
- 3. As stipulated in the MoEF&CC Office Memorandum vide F. No. 22-65/2017.IA.III dated 30.09.2020 all commitments made by the project proponent to address the concerns raised during the public consultation shal clearly spelt out and the same shall be made part of the Environment Management Plan.
- 4. Details of accreditation of the environmental consultant including a copy of the valid NABET accreditation certifi should be submitted/ uploaded.
- 5. A base line study may be conducted on the base flow level (to be measured at least at 5 points giving the date measurement). The study report should also contain supporting photographs. It should be committed that mining be done at least 1m above the base flow level. Accordingly, if required, the proposal may be revised.

The project proponent is requested to submit the final EIA/EMP prepared as per the above-mentioned ToRs an incorporating all the issues raised during Public Hearing / Public Consultation to the SEAC for further consideration of the proposal for environmental clearance.

The proponent, – while applying for environmental clearance, shall upload in the PARIVESH portal, the EIA/EMP report along with the documents/ sought above.

The ToR is valid for a period of 3 (three) years from the date of issue.

Annexure - A

Executive Summary

The Executive summary of the EIA/EMP report in about 8-10 pages should be prepared incorporating the information on following points:

- 1) Project name and location (Village, District, State, Industrial Estate (if applicable).
- 2) Products and capacities. If expansion proposal, then existing products with capacities and reference to earlier EC.
- 3) Requirement of land, raw material, water, power, fuel, with source of supply (Quantitative).
- 4) Process description in brief, specifically indicating the gaseous emission, liquid effluent and solid and hazardous wastes.
- 5) Measures for mitigating the impact on the environment and mode of discharge or disposal.
- 6) Capital cost of the project, estimated time of completion.
- 7) Site selected for the project Nature of land Agricultural (single/double crop), barren, Govt./private land, status of is acquisition, nearby (in 2-3 km.) water body, population, with in 10km. other industries, forest, eco-sensitive zones, accessibility, (note in case of industrial estate this information may not be necessary).
- 8) Baseline environmental data air quality, surface and ground water quality, soil characteristic, flora and fauna, socio-economic condition of the nearby population.
- 9) Identification of hazards in handling, processing and storage of hazardous material and safety system provided to mitigate the risk.
- 10) Likely impact of the project on air, water, land, flora-fauna and nearby population.
- 11) Emergency preparedness plan in case of natural or in plant emergencies.
- 12) Issues raised during public hearing (if applicable) and response given.
- 13) Environment Management Plan (EMP) as per Office Memorandum issued by the MoEF & CC vide F. No. 22-65/2017-IA.III dated 30.09.2020 with proposed expenditure.
- 14) Occupational Health Measures.
- 15) Post project monitoring plan.

(24) Proposed Nischintapur Sand Mine on Kangshabati River in the area of 2.80 Ha (6.92 Acres) at Mouza - Nischintapur, J.L. No.: 48, Plot Nos. 1(P), 2(P), P.S. – Medinipur, Dist. – Paschim Medinipur, West Bengal by **Deep Dutta.**

Proposal No. :- SIA/WB/MIN/73865/2022, File No. : EN/T-II-1/008/2023, Type-TOR

INTRODUCTION

The proponent made online application vide proposal no. **SIA/WB/MIN/73865/2022** dated **07 Jan 2023** seeking Terms of reference (TOR) under the provisions of the EIA Notification, 2006 for the above mentioned proposed project. The proposed project activity is listed at S. No. **1(a) Mining of minerals** projects under Category **B** of EIA Notification, 2006.

The SEAC during its 64th meeting held on 01.02.2023 recommended issuance of standard Terms of Reference for EIA preparation for the project with the following additional conditions :-

- 1. Cluster certificate from the competent authority should be submitted.
- 2. Need-based EMP, prepared in accordance with the MoEF&CC Office Memorandum vide F. No. 22-65/2017.IA.III dated 30.09.2020.
- 3. Details of accreditation of the environmental consultant including a copy of the valid NABET accreditation certificate may be submitted/ uploaded.
- 4. A base line study may be conducted on the base flow level (to be measured at least at 5 points giving the dates of measurement). The study report should also contain supporting photographs. It should be committed that mining will be done at least 1m above the base flow level. Accordingly, if required, the proposal may be revised.

The proponent, – while applying for environmental clearance, shall upload in the PARIVESH portal, the EIA/EMP report along with the documents/ sought above.

PROJECT DETAILS

The project of **Deep Dutta** located in as follows :

S. No.	State	District
(1.)	West Bengal	Paschim Medinipur

The salient features of the project submitted by the project proponent is available at <u>Report</u> under online proposal no. **SIA/WB/MIN/73865/2022.**

DELIBERATION IN SEIAA

SEIAA considered the recommendation of SEAC and accepted the same.

RECOMMENDATIONS OF SEIAA

SEIAA approved the proposal for ToR.

CONCLUSION

Approved ToR.

Conditions

A. STANDARD TERMS OF REFERENCE

- 1. Year-wise production details since 1994 should be given, clearly stating the highest production achieved in any on year prior to 1994. It may also be categorically informed whether there had been any increase in production afte the EIA Notification 1994 came into force, w.r.t. the highest production achieved prior to 1994.
- 2. A copy of the document in support of the fact that the Proponent is the rightful lessee of the mine should be given.
- 3. All documents including approved mine plan, EIA and Public Hearing should be compatible with one another it terms of the mine lease area, production levels, waste generation and its management, mining technology etc. an should be in the name of the lessee.
- 4. All corner coordinates of the mine lease area, superimposed on a High Resolution Imagery/ toposheet, topographi

sheet, geomorphology and geology of the area should be provided. Such an Imagery of the proposed area should clearly show the land use and other ecological features of the study area (core and buffer zone).

- 5. Information should be provided in Survey of India Toposheet in 1:50,000 scale indicating geological map of th area, geomorphology of land forms of the area, existing minerals and mining history of the area, important wate bodies, streams and rivers and soil characteristics.
- 6. Details about the land proposed for mining activities should be given with information as to whether mining conforms to the land use policy of the State; land diversion for mining should have approval from State land us board or the concerned authority.
- 7. It should be clearly stated whether the proponent Company has a well laid down Environment Policy approved b its Board of Directors? If so, it may be spelt out in the EIA Report with description of the prescribed operating process/procedures to bring into focus any infringement/deviation/violation of the environmental or forest norms conditions? The hierarchical system or administrative order of the Company to deal with the environmental issue and for ensuring compliance with the EC conditions may also be given. The system of reporting of non compliances / violations of environmental norms to the Board of Directors of the Company and/or shareholders o stakeholders at large, may also be detailed in the EIA Report.
- 8. Issues relating to Mine Safety, including subsidence study in case of underground mining and slope study in cas of open cast mining, blasting study etc. should be detailed. The proposed safeguard measures in each case should also be provided.
- 9. The study area will comprise of 10 km zone around the mine lease from lease periphery and the data contained in the EIA such as waste generation etc. should be for the life of the mine / lease period.
- 10. Land use of the study area delineating forest area, agricultural land, grazing land, wildlife sanctuary, national park migratory routes of fauna, water bodies, human settlements and other ecological features should be indicated. Lan use plan of the mine lease area should be prepared to encompass preoperational, operational and post operationa phases and submitted. Impact, if any, of change of land use should be given.
- 11. Details of the land for any Over Burden Dumps outside the mine lease, such as extent of land area, distance fron mine lease, its land use, R&R issues, if any, should be given.
- 12. A Certificate from the Competent Authority in the State Forest Department should be provided, confirming th involvement of forest land, if any, in the project area. In the event of any contrary claim by the Project Proponen regarding the status of forests, the site may be inspected by the State Forest Department along with the Regiona Office of the Ministry to ascertain the status of forests, based on which, the Certificate in this regard as mentioned above be issued. In all such cases, it would be desirable for representative of the State Forest Department to assis the Expert Appraisal Committees.
- 13. Status of forestry clearance for the broken up area and virgin forestland involved in the Project including deposition of net present value (NPV) and compensatory afforestation (CA) should be indicated. A copy of the forestry clearance should also be furnished.
- 14. Implementation status of recognition of forest rights under the Scheduled Tribes and other Traditional Fores Dwellers (Recognition of Forest Rights) Act, 2006 should be indicated.
- 15. The vegetation in the RF / PF areas in the study area, with necessary details, should be given.
- 16. A study shall be got done to ascertain the impact of the Mining Project on wildlife of the study area and detail furnished. Impact of the project on the wildlife in the surrounding and any other protected area and accordingly detailed mitigative measures required, should be worked out with cost implications and submitted.
- 17. Location of National Parks, Sanctuaries, Biosphere Reserves, Wildlife Corridors, Ramsar site Tiger/Elephan Reserves/(existing as well as proposed), if any, within 10 km of the mine lease should be clearly indicated supported by a location map duly authenticated by Chief Wildlife Warden. Necessary clearance, as may b applicable to such projects due to proximity of the ecologically sensitive areas as mentioned above, should b obtained from the Standing Committee of National Board of Wildlife and copy furnished.

- 18. A detailed biological study of the study area [core zone and buffer zone (10 km radius of the periphery of the min lease)] shall be carried out. Details of flora and fauna, endangered, endemic and RET Species duly authenticated separately for core and buffer zone should be furnished based on such primary field survey, clearly indicating the Schedule of the fauna present. In case of any scheduled-I fauna found in the study area, the necessary plan alon with budgetary provisions for their conservation should be prepared in consultation with State Forest and Wildliff Department and details furnished. Necessary allocation of funds for implementing the same should be made as par of the project cost.
- 19. Proximity to Areas declared as 'Critically Polluted' or the Project areas likely to come under the 'Aravali Range (attracting court restrictions for mining operations), should also be indicated and where so required, clearanc certifications from the prescribed Authorities, such as the SPCB or State Mining Department should be secured and furnished to the effect that the proposed mining activities could be considered.
- 20. Similarly, for coastal Projects, A CRZ map duly authenticated by one of the authorized agencies demarcating LTI HTL, CRZ area, location of the mine lease w.r.t CRZ, coastal features such as mangroves, if any, should b furnished. (Note: The Mining Projects falling under CRZ would also need to obtain approval of the concerne Coastal Zone Management Authority).
- 21. R&R Plan/compensation details for the Project Affected People (PAP) should be furnished. While preparing th R&R Plan, the relevant State/National Rehabilitation & Resettlement Policy should be kept in view. In respect o SCs /STs and other weaker sections of the society in the study area, a need based sample survey, family-wise should be undertaken to assess their requirements, and action programmes prepared and submitted accordingly integrating the sectorial programmes of line departments of the State Government. It may be clearly brought ou whether the village(s) located in the mine lease area will be shifted or not. The issues relating to shifting o village(s) including their R&R and socio-economic aspects should be discussed in the Report.
- 22. One season (non-monsoon) [i.e. March-May (Summer Season); October-December (post monsoon season) December-February (winter season)]primary baseline data on ambient air quality as per CPCB Notification o 2009, water quality, noise level, soil and flora and fauna shall be collected and the AAQ and other data so compile presented date-wise in the EIA and EMP Report. Site-specific meteorological data should also be collected. Th location of the monitoring stations should be such as to represent whole of the study area and justified keeping in view the pre-dominant downwind direction and location of sensitive receptors. There should be at least on monitoring station within 500 m of the mine lease in the pre-dominant downwind direction. The mineralogica composition of PM10, particularly for free silica, should be given.
- 23. Air quality modeling should be carried out for prediction of impact of the project on the air quality of the area. I should also take into account the impact of movement of vehicles for transportation of mineral. The details of th model used and input parameters used for modeling should be provided. The air quality contours may be shown of a location map clearly indicating the location of the site, location of sensitive receptors, if any, and the habitation The wind roses showing pre-dominant wind direction may also be indicated on the map.
- 24. The water requirement for the Project, its availability and source should be furnished. A detailed water balanc should also be provided. Fresh water requirement for the Project should be indicated.
- 25. Necessary clearance from the Competent Authority for drawl of requisite quantity of water for the Project should be provided.
- 26. Description of water conservation measures proposed to be adopted in the Project should be given. Details o rainwater harvesting proposed in the Project, if any, should be provided.
- 27. Impact of the Project on the water quality, both surface and groundwater, should be assessed and necessar safeguard measures, if any required, should be provided.
- 28. Based on actual monitored data, it may clearly be shown whether working will intersect groundwater. Necessar data and documentation in this regard may be provided. In case the working will intersect groundwater table, detailed Hydro Geological Study should be undertaken and Report furnished. The Report inter-alia, shall includ details of the aquifers present and impact of mining activities on these aquifers. Necessary permission from Centra Ground Water Authority for working below ground water and for pumping of ground water should also b

obtained and copy furnished.

- 29. Details of any stream, seasonal or otherwise, passing through the lease area and modification / diversion proposed if any, and the impact of the same on the hydrology should be brought out.
- 30. Information on site elevation, working depth, groundwater table etc. Should be provided both in AMSL and bgl. *A* schematic diagram may also be provided for the same.
- 31. A time bound Progressive Greenbelt Development Plan shall be prepared in a tabular form (indicating the linea and quantitative coverage, plant species and time frame) and submitted, keeping in mind, the same will have to b executed up front on commencement of the Project. Phase-wise plan of plantation and compensatory afforestation should be charted clearly indicating the area to be covered under plantation and the species to be planted. The details of plantation already done should be given. The plant species selected for green belt should have greate ecological value and should be of good utility value to the local population with emphasis on local and native species and the species which are tolerant to pollution.
- 32. Impact on local transport infrastructure due to the Project should be indicated. Projected increase in truck traffic a a result of the Project in the present road network (including those outside the Project area) should be worked out indicating whether it is capable of handling the incremental load. Arrangement for improving the infrastructure, i contemplated (including action to be taken by other agencies such as State Government) should be covered. Project Proponent shall conduct Impact of Transportation study as per Indian Road Congress Guidelines.
- 33. Details of the onsite shelter and facilities to be provided to the mine workers should be included in the EIA Report.
- 34. Conceptual post mining land use and Reclamation and Restoration of mined out areas (with plans and with adequate number of sections) should be given in the EIA report.
- 35. Occupational Health impacts of the Project should be anticipated and the proposed preventive measures spelt out i detail. Details of pre-placement medical examination and periodical medical examination schedules should b incorporated in the EMP. The project specific occupational health mitigation measures with required facilitie proposed in the mining area may be detailed.
- 36. Public health implications of the Project and related activities for the population in the impact zone should b systematically evaluated and the proposed remedial measures should be detailed along with budgetary allocations.
- 37. Measures of socio-economic significance and influence to the local community proposed to be provided by th Project Proponent should be indicated. As far as possible, quantitative dimensions may be given with time frame for implementation.
- 38. Detailed environmental management plan (EMP) to mitigate the environmental impacts which, should inter-ali include the impacts of change of land use, loss of agricultural and grazing land, if any, occupational health impact besides other impacts specific to the proposed Project.
- 39. Public Hearing points raised and commitment of the Project Proponent on the same along with time bound Action Plan with budgetary provisions to implement the same should be provided and also incorporated in the fina EIA/EMP Report of the Project.
- 40. Details of litigation pending against the project, if any, with direction /order passed by any Court of Law agains the Project should be given.
- 41. The cost of the Project (capital cost and recurring cost) as well as the cost towards implementation of EMP should be clearly spelt out.
- 42. A Disaster management Plan shall be prepared and included in the EIA/EMP Report.
- 43. Benefits of the Project if the Project is implemented should be spelt out. The benefits of the Project shall clearly indicate environmental, social, economic, employment potential, etc.
- 44. Besides the above, the below mentioned general points are also to be followed:
 - a. Executive Summary of the EIA/EMP Report (enclosed as **Annexure B**).
 - b. All documents to be properly referenced with index and continuous page numbering.

- c. Where data are presented in the Report especially in Tables, the period in which the data were collected and the sources should be indicated.
- d. Project Proponent shall enclose all the analysis/testing reports of water, air, soil, noise etc. using the MoEF&CC/NABL accredited laboratories. All the original analysis/testing reports should be available during appraisal of the Project.
- e. Where the documents provided are in a language other than English, an English translation should b provided.
- f. The Questionnaire for environmental appraisal of mining projects as devised earlier by the Ministry shall also be filled and submitted.
- g. While preparing the EIA report, the instructions for the Proponents and instructions for the Consultants issue by MoEF&CC vide O.M. No. J-11013/41/2006-IA.II(I) dated 4th August, 2009, which are available on th website of this Ministry, should be followed.
- h. Changes, if any made in the basic scope and project parameters (as submitted in Form-I and the PFR fo securing the TOR) should be brought to the attention of MoEF&CC with reasons for such changes an permission should be sought, as the TOR may also have to be altered. Post Public Hearing changes in structur and content of the draft EIA/EMP (other than modifications arising out of the P.H. process) will entai conducting the PH again with the revised documentation.
- i. As per the circular no. J-11011/618/2010-IA.II(I) dated 30.5.2012, certified report of the status of complianc of the conditions stipulated in the environment clearance for the existing operations of the project, should b obtained from the Regional Office of Ministry of Environment, Forest and Climate Change, as may b applicable.
- j. The EIA report should also include (i) surface plan of the area indicating contours of main topographi features, drainage and mining area, (ii) geological maps and sections and (iii) sections of the mine pit an external dumps, if any, clearly showing the land features of the adjoining area.

B. Additional Terms of Reference

- i. Cluster certificate from the competent authority should be submitted.
- ii. Need-based EMP, prepared in accordance with the MoEF&CC Office Memorandum vide F. No. 22-65/2017.IA. dated 30.09.2020.
- iii. Details of accreditation of the environmental consultant including a copy of the valid NABET accreditati certificate may be submitted/ uploaded.
- iv. A base line study may be conducted on the base flow level (to be measured at least at 5 points giving the dates measurement). The study report should also contain supporting photographs. It should be committed that mining w be done at least 1m above the base flow level. Accordingly, if required, the proposal may be revised.

The project proponent is requested to submit the final EIA/EMP prepared as per the above-mentioned ToRs an incorporating all the issues raised during Public Hearing / Public Consultation to the SEAC for further consideration of the proposal for environmental clearance.

The proponent, – while applying for environmental clearance, shall upload in the PARIVESH portal, the EIA/EMP report along with the documents/ sought above.

The ToR is valid for a period of 3 (three) years from the date of issue.

Annexure - B

Executive Summary

The Executive summary of the EIA/EMP report in about 8-10 pages should be prepared incorporating the information on following points:

- 1) Project name and location (Village, District, State, Industrial Estate (if applicable).
- 2) Products and capacities. If expansion proposal, then existing products with capacities and reference to earlier EC.
- 3) Requirement of land, raw material, water, power, fuel, with source of supply (Quantitative).
- 4) Process description in brief, specifically indicating the gaseous emission, liquid effluent and solid and hazardous wastes.
- 5) Measures for mitigating the impact on the environment and mode of discharge or disposal.
- 6) Capital cost of the project, estimated time of completion.
- 7) Site selected for the project Nature of land Agricultural (single/double crop), barren, Govt./private land, status of is acquisition, nearby (in 2-3 km.) water body, population, with in 10km. other industries, forest, eco-sensitive zones, accessibility, (note in case of industrial estate this information may not be necessary).
- 8) Baseline environmental data air quality, surface and ground water quality, soil characteristic, flora and fauna, socio-economic condition of the nearby population.
- 9) Identification of hazards in handling, processing and storage of hazardous material and safety system provided to mitigate the risk.
- 10) Likely impact of the project on air, water, land, flora-fauna and nearby population.
- 11) Emergency preparedness plan in case of natural or in plant emergencies.
- 12) Issues raised during public hearing (if applicable) and response given.
- 13) Environment Management Plan (EMP) as per Office Memorandum issued by the MoEF & CC vide F. No. 22-65/2017-IA.III dated 30.09.2020 with proposed expenditure.
- 14) Occupational Health Measures.
- 15) Post project monitoring plan.

MISCELLANEOUS

1. Discussion on draft DSRs of Hooghly, Howrah and Nadia.

DSRs of Hooghly, Howrah and Nadia are approved.